




Appendix L.1

Tribal Cultural Resources Report



Tribal Cultural Resources
Assessment for the Los Angeles
County Metropolitan Transportation
Authority's Transportation
Communication Network Project,
Los Angeles County, California

AUGUST 2022

PREPARED FOR **AllVision, LLC**

PREPARED BY

SWCA Environmental Consultants

TRIBAL CULTURAL RESOURCES ASSESSMENT FOR THE LOS ANGELES COUNTY METROPOLITAN TRANSPORTATION AUTHORITY'S TRANSPORTATION COMMUNICATION NETWORK PROJECT, LOS ANGELES COUNTY, CALIFORNIA

Prepared for

Allvision, LLC

714 West Olympic Boulevard, Suite 709-711 Los Angeles, California 90015-4133 Attn: Kevin R. Donovan

Prepared by

Chris Millington, M.A., RPA, and David K. Sayre, B.A.

Principal Investigator

Chris Millington, M.A., RPA

SWCA Environmental Consultants

320 North Halstead Street, Suite 120 Pasadena, California 91107 (626) 240-0587 www.swca.com

SWCA Project No. 74995

SWCA Cultural Resources Report No. 22-512

August 31, 2022

EXECUTIVE SUMMARY

Purpose and Scope: Allvision, LLC, retained SWCA Environmental Consultants (SWCA) to assess tribal cultural resources for the Transportation Communication Network (TCN) Program (Project or TCN Program) proposed by the Los Angeles County Metropolitan Transportation Authority (Metro). The Project design calls for the installation of 56 TCN Structures (digital display signs) along freeways and major streets, all on Metro-owned property throughout the City of Los Angeles (City), including portions of the San Fernando Valley, downtown Los Angeles, and western portions of the Los Angeles Basin. The Project also proposes to remove approximately 200 static displays on Metro-owned property. The Project Area is defined as the discontiguous locations for the 56 new TCN Structures, which constitutes the footprint within which most ground disturbances would occur.

This study was conducted to support the analysis of potential impacts to tribal cultural resources located in the Project Area pursuant to the California Environmental Quality Act (CEQA). Metro is the lead CEQA agency. The following report documents the methods and results of a confidential records search of the California Historical Resources Information System (CHRIS) and Sacred Lands File (SLF), and archival research conducted by SWCA to determine whether known tribal cultural resources are located within the Project Area, and assess the likelihood (i.e., sensitivity) for as-yet unidentified tribal cultural resources within the Project Area. The resulting assessment is intended as a means of characterizing the existing conditions within the Project Area. The study was prepared concurrent with government-to-government consultation being conducted with affiliated California Native American tribes pursuant to Public Resources Code Section 21080.3.1, as amended by Assembly Bill 52 (AB 52). Information submitted by tribal parties has not yet been considered as part of this analysis.

Dates of Investigation: A CHRIS records search was conducted for the Project Area plus a 0.25-mile radius, and the results were received on August 18, 2022. A search of the SLF by the Native American Heritage Commission (NAHC) was completed and summarized in a letter dated June 21, 2022. SWCA conducted supplemental background research in July and August 2022.

Results: The SLF search was positive and indicated that the following tribal organizations should be contacted to discuss the results: Gabrieleno Band of Mission Indians – Kizh Nation, the Gabrieleno/Tongva San Gabriel Band of Mission Indians, and the Gabrielino Tongva Indians of California Tribal Council. A separate list of 20 tribal contacts was returned and constitutes the parties with whom tribal consultation must be initiated pursuant to AB 52.

The CHRIS records search identified one known tribal cultural resource mapped directly within the Project Area: LAN-1575/H, located in downtown Los Angeles and directly within the Project Area for TCN Structure FF-01. A second historic-period archaeological site, LAN-4660H, was identified directly within the Project Area for TCN Structure NFF-13; however, the site lacks any Native American components and the TCN Structure avoids the archaeological components within the mapped site boundary. The CHRIS search and supplemental background research identified several additional previously recorded archaeological sites and former Native American settlements in close proximity to 12 TCN Structures: FF-02, FF-03, FF-05, FF-22, FF-24, FF-29, FF-30, NFF-03, NFF-04, NFF-05, NFF-08, and NFF-13. The Project Area in these locations are assessed as high to moderate sensitivity for tribal cultural resources.

Outside the 12 TCN Structures discussed above and across the Project Area, the tribal cultural resources sensitivity is considered to range from low to moderate. It has been demonstrated in multiple locations throughout the San Fernando Valley and Los Angeles Basin that deeply buried archaeological deposits can exist within late Pleistocene and early Holocene-aged alluvium, including below, outside, and intermixed with sediments altered by intensive urban development. Where there is evidence of intensive

developments or a high-energy erosional/depositional setting below the surface, the sensitivity for tribal cultural resources is considered low, otherwise the sensitivity is considered moderate.

Study Constraints and Tribal Cultural Resources Disclaimer: In creating the category of tribal cultural resources, the legislative intent of AB 52 is expressly stated as seeking to consider "the tribal cultural values in addition to the scientific and archaeological values when determining impacts and mitigation" and "recognize that California Native American tribes may have expertise with regard to their tribal history and practices, which concern the tribal cultural resources with which they are traditionally and culturally affiliated." Analysis of tribal cultural resources in the absence of information provided by local tribes, therefore, is considered to be constrained insofar as the evidence considered may be confined to published, academic, and archaeological sources, and the conclusions can only be considered as representing scientific and archaeological values. The analysis and conclusions stated herein are based on the expertise and professional judgement of SWCA's qualified archaeologists and are intended to present information that can be used in assessing the potential for tribal cultural resources under CEQA. The findings in this study should not be considered a replacement for tribal expertise or assumed to represent tribal cultural values. Furthermore, this assessment is explicitly focused on material remains or objects associated with Native Americans and considers the scientific values strictly from an archaeological perspective, whereas the evaluation of a tribal cultural resource must also consider the cultural values to a California Native American tribe, for whom variables not assessed here may have relevance.

Disposition of Data: This report will be on file with Metro; the South Central Coastal Information Center (SCCIC), located at California State University, Fullerton; Eyestone Environmental (the lead agency's CEQA consultant); and SWCA's office in Pasadena, California.

CONTENTS

Introduction	1
Study Constraints and Disclaimer	1
Project Description	2
Area of Potential Impact	
Regulatory Framework	5
State Regulations	
California Environmental Quality Act	
Assembly Bill 52	
California Register of Historical Resources	
Treatment of Human Remains	
Local Regulations	
Los Angeles County General Plan	
City of Los Angeles General Plan	
Los Angeles Historic-Cultural Monuments	
Existing Conditions	q
Environmental Setting	
Historical Ecology of the Ballona Region	
Cultural Setting	
Prehistoric Overview	
Ethnographic Overview	
Gabrielino	
Tataviam	
Native American Settlements in the Spanish and Mexican Periods	
Ranchos and Rancherias	16
Los Angeles Basin and San Fernando Valley Settlements	
San Fernando Valley	
Downtown Los Angeles	
Ballona Region	
Records Search	
California Historical Resources Information System	
Native American Sites in San Fernando Valley: San Fernando (North)	
Historic Period Resources in San Fernando Valley: Universal City (North)	
Native American Sites in Downtown Los Angeles	
Historic Period Resources in in Downtown Los Angeles	
Sacred Lands File	
Methods	
Sensitivity Assessment	28
Results	30
Sensitivity Assessment	
San Fernando Valley: San Fernando and Universal City (North)	
Downtown Los Angeles	
Ballona Region (South)	
General Project Area	32
Management Recommendations	33

References Cited	36
Attachments	
Attachment A. Location Maps Attachment B. Report Figures (CONFIDENTIAL) Attachment C. Native American Heritage Commission Tribal Consultation Response Letter Attachment D. California Historical Resources Information System Search Results (PARTIALLY CONFIDENTIAL)	
Figures	
Figure B-1. Project vicinity map showing geographic regions for the project components—north,	
downtown, and south.	
Figure B-2. Historical vegetation communities.	
Figure B-3. Traditional tribal territories	
Figure B-5. Spanish and Mexican period ranchos within the three project regions.	
Figure B-6. Tribal cultural resources results map, San Fernando Valley—Structure FF-24 and NFF- 22.	
Figure B-7. Tribal cultural resources results map, downtown Los Angeles—Structure FF-01, FF-02, FF-03, NFF-13, and NFF-16.	
Figure B-8. Tribal cultural resources results map, Ballona region—Structures FF-29 and FF-30	
Figure B-9. Tribal cultural resources results map, Universal City—Structures NFF-4 and NFF-5	
Tables	
Table 1. TCN Structure Locations	2
Table 2. Prehistoric Cultural Chronology	11
Table 3. Previously Recorded Resources with Native American Components Identified within a 0.25-Mile Radius of Project Structures	22
Table 4. Notable Prehistoric Archaeological Sites Location Outside a 0.25-Mile Radius of Project Structures and Historic Period Archaeological Sites Resources Included in the CHRIS Search	
Table 5. Tribal Cultural Resources Sensitivity	

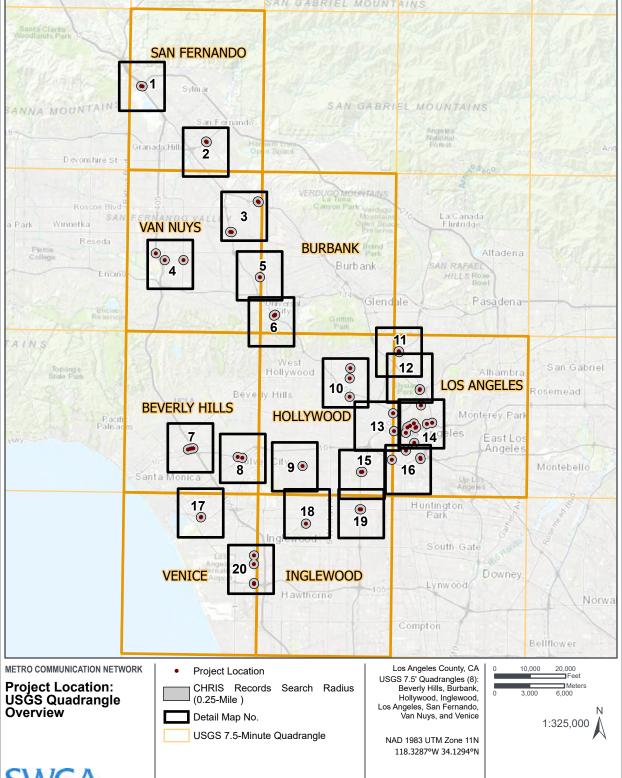
Tribal Cultural Resources Assessment Report for the Los Angeles County Metropolitan Transportation Authority's Transportation Communication Network Project, Los Angeles, County, California

CONFIDENTIAL—NOT FOR PUBLIC DISTRIBUTION CONTENT HAS BEEN REMOVED FROM PUBLICLY CIRCULATED DRAFTS

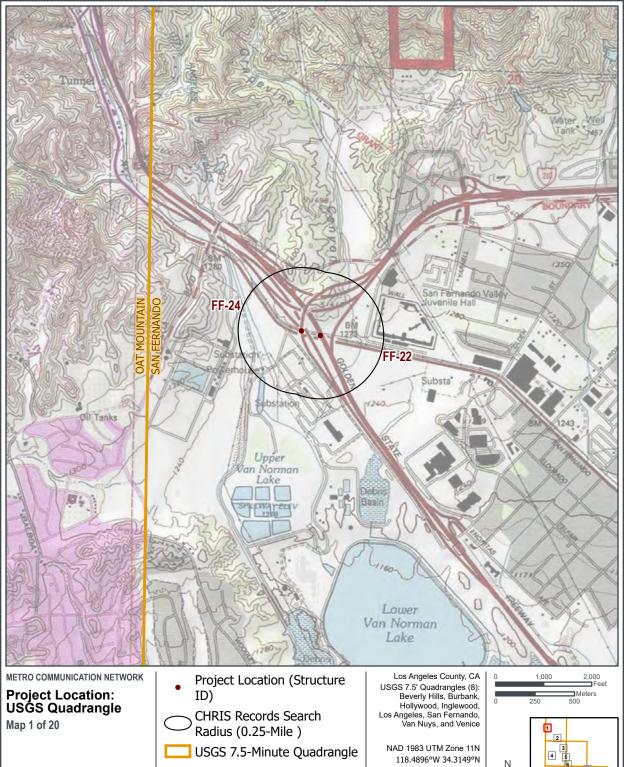
Archaeological and other heritage resources can be damaged or destroyed through uncontrolled public disclosure of information regarding their location. This document contains sensitive information regarding the nature and location of archaeological sites, which should not be disclosed to the general public or unauthorized persons pursuant to California Government Code 6254(r) and 6254.10.

Information regarding the location, character, or ownership of a cultural resource is exempt from the Freedom of Information Act pursuant to 54 USC 307103 (National Historic Preservation Act) and 16 USC Section 470(h) (Archaeological Resources Protections Act)

ATTACHMENT A Location Maps



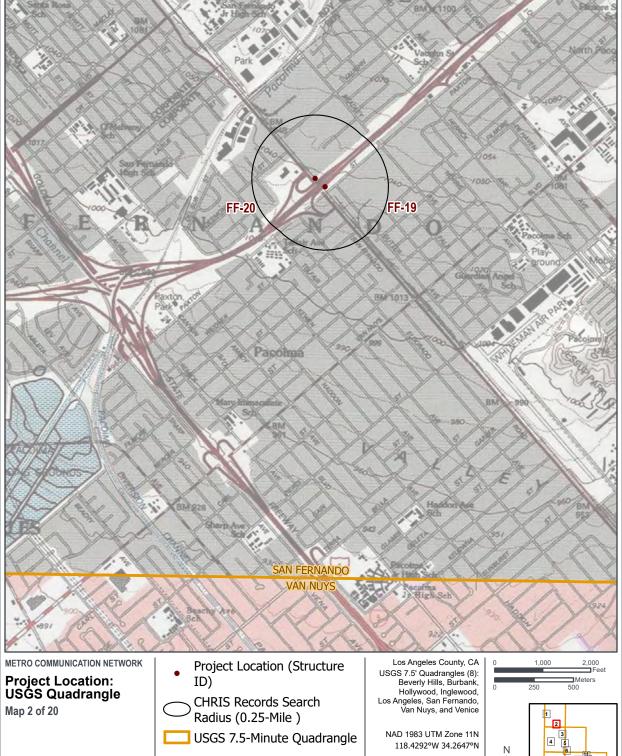
Base Map: ESRI ArcGIS Online, accessed July 2022 File:Location_24k_Overview



10 12 7 8 9 15 16 17 18 19

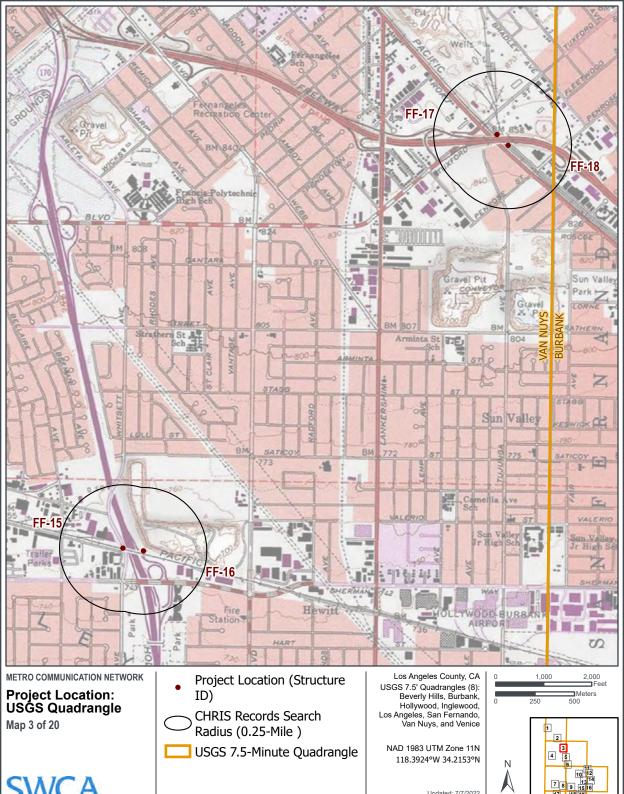
Updated: 7/7/2022 Project No. 74995 File:Location_24k

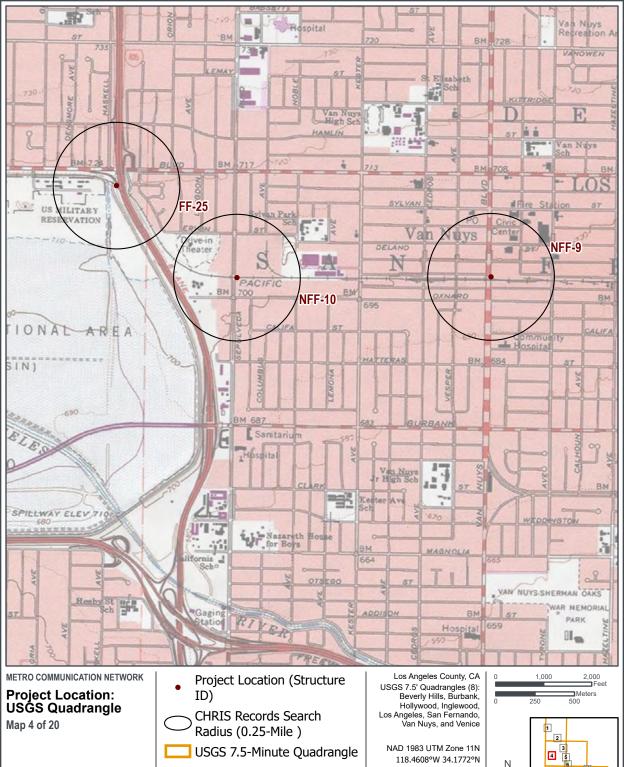




1:24,000

SWCA ENVIRONMENTAL CONSULTANT

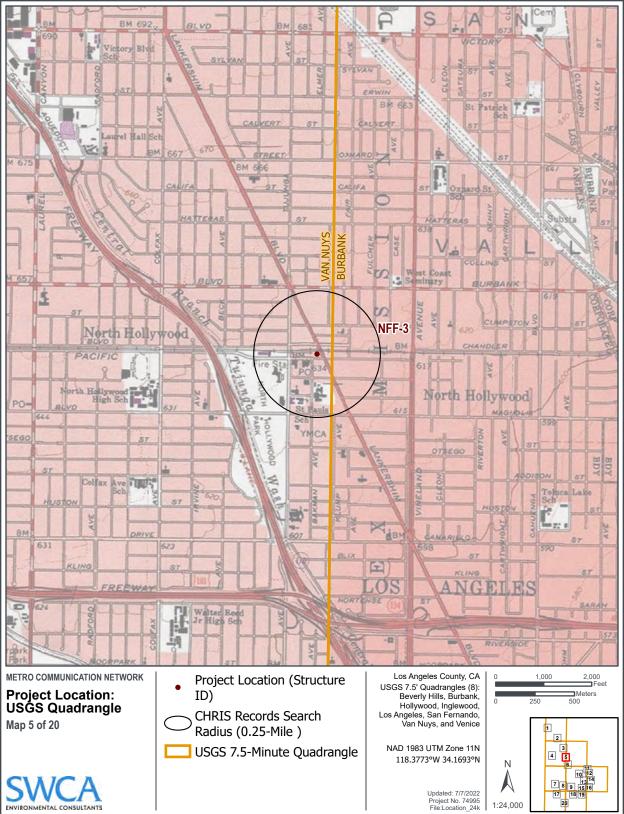


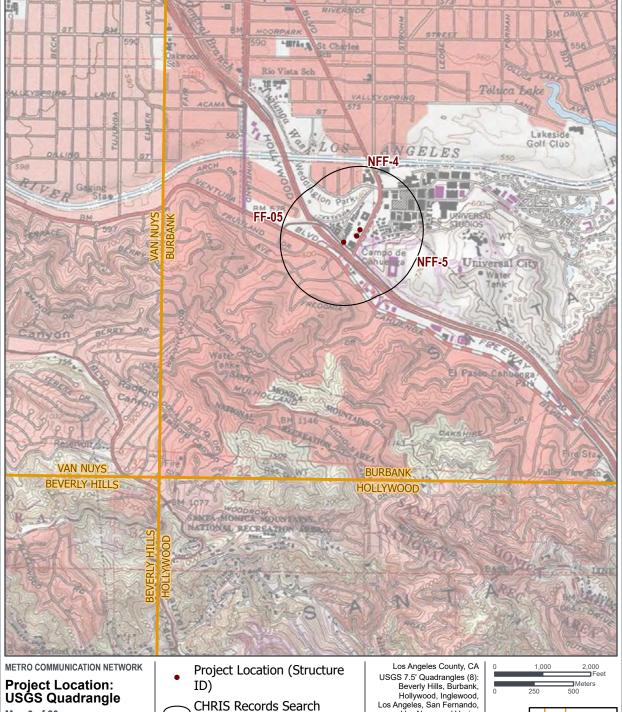


10 12 7 8 9 15 16

Updated: 7/7/2022 Project No. 74995 File:Location_24k







Map 6 of 20

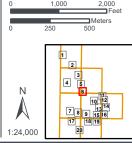


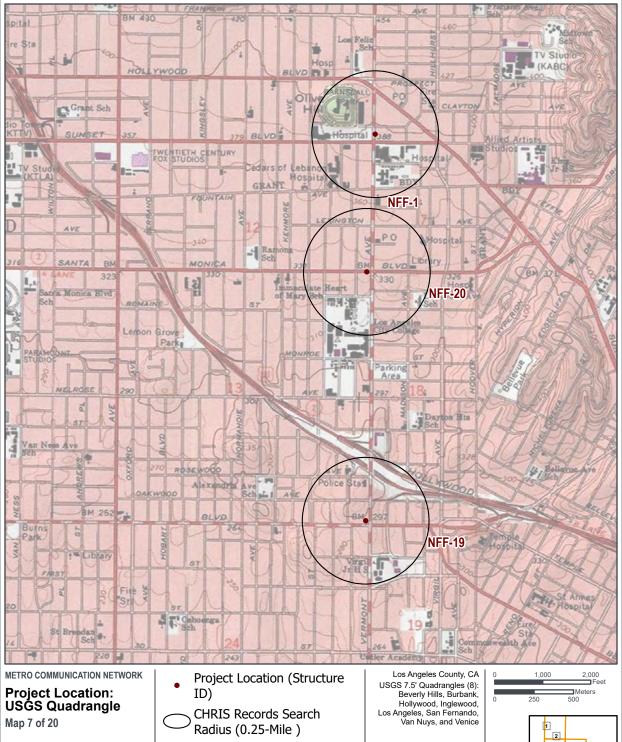
- Radius (0.25-Mile)
- USGS 7.5-Minute Quadrangle

Van Nuys, and Venice

NAD 1983 UTM Zone 11N

118.3656°W 34.1338°N

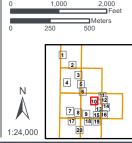


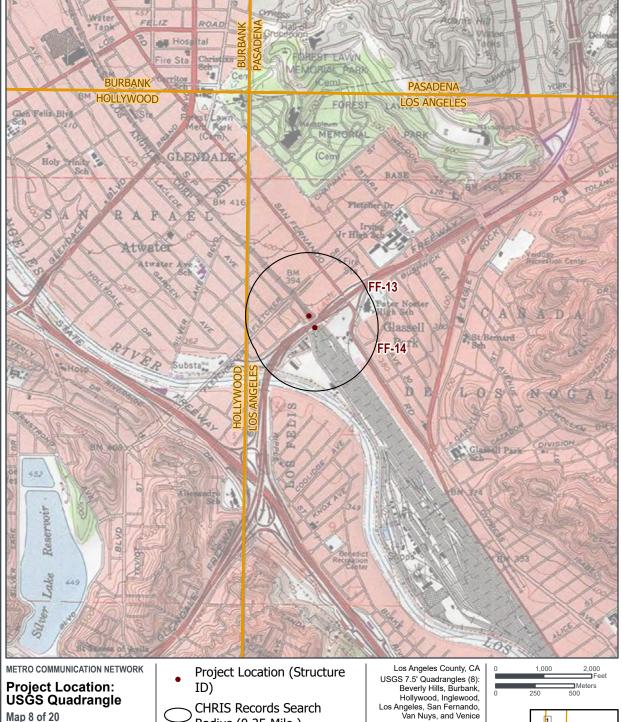


USGS 7.5-Minute Quadrangle

NAD 1983 UTM Zone 11N

118.2958°W 34.0871°N








Radius (0.25-Mile)

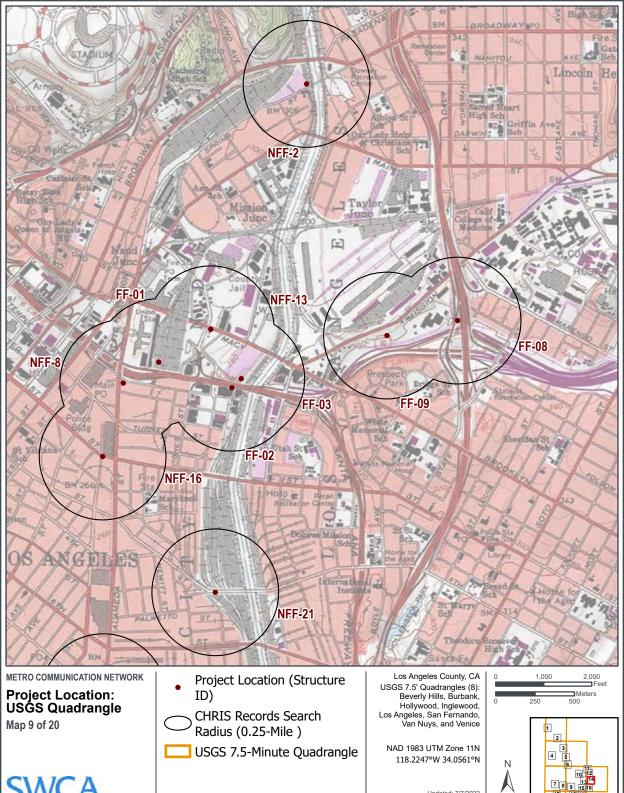
USGS 7.5-Minute Quadrangle

Van Nuys, and Venice

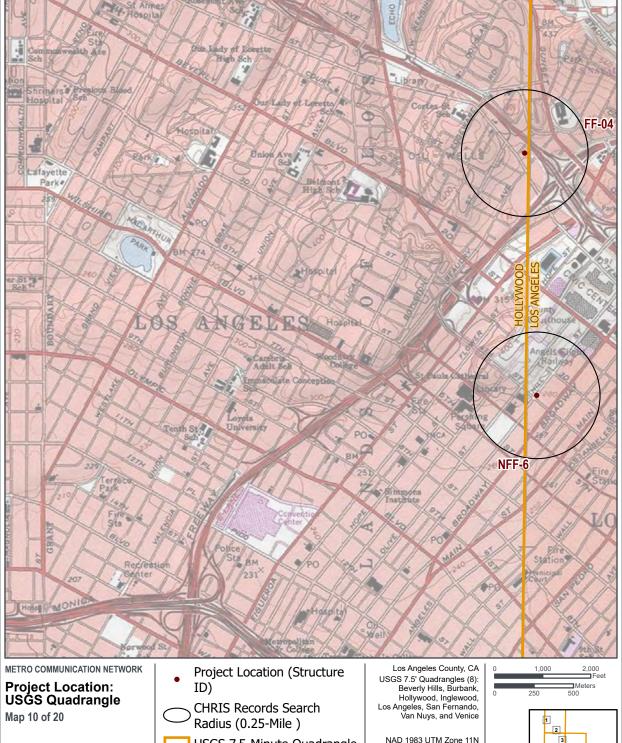
NAD 1983 UTM Zone 11N

118.2464°W 34.1116°N








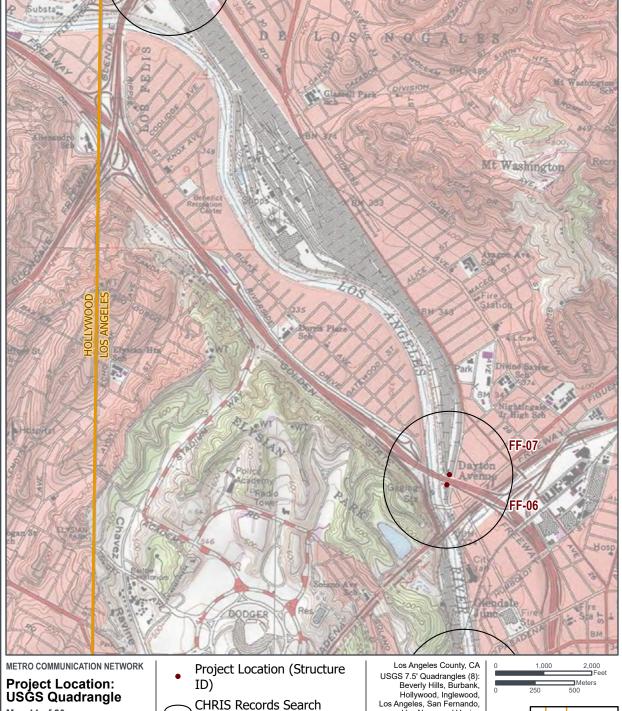


USGS 7.5-Minute Quadrangle

NAD 1983 UTM Zone 11N

118.2657°W 34.054°N





Map 11 of 20



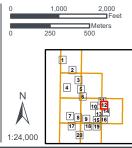
Radius (0.25-Mile)

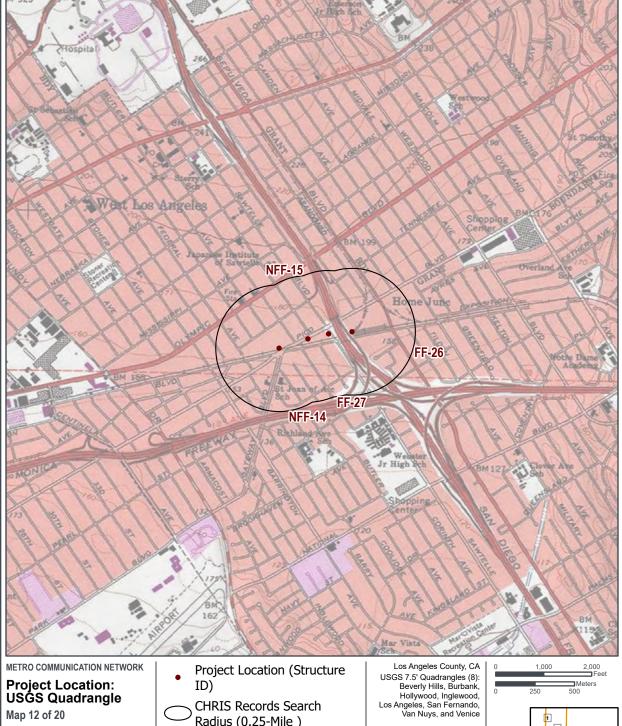
USGS 7.5-Minute Quadrangle

Van Nuys, and Venice

NAD 1983 UTM Zone 11N

118.2361°W 34.0915°N



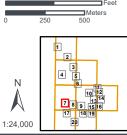


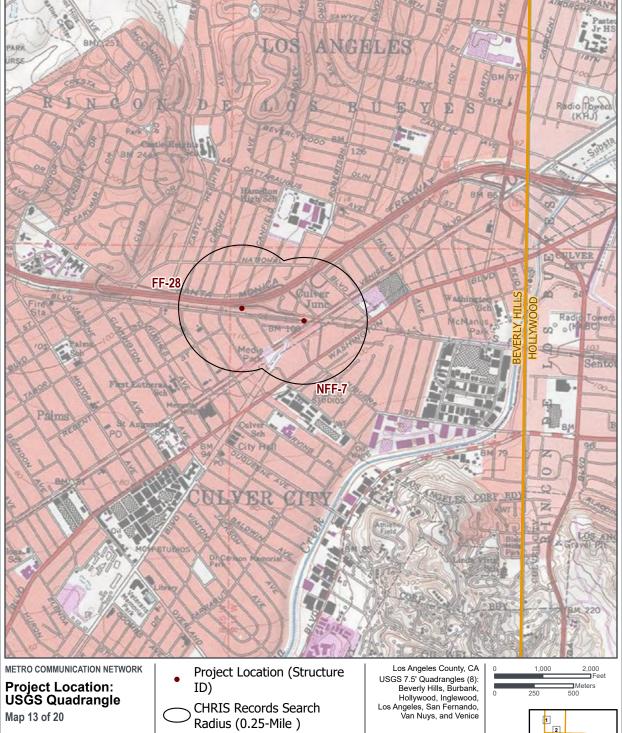
- Radius (0.25-Mile)
- USGS 7.5-Minute Quadrangle



118.4396°W 34.0352°N





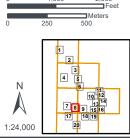


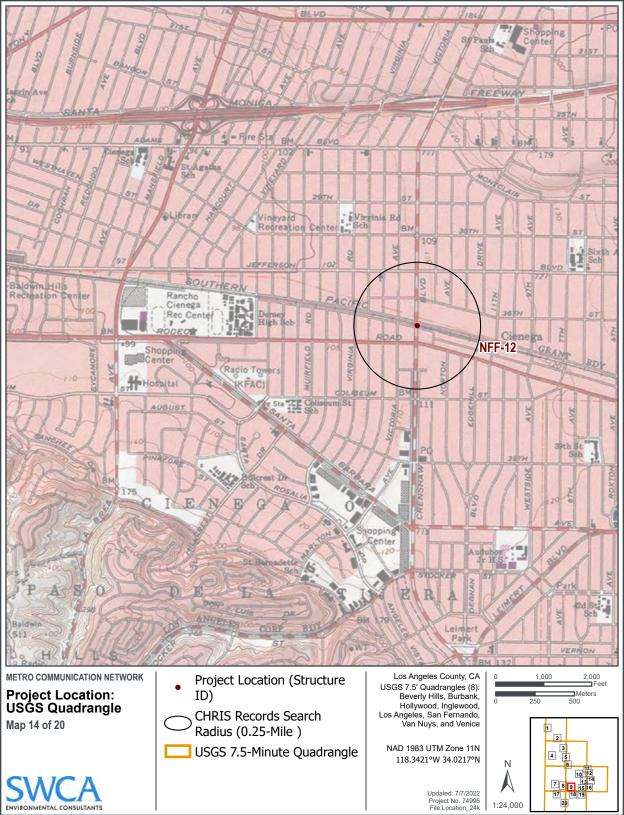


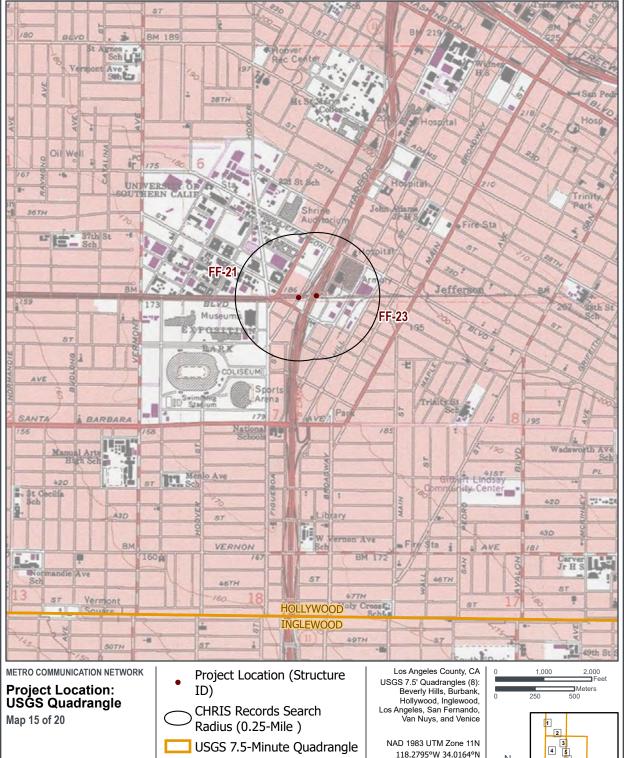
USGS 7.5-Minute Quadrangle

NAD 1983 UTM Zone 11N

118.3906°W 34.0276°N





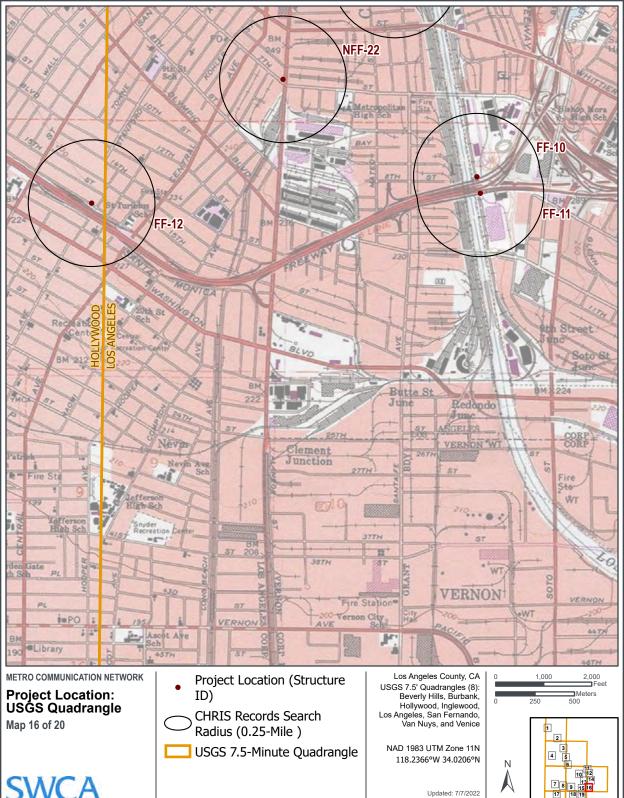


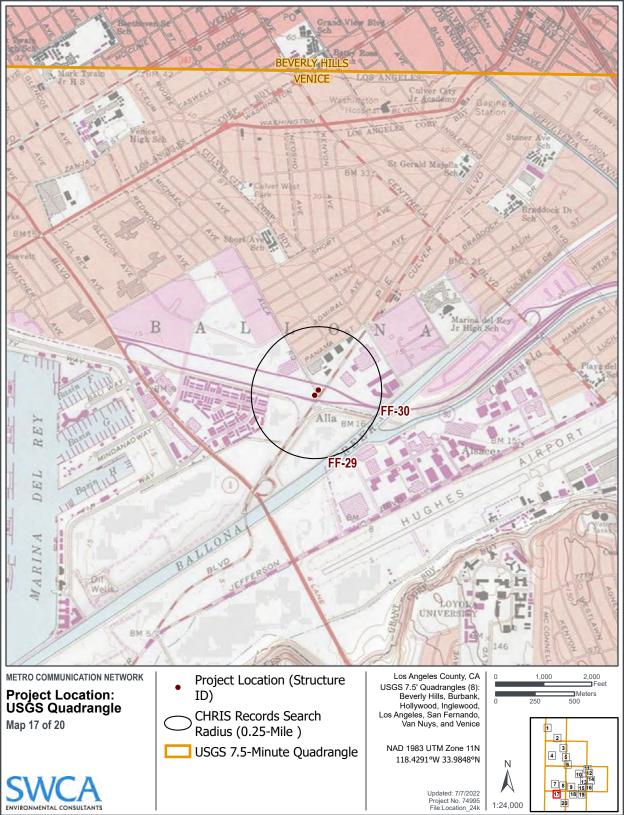
Ν

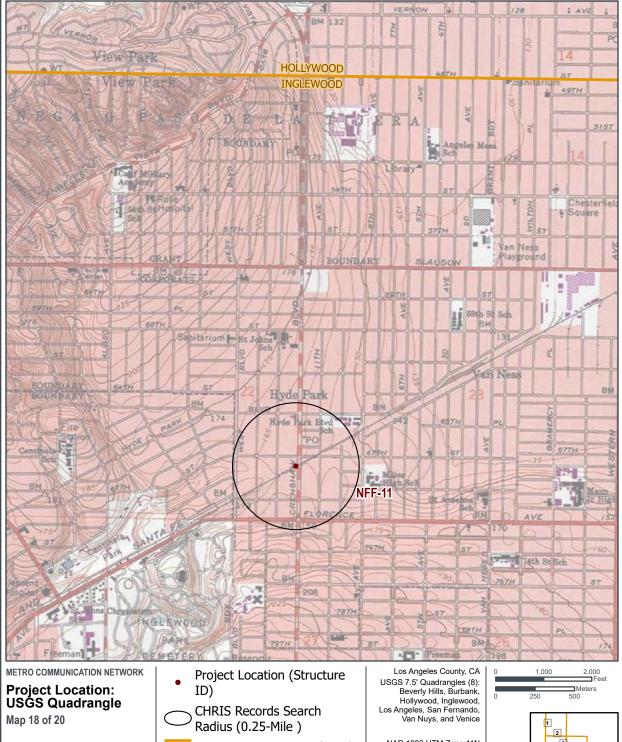
1:24,000

Updated: 7/7/2022 Project No. 74995 File:Location_24k

10 12 7 8 9 15 16




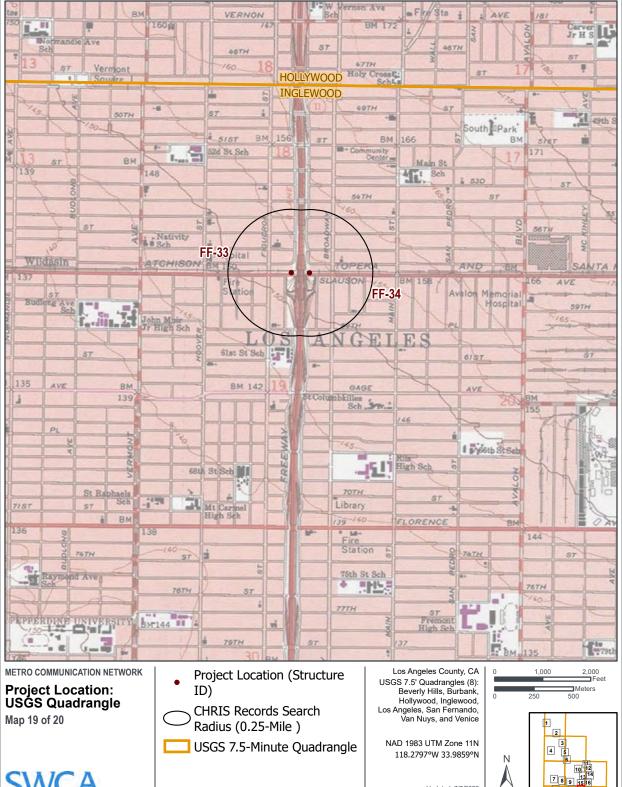




USGS 7.5-Minute Quadrangle

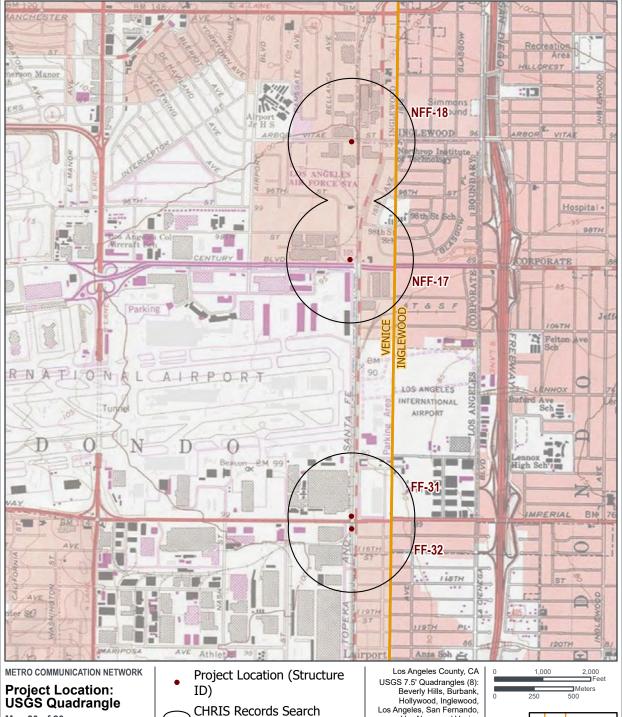
NAD 1983 UTM Zone 11N 118.3301°W 33.9854°N





1:24,000

SWCA ENVIRONMENTAL CONSULTANT



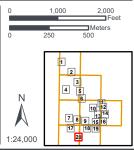
Map 20 of 20


- Radius (0.25-Mile)
- USGS 7.5-Minute Quadrangle

Van Nuys, and Venice

NAD 1983 UTM Zone 11N

118.3816°W 33.9416°N





Detailed Project Location

Map 1 of 41




Area of Potential Impact (API)

118.4897°W 34.3149°N


NAD 1983 UTM Zone 11N

Base Map: ESRI ArcGIS Online, accessed August 2022



1:1,300

Updated: 8/7/2022 Project No. 65926 File:Location_Aerial



Detailed Project

Location

Map 2 of 41




118.4287°W 34.2726°N

NAD 1983 UTM Zone 11N

Base Map: ESRI ArcGIS Online, accessed August 2022

1:1,300

Updated: 8/7/2022 Project No. 65926 File:Location_Aerial



Detailed Project Location


Map 3 of 41






NAD 1983 UTM Zone 11N

Base Map: ESRI ArcGIS Online, accessed August 2022



1:1,300

Updated: 8/7/2022 Project No. 65926 File:Location_Aerial



Detailed Project Location

Map 4 of 41



Area of Potential Impact (API)

118.4046°W 34.203°N



1:1,300

NAD 1983 UTM Zone 11N

Base Map: ESRI ArcGIS Online, accessed August 2022



Detailed Project Location

Map 5 of 41



Structure

Area of Potential Impact (API)

118.475°W 34.1861°N





NAD 1983 UTM Zone 11N

Base Map: ESRI ArcGIS Online, accessed August 2022



Detailed Project Location

Map 6 of 41



Structure

Area of Potential Impact (API)









NAD 1983 UTM Zone 11N

Base Map: ESRI ArcGIS Online, accessed August 2022



Detailed Project Location

Map 7 of 41



Structure

Area of Potential Impact (API)






1:1,300

NAD 1983 UTM Zone 11N

Base Map: ESRI ArcGIS Online, accessed August 2022



Detailed Project Location

Map 8 of 41



Structure

Area of Potential Impact (API)

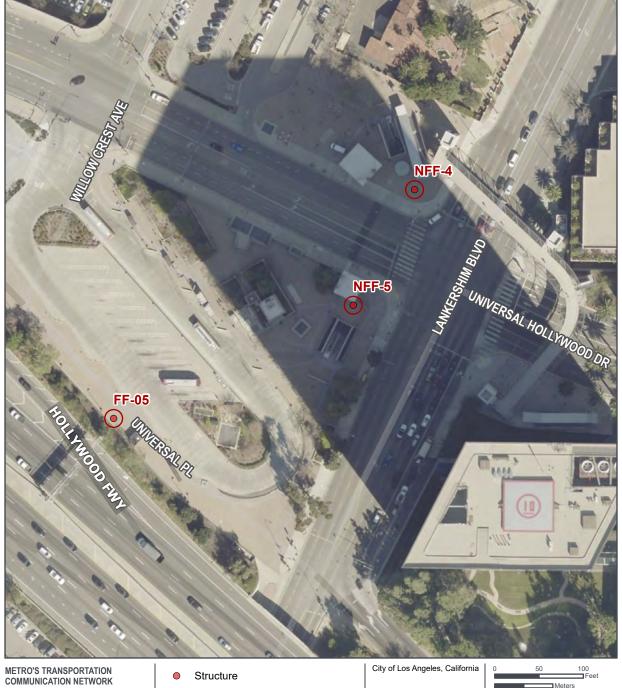
118.377°W 34.1683°N



1:1,300

NAD 1983 UTM Zone 11N

Base Map: ESRI ArcGIS Online, accessed August 2022



PROGRAM

Detailed Project Location

Map 9 of 41



Area of Potential Impact (API)


118.3627°W 34.1389°N

NAD 1983 UTM Zone 11N

Base Map: ESRI ArcGIS Online, accessed August 2022



1:1,300



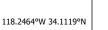
PROGRAM

Detailed Project Location

Map 10 of 41



Area of Potential Impact (API)



NAD 1983 UTM Zone 11N

Base Map: ESRI ArcGIS Online, accessed August 2022



1:1,300



Detailed Project Location

Map 11 of 41




Structure

Area of Potential Impact (API)

118.2916°W 34.0986°N

NAD 1983 UTM Zone 11N

Base Map: ESRI ArcGIS Online, accessed August 2022



1:1,300



Detailed Project Location


Map 12 of 41



Structure

Area of Potential Impact (API)

118.292°W 34.0907°N




1:1,300



NAD 1983 UTM Zone 11N

Base Map: ESRI ArcGIS Online, accessed August 2022



Detailed Project Location

Map 13 of 41



Structure


Area of Potential Impact (API)

118.2265°W 34.0826°N

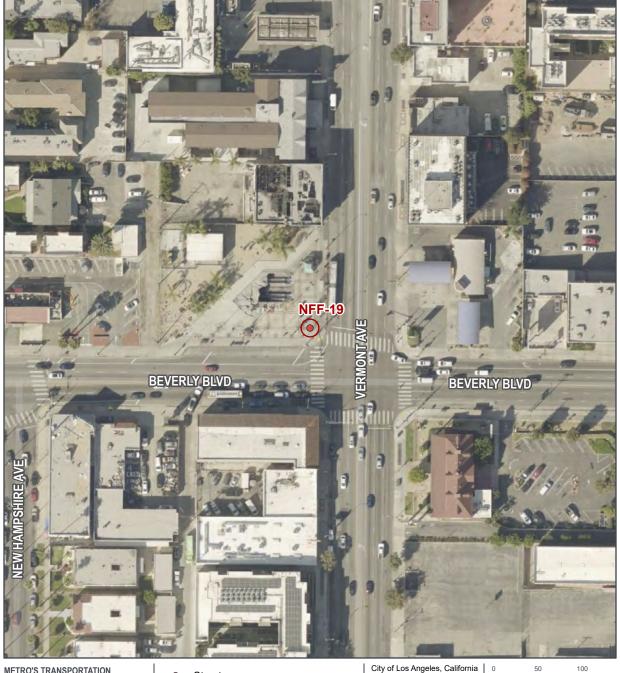
110.2203 W 54.0020 N

NAD 1983 UTM Zone 11N

Base Map: ESRI ArcGIS Online, accessed August 2022



1:1,300



Detailed Project Location

Map 14 of 41



Structure

Area of Potential Impact (API)


118.2919°W 34.0765°N



1:1,300

NAD 1983 UTM Zone 11N

Base Map: ESRI ArcGIS Online, accessed August 2022



Detailed Project Location

Map 15 of 41



Area of Potential Impact (API)

118.2253°W 34.0705°N



1:1,300

Meters



NAD 1983 UTM Zone 11N

Base Map: ESRI ArcGIS Online, accessed August 2022



PROGRAM

Detailed Project Location

Map 16 of 41




Area of Potential Impact (API)


118.2512°W 34.064°N

NAD 1983 UTM Zone 11N

Base Map: ESRI ArcGIS Online, accessed August 2022



1:1,300



Detailed Project Location

Map 17 of 41



Structure

Area of Potential Impact (API)






Base Map: ESRI ArcGIS Online, accessed August 2022



1:1,300



Detailed Project Location

Map 18 of 41



Structure

Area of Potential Impact (API)

City of Los Angeles, California

118.2317°W 34.0564°N


20

1:1,300



NAD 1983 UTM Zone 11N

Base Map: ESRI ArcGIS Online, accessed August 2022



COMMUNICATION NETWORK **PROGRAM**

Detailed Project Location

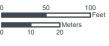
Map 19 of 41



Area of Potential Impact (API)


118.2197°W 34.0563°N

NAD 1983 UTM Zone 11N Base Map: ESRI ArcGIS Online, accessed August 2022



1:1,300





Detailed Project Location

Map 20 of 41



Structure

Area of Potential Impact (API)

118.2377°W 34.0533°N




1:1,300

20

NAD 1983 UTM Zone 11N

Base Map: ESRI ArcGIS Online, accessed August 2022



COMMUNICATION NETWORK **PROGRAM**

Detailed Project Location

Map 21 of 41



Structure

Area of Potential Impact (API)

118.2352°W 34.0545°N



1:1,300



NAD 1983 UTM Zone 11N

Base Map: ESRI ArcGIS Online, accessed August 2022



COMMUNICATION NETWORK **PROGRAM**

Detailed Project Location

Map 22 of 41




Structure

Area of Potential Impact (API)

118.2298°W 34.0534°N


NAD 1983 UTM Zone 11N

Base Map: ESRI ArcGIS Online, accessed August 2022



1:1,300





Detailed Project Location

Map 23 of 41




118.2502°W 34.0503°N

NAD 1983 UTM Zone 11N

Base Map: ESRI ArcGIS Online, accessed August 2022

1:1,300





Detailed Project Location

Map 24 of 41



Structure

Area of Potential Impact (API)

118.239°W 34.0491°N



1:1,300


Meters

20

NAD 1983 UTM Zone 11N

Base Map: ESRI ArcGIS Online, accessed August 2022





Detailed Project Location

Map 25 of 41



Area of Potential Impact (API)


118.2312°W 34.0414°N

NAD 1983 UTM Zone 11N

Base Map: ESRI ArcGIS Online, accessed August 2022







PROGRAM

Detailed Project Location

Map 26 of 41




Area of Potential Impact (API)

118.439°W 34.0346°N


NAD 1983 UTM Zone 11N

Base Map: ESRI ArcGIS Online, accessed August 2022



1:1,300





PROGRAM

Detailed Project Location

Map 27 of 41



Area of Potential Impact (API)


118.4368°W 34.0349°N

NAD 1983 UTM Zone 11N

Base Map: ESRI ArcGIS Online, accessed August 2022



1:1,300



Detailed Project Location

Map 28 of 41




Structure

Area of Potential Impact (API)

118.4409°W 34.0331°N






1:1,300



NAD 1983 UTM Zone 11N

Base Map: ESRI ArcGIS Online, accessed August 2022



COMMUNICATION NETWORK **PROGRAM**

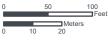
Detailed Project Location

Map 29 of 41



Area of Potential Impact (API)


118.2388°W 34.0353°N





NAD 1983 UTM Zone 11N

Base Map: ESRI ArcGIS Online, accessed August 2022



Detailed Project Location

Map 30 of 41

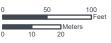


Structure

Area of Potential Impact (API)

City of Los Angeles, California


118.3954°W 34.0288°N



1:1,300

NAD 1983 UTM Zone 11N

Base Map: ESRI ArcGIS Online, accessed August 2022



Detailed Project Location

Map 31 of 41



Structure

Area of Potential Impact (API)

118.3911°W 34.028°N




NAD 1983 UTM Zone 11N

Base Map: ESRI ArcGIS Online, accessed August 2022



1:1,300





Detailed Project Location

Map 32 of 41




118.2518°W 34.0281°N

NAD 1983 UTM Zone 11N

Base Map: ESRI ArcGIS Online, accessed August 2022

1:1,300



COMMUNICATION NETWORK **PROGRAM**

Detailed Project Location

Map 33 of 41



Structure

Area of Potential Impact (API)

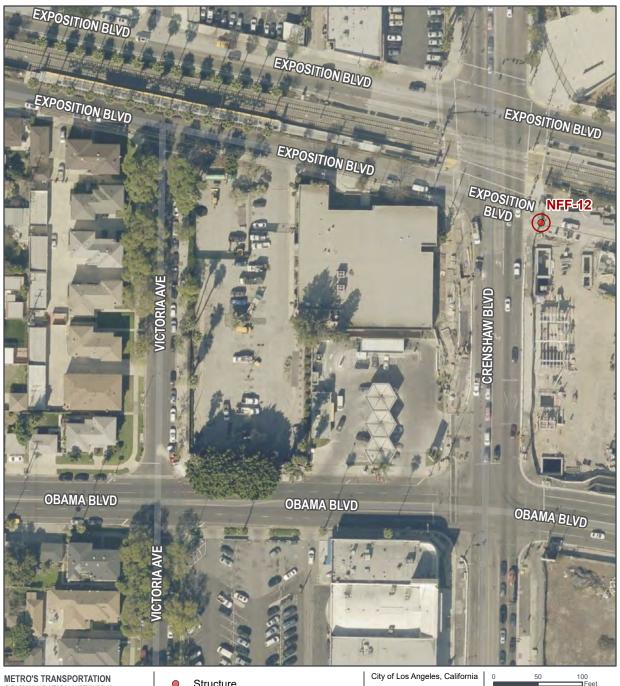
118.2252°W 34.0293°N





NAD 1983 UTM Zone 11N

Base Map: ESRI ArcGIS Online, accessed August 2022



Detailed Project Location

Map 34 of 41



Structure


Area of Potential Impact (API)



NAD 1983 UTM Zone 11N

Base Map: ESRI ArcGIS Online, accessed August 2022

1:1,300



Detailed Project Location

Map 35 of 41

118.2797°W 34.0183°N

NAD 1983 UTM Zone 11N

Base Map: ESRI ArcGIS Online, accessed August 2022

1:1,300



Detailed Project Location

Map 36 of 41



Structure

Area of Potential Impact (API)

118.2805°W 33.9893°N






20

NAD 1983 UTM Zone 11N

Base Map: ESRI ArcGIS Online, accessed August 2022



PROGRAM

Detailed Project Location

Map 37 of 41




Area of Potential Impact (API)

118.4287°W 33.9816°N

NAD 1983 UTM Zone 11N

Base Map: ESRI ArcGIS Online, accessed August 2022



1:1,300





Detailed Project Location

Map 38 of 41




Structure

Area of Potential Impact (API)

City of Los Angeles, California

118.3311°W 33.9777°N



1:1,300



NAD 1983 UTM Zone 11N

Base Map: ESRI ArcGIS Online, accessed August 2022



Detailed Project Location

Map 39 of 41



Structure

Area of Potential Impact (API)

City of Los Angeles, California


118.379°W 33.9525°N





NAD 1983 UTM Zone 11N

Base Map: ESRI ArcGIS Online, accessed August 2022



METRO'S TRANSPORTATION COMMUNICATION NETWORK **PROGRAM**

Detailed Project Location

Map 40 of 41



Structure

Area of Potential Impact (API)

City of Los Angeles, California

118.379°W 33.9457°N




1:1,300



NAD 1983 UTM Zone 11N

Base Map: ESRI ArcGIS Online, accessed August 2022

Updated: 8/7/2022 Project No. 65926 File:Location_Aerial



METRO'S TRANSPORTATION COMMUNICATION NETWORK PROGRAM

Detailed Project Location

Map 41 of 41



Structure

Area of Potential Impact (API)

118.3786°W 33.9307°N



NAD 1983 UTM Zone 11N

Base Map: ESRI ArcGIS Online, accessed August 2022



1:1,300

Updated: 8/7/2022 Project No. 65926 File:Location_Aerial

ATTACHMENT B

Report Figures

CONFIDENTIAL—NOT FOR PUBLIC DISTRIBUTION CONTENT HAS BEEN REMOVED FROM PUBLICLY CIRCULATED DRAFTS

Archaeological and other heritage resources can be damaged or destroyed through uncontrolled public disclosure of information regarding their location. This document contains sensitive information regarding the nature and location of archaeological sites, which should not be disclosed to the general public or unauthorized persons pursuant to California Government Code 6254(r) and 6254.10.

Information regarding the location, character, or ownership of a cultural resource is exempt from the Freedom of Information Act pursuant to 54 USC 307103 (National Historic Preservation Act) and 16 USC Section 470(h) (Archaeological Resources Protections Act)

ATTACHMENT C

Native American Heritage Commission Tribal Consultation Response Letter



NATIVE AMERICAN HERITAGE COMMISSION

June 21, 2022

Shine Ling LA Metro

Via Email to: tcn@metro.net

CHAIRPERSON Laura Miranda Luiseño

VICE CHAIRPERSON Reginald Pagaling Chumash

Parliamentarian Russell Attebery Karuk

Secretary
Sara Dutschke
Miwok

COMMISSIONER
William Mungary
Paiute/White Mountain
Apache

COMMISSIONER Isaac Bojorquez Ohlone-Costanoan

COMMISSIONER Buffy McQuillen Yokayo Pomo, Yuki, Nomlaki

COMMISSIONER Wayne Nelson Luiseño

COMMISSIONER Stanley Rodriguez Kumeyaay

EXECUTIVE SECRETARY Raymond C. Hitchcock Miwok/Nisenan

NAHC HEADQUARTERS 1550 Harbor Boulevard Suite 100 West Sacramento, California 95691 (916) 373-3710 nahc@nahc.ca.gov NAHC.ca.gov Re: Native American Tribal Consultation, Pursuant to the Assembly Bill 52 (AB 52), Amendments to the California Environmental Quality Act (CEQA) (Chapter 532, Statutes of 2014), Public Resources Code Sections 5097.94 (m), 21073, 21074, 21080.3.1, 21080.3.2, 21082.3, 21083.09, 21084.2 and 21084.3, Transportation Communication Network Project, Los Angeles County

Dear Ms. Ling:

Pursuant to Public Resources Code section 21080.3.1 (c), attached is a consultation list of tribes that are traditionally and culturally affiliated with the geographic area of the above-listed project. Please note that the intent of the AB 52 amendments to CEQA is to avoid and/or mitigate impacts to tribal cultural resources, (Pub. Resources Code §21084.3 (a)) ("Public agencies shall, when feasible, avoid damaging effects to any tribal cultural resource.")

Public Resources Code sections 21080.3.1 and 21084.3(c) require CEQA lead agencies to consult with California Native American tribes that have requested notice from such agencies of proposed projects in the geographic area that are traditionally and culturally affiliated with the tribes on projects for which a Notice of Preparation or Notice of Negative Declaration or Mitigated Negative Declaration has been filed on or after July 1, 2015. Specifically, Public Resources Code section 21080.3.1 (d) provides:

Within 14 days of determining that an application for a project is complete or a decision by a public agency to undertake a project, the lead agency shall provide formal notification to the designated contact of, or a tribal representative of, traditionally and culturally affiliated California Native American tribes that have requested notice, which shall be accomplished by means of at least one written notification that includes a brief description of the proposed project and its location, the lead agency contact information, and a notification that the California Native American tribe has 30 days to request consultation pursuant to this section.

The AB 52 amendments to CEQA law does not preclude initiating consultation with the tribes that are culturally and traditionally affiliated within your jurisdiction prior to receiving requests for notification of projects in the tribe's areas of traditional and cultural affiliation. The Native American Heritage Commission (NAHC) recommends, but does not require, early consultation as a best practice to ensure that lead agencies receive sufficient information about cultural resources in a project area to avoid damaging effects to tribal cultural resources.

The NAHC also recommends, but does not require that agencies should also include with their notification letters, information regarding any cultural resources assessment that has been completed on the area of potential effect (APE), such as:

1. The results of any record search that may have been conducted at an Information Center of the California Historical Resources Information System (CHRIS), including, but not limited to:

- A listing of any and all known cultural resources that have already been recorded on or adjacent to the APE, such as known archaeological sites;
- Copies of any and all cultural resource records and study reports that may have been provided by the Information Center as part of the records search response;
- Whether the records search indicates a low, moderate, or high probability that unrecorded cultural resources are located in the APE; and
- If a survey is recommended by the Information Center to determine whether previously unrecorded cultural resources are present.
- 2. The results of any archaeological inventory survey that was conducted, including:
 - Any report that may contain site forms, site significance, and suggested mitigation measures.

All information regarding site locations, Native American human remains, and associated funerary objects should be in a separate confidential addendum, and not be made available for public disclosure in accordance with Government Code section 6254.10.

- 3. The result of any Sacred Lands File (SLF) check conducted through the Native American Heritage Commission was <u>positive</u>. Please contact the Fernandeno Tataviam Band of Mission Indians, the Gabrieleno Band of Mission Indians Kizh Nation, the Gabrieleno/Tongva San Gabriel Band of Mission Indians, and the Gabrielino Tongva Indians of California Tribal Council on the attached list for more information.
- 4. Any ethnographic studies conducted for any area including all or part of the APE; and
- 5. Any geotechnical reports regarding all or part of the APE.

Lead agencies should be aware that records maintained by the NAHC and CHRIS are not exhaustive and a negative response to these searches does not preclude the existence of a tribal cultural resource. A tribe may be the only source of information regarding the existence of a tribal cultural resource.

This information will aid tribes in determining whether to request formal consultation. In the event that they do, having the information beforehand will help to facilitate the consultation process.

If you receive notification of change of addresses and phone numbers from tribes, please notify the NAHC. With your assistance, we can assure that our consultation list remains current.

If you have any questions, please contact me at my email address: Andrew.Green@nahc.ca.gov.

Sincerely,

Andrew Green

Cultural Resources Analyst

Indrew Green

Attachment

Native American Heritage Commission Tribal Consultation List Los Angeles County 6/21/2022

Barbareno/Ventureno Band of

Mission Indians

Julie Tumamait-Stenslie, Chairperson

365 North Poli Ave

Ojai, CA, 93023

Phone: (805) 646 - 6214 itumamait@hotmail.com

Chumash

Chumash Council of Bakersfield

Julio Quair, Chairperson

729 Texas Street

Bakersfield, CA, 93307 Phone: (661) 322 - 0121 chumashtribe@sbcglobal.net Chumash

Coastal Band of the Chumash Nation

Mia Lopez, Chairperson

P. O. Box 4464 Santa Barbara, CA, 93140

Phone: (805) 324 - 0135 cbcntribalchair@gmail.com Chumash

Chumash

Coastal Band of the Chumash Nation

Gabe Frausto. Vice Chair

P.O. Box 4464

Santa Barbara, CA, 93140 Phone: (805) 324 - 0135

cbcn22vicechair@gmail.com

Fernandeno Tataviam Band of Mission Indians

Jairo Avila, Tribal Historic and **Cultural Preservation Officer**

1019 Second Street, Suite 1

San Fernando, CA, 91340 Phone: (818) 837 - 0794

Fax: (818) 837-0796 jairo.avila@tataviam-nsn.us

Fernandeno Tataviam Band of Mission Indians

Rudy Ortega, Tribal President 1019 Second Street, Suite 1

San Fernando, CA, 91340 Phone: (818) 837 - 0794

Fax: (818) 837-0796 rortega@tataviam-nsn.us **Tataviam**

Tataviam

Gabrieleno Band of Mission Indians - Kizh Nation

Andrew Salas, Chairperson

P.O. Box 393

Covina, CA, 91723 Phone: (626) 926 - 4131

admin@gabrielenoindians.org

Gabrieleno/Tongva San Gabriel Band of Mission Indians

Gabrieleno

Gabrieleno

Gabrielino

Gabrielino

Gabrielino

Anthony Morales, Chairperson

P.O. Box 693

San Gabriel, CA, 91778

Phone: (626) 483 - 3564 Fax: (626) 286-1262

GTTribalcouncil@aol.com

Gabrielino /Tongva Nation

Sandonne Goad, Chairperson

106 1/2 Judge John Aiso St., Gabrielino

#231

Los Angeles, CA, 90012 Phone: (951) 807 - 0479

sqoad@gabrielino-tongva.com

Gabrielino Tongva Indians of California Tribal Council

Christina Conley, Tribal

Consultant and Administrator

P.O. Box 941078 Simi Valley, CA, 93094

Phone: (626) 407 - 8761

christina.marsden@alumni.usc.ed

Gabrielino Tongva Indians of California Tribal Council

Robert Dorame, Chairperson

P.O. Box 490

Bellflower, CA, 90707

Phone: (562) 761 - 6417

Fax: (562) 761-6417

gtongva@gmail.com

Gabrielino-Tongva Tribe

Charles Alvarez.

23454 Vanowen Street

West Hills, CA, 91307

roadkingcharles@aol.com

Phone: (310) 403 - 6048

This list is current only as of the date of this document. Distribution of this list does not relieve any person of statutory responsibility as defined in Section 7050.5 of the Health and Safety Code, Section 5097.94 of the Public Resources Code and section 5097.98 of the Public Resources Code.

This list is only applicable for consultation with Native American tribes under Public Resources Code Sections 21080.3.1 for the proposed Transportation Communication Network Project, Los Angeles County.

Native American Heritage Commission Tribal Consultation List Los Angeles County 6/21/2022

Juaneno Band of Mission Indians Acjachemen Nation -Belardes

Matias Belardes, Chairperson

32161 Avenida Los Amigos Juaneno

San Juan Capisttrano, CA, 92675

Phone: (949) 293 - 8522 kaamalam@gmail.com

Northern Chumash Tribal Council

Violet Walker, Chairperson

P.O. Box 6533

6533 Chumash

Los Osos, CA, 93412 Phone: (760) 549 - 3532 violetsagewalker@gmail.com

San Fernando Band of Mission Indians

Donna Yocum, Chairperson

P.O. Box 221838 Kitanemuk Newhall, CA, 91322 Vanyume Phone: (503) 539 - 0933 Tataviam

Fax: (503) 574-3308 ddyocum@comcast.net

San Luis Obispo County Chumash Council

1030 Ritchie Road Chumash

Cahuilla

Chumash

Grover Beach, CA, 93433

Santa Rosa Band of Cahuilla Indians

Lovina Redner, Tribal Chair

P.O. Box 391820 Anza, CA, 92539

Phone: (951) 659 - 2700 Fax: (951) 659-2228 Isaul@santarosa-nsn.gov

Santa Ynez Band of Chumash Indians

Kenneth Kahn, Chairperson

P.O. Box 517 Santa Ynez, CA, 93460

Phone: (805) 688 - 7997 Fax: (805) 686-9578

kkahn@santaynezchumash.org

Soboba Band of Luiseno Indians

Isaiah Vivanco, Chairperson

P. O. Box 487

San Jacinto, CA, 92581 Phone: (951) 654 - 5544 Fax: (951) 654-4198

ivivanco@soboba-nsn.gov

Soboba Band of Luiseno Indians

Joseph Ontiveros, Cultural Resource Department

P.O. BOX 487 San Jacinto, CA, 92581

Phone: (951) 663 - 5279 Fax: (951) 654-4198

jontiveros@soboba-nsn.gov

Cahuilla Luiseno

Cahuilla Luiseno

This list is current only as of the date of this document. Distribution of this list does not relieve any person of statutory responsibility as defined in Section 7050.5 of the Health and Safety Code, Section 5097.94 of the Public Resources Code and section 5097.98 of the Public Resources Code.

This list is only applicable for consultation with Native American tribes under Public Resources Code Sections 21080.3.1 for the proposed Transportation Communication Network Project, Los Angeles County.

ATTACHMENT D

California Historical Resources Information System Results

PARTIALLY CONFIDENTIAL— SOME CONTENT IS NOT FOR PUBLIC DISTRIBUTION AND HAS BEEN REMOVED FROM PUBLICLY CIRCULATED DRAFTS

Archaeological and other heritage resources can be damaged or destroyed through uncontrolled public disclosure of information regarding their location. This document contains sensitive information regarding the nature and location of archaeological sites, which should not be disclosed to the general public or unauthorized persons pursuant to California Government Code 6254(r) and 6254.10.

Information regarding the location, character, or ownership of a cultural resource is exempt from the Freedom of Information Act pursuant to 54 USC 307103 (National Historic Preservation Act) and 16 USC Section 470(h) (Archaeological Resources Protections Act)

South Central Coastal Information Center

California State University, Fullerton Department of Anthropology MH-426 800 North State College Boulevard Fullerton, CA 92834-6846 657.278.5395 / FAX 657.278.5542 sccic@fullerton.edu

California Historical Resources Information System
Orange, Los Angeles, and Ventura Counties

8/18/2022 Records Search File No.: 23958.10060 Chris Millington **SWCA Environmental Consultants** 51 W. Dayton Street Pasadena, CA 91105 Re: Record Search Results for the Metro Communications Network (Project number 74995) The South Central Coastal Information Center received your records search request for the project area(s) referenced above, located on the San Fernando, Van Nuys, Burbank, Beverly Hills, Hollywood, Los Angeles, Venice, and Inglewood, CA USGS 7.5' quadrangle(s). Due to the COVID-19 emergency, we have temporarily implemented new records search protocols. With the exception of some reports that have not yet been scanned, we are operationally digital for Los Angeles, Orange, and Ventura Counties. See attached document for your reference on what data is available in this format. The following reflects the results of the records search for the project area and a ¼-mile radius: As indicated on the data request form, the locations of archaeological resources are provided in the following format: \square custom GIS maps \boxtimes shape files \square hand drawn maps P-19-001575, P-19-004660 Archaeological resources within project area: 2 Archaeological resources within ¼-mile radius: SEE ATTACHED LIST ☐ enclosed ☒ not requested ☐ nothing listed Resource Database Printout (list): Resource Database Printout (details): □ enclosed ☒ not requested □ nothing listed Resource Digital Database (spreadsheet): □ enclosed □ not requested □ nothing listed Report Database Printout (list): □ enclosed ⋈ not requested □ nothing listed Report Database Printout (details): □ enclosed ⋈ not requested □ nothing listed Report Digital Database (spreadsheet): ☐ enclosed ☐ not requested ☐ nothing listed Resource Record Copies: □ enclosed □ not requested □ nothing listed Report Copies: ☐ enclosed ☒ not requested ☐ nothing listed OHP Built Environment Resources Directory (BERD) 2019: □ available online; please go to https://ohp.parks.ca.gov/?page_id=30338 Archaeo Determinations of Eligibility 2012: ☐ enclosed ☒ not requested ☐ nothing listed

☐ enclosed ☒ not requested ☐ nothing listed

 \square enclosed \boxtimes not requested \square nothing listed

Los Angeles Historic-Cultural Monuments

Historical Maps:

 Ethnographic Information:

 □ not available at SCCIC

 Historical Literature:

 □ not available at SCCIC

 GLO and/or Rancho Plat Maps:

 □ not available at SCCIC

<u>Caltrans Bridge Survey:</u> ⊠ not available at SCCIC; please go to

http://www.dot.ca.gov/hq/structur/strmaint/historic.htm

Shipwreck Inventory:

⊠ not available at SCCIC; please go to

http://shipwrecks.slc.ca.gov/ShipwrecksDatabase/Shipwrecks_Database.asp

Soil Survey Maps: (see below) ⊠ not available at SCCIC; please go to

http://websoilsurvey.nrcs.usda.gov/app/WebSoilSurvey.aspx

Please forward a copy of any resulting reports from this project to the office as soon as possible. Due to the sensitive nature of archaeological site location data, we ask that you do not include resource location maps and resource location descriptions in your report if the report is for public distribution. If you have any questions regarding the results presented herein, please contact the office at the phone number listed above.

The provision of CHRIS Data via this records search response does not in any way constitute public disclosure of records otherwise exempt from disclosure under the California Public Records Act or any other law, including, but not limited to, records related to archeological site information maintained by or on behalf of, or in the possession of, the State of California, Department of Parks and Recreation, State Historic Preservation Officer, Office of Historic Preservation, or the State Historical Resources Commission.

Due to processing delays and other factors, not all of the historical resource reports and resource records that have been submitted to the Office of Historic Preservation are available via this records search. Additional information may be available through the federal, state, and local agencies that produced or paid for historical resource management work in the search area. Additionally, Native American tribes have historical resource information not in the CHRIS Inventory, and you should contact the California Native American Heritage Commission for information on local/regional tribal contacts.

Should you require any additional information for the above referenced project, reference the record search number listed above when making inquiries. Requests made after initial invoicing will result in the preparation of a separate invoice.

Thank you for using the California Historical Resources Information System,

Isabela Kott

Digitally signed by Isabela Kott Date: 2022.08.18 17:57:32 -07'00'

Isabela Kott

Assistant Coordinator, GIS Program Specialist

Enclosures:

- (X) Emergency Protocols for LA, Orange, and Ventura County BULK Processing Standards 2 pages
- (X) GIS Shapefiles 376 shapes
- (X) Resource Digital Database (spreadsheet) 69 lines
- (X) Resource Record Copies (all archaeological) 677 pages

Emergency Protocols for LA, Orange, and Ventura County BULK or SINGLE PROJECT Records Searches IF YOU HAVE A GIS PERSON ON STAFF ONLY!!

These instructions are for qualified consultants with a valid Access and Use Agreement.

WE ARE ONLY PROVIDING DATA THAT IS ALREADY DIGITAL AT THIS TIME. SAN BERNARDINO COUNTY

IS NOT DIGITAL AND THESE INSTRUCTIONS DO NOT APPLY.

Some of you have a fully digital operation and have GIS staff on board who can process a fully digital deliverable from the Information Center. IF you can accept shape file data and do not require a custom map made for you by the SCCIC, and you are willing to sort the data we provide to you then these instructions are for you. Read further to be sure. You may have only one project at this time or some of you have a lot of different search locations that can be processed all at once. This may save you a lot of time getting results back and if we process your jobs in bulk, and you may enjoy significant cost savings as well. If you need individual invoice or summaries for each search location, then bulk processing is not for you and you need to submit a data request form for each search location.

Bulk processing will work for you if you have a GIS person on staff who can sort bulk data for you and make you any necessary project maps. This type of job can have as many job locations as you want but the point is that we will do them in bulk — at the same time - not one at a time. We send all the bulk data back to you and you sort it. This will work if you need searches in LA, Orange, or Ventura AND if they all have the same search radius and if all the other search criteria is the same— no exceptions. This will not work for San Bernardino County because we are not fully digital for San Bernardino County. You must submit all your shape files for each location at the same time and this will count as one search. If you have some that need a different radius, or different search criteria, then you should submit that job separately with its own set of instructions.

INSTRUCTIONS FOR BULK PROCESSING:

Please send in your requests via email using the data request form along with the associated shape files and pdf maps of the project area(s) at 1-24k scale. PDFs must be able to be printed out on 8.5X 11 paper. We check your shape file data against the pdf maps. This is where we find discrepancies between your shape files and your maps. This is required.

Please use this data request form and make sure you fill it out properly. http://web.sonoma.edu/nwic/docs/CHRISDataRequestForm.pdf

DELIVERABLES:

A copy of the Built Environment Resources Directory or BERD for Los Angeles, Orange, Ventura,
or San Bernardino County can now be found at the OHP Website for you to do your own
research. This replaces the old Historic Properties Directory or HPD. We will not be searching
this for you at this time but you can search it while you are waiting for our results to save time.

You will only get shapefiles back, which means that you will have to make your own maps for each project location. WARNING! If you don't request the shape files, you won't be able to tell which reports are in the project area or the search radius. Please note that you are charged for

each map feature even if you opt out of receiving shape files. You cannot get secondary products such as bibliographies or pdfs of records in the project area or search radius if you don't pay for the primary products (shape files) as this is the scaffolding upon which the secondary products are derived. If you do not understand the digital fee structure, ask before we process your request and send you data. You can find the digital fee structure on the OHP website under the CHRIS tab. In order to keep costs down, you must be willing to make adjustments to the search radius or what you are expecting to receive as part of the search. Remember that some areas are loaded with data and others are sparse – our fees will reflect that.

- 2. You will get a bulk processed bibliographies for resources and reports as selected; you will not get individual bibliographies for each project location.
- 3. You will get pdfs of resources and reports if you request them, provided that they are in digital formats. We will not be scanning records or reports at this time.
- 4. You will get one invoice for the bulk data processing. We can't bill this as individual jobs on separate invoices for you. If there are multiple project names, we are willing to reference all the job names on the invoice if needed. If there a lot of job id's we may ask you to send them in an email so that we can copy and paste it into the invoice details. If you need to bill your clients for the data, you can refer to our fee schedule on the OHP website under the CHRIS tab and apply the fees accordingly.
- 5. We will be billing you at the staff rate of \$150 per hour and you will be charged for all resources and report locations according to the CHRIS Fee Structure. (\$12 per GIS shape file; 0.15 per pdf page, or 0.25 per excel line; quad fees will apply if your research includes more than 2 quads). Discounts offered early on in our Covid-19 response will no longer be offered on any records searched submitted after October 5th, 2020.
- 6. Your packet will be sent to you electronically via Dropbox. We use 7-zip to password protect the files so you will need both on your computers. We email you the password. If you can't use Dropbox for some reason, then you will need to provide us with your Fed ex account number and we will ship you a disc with the results. As a last resort, we will ship on a disc via the USPS. You may be billed for our shipping and handling costs.

I may not have been able to cover every possible contingency in this set of instructions and will update it if necessary. You can email me with questions at scic@fullerton.edu

Thank you,

Stacy St. James South Central Coastal Information Center

Los Angeles, Orange, Ventura, and San Bernardino Counties

CHRIS Records Search Results: Archaeological Resources

Primary Number	Trinomial Number	Age	Туре	Recording Year (Recorder/Affiliation)	Relationship to Project Structure
P-19- 000007	CA-LAN- 000007/H	Prehistoric, Historic	Structure, Site	1951 (Meighan); 1980 (Huey, Romani); 2018 (Marc Beherec, AECOM)	Outside
P-19- 000054	CA-LAN- 000054/H	Prehistoric, Historic	Site	1949 (Eberhart); 2002 (Scott Kremkau, SRI)	Outside
P-19- 000887	CA-LAN- 000887H	Historic	Site	1978 (J.G. Costello); 1999 (Beth Padon, LSA)	Outside
P-19- 001575	CA-LAN- 001575/H	Prehistoric, Historic	Site	1989 (John M. Foster, Greenwood & Associates); 2000 (M. Horne, K. Warren, Applied Earthworks); 2004 (Warren, Applied Earthworks); 2020 (S. Gordenstein, Applied Earthworks)	Within FF-01
P-19- 001945	CA-LAN- 001945H	Historic	Site	1991 (Albert Knight, Western Mojave Survey Association); 2003 (Roberta S. Greenwood, Greenwood & Associates)	Outside
P-19- 002394	CA-LAN- 002394H	Historic	Site	1995 (Mark D. Selverston, Greenwood & Associates)	Outside
P-19- 002741	CA-LAN- 002741H	Historic	Site	1998 (Jay Michalsky, LSA Associates, Inc)	Outside
P-19- 002791	CA-LAN- 002791H	Historic	Building, Structure, Site	1999 (John M. Foster, Greenwood & Assoc)	Outside
P-19- 002804	CA-LAN- 002804H	Historic	Site	2000 (John M. Foster, Greenwood & Associates)	Outside
P-19- 003076	CA-LAN- 003076H	Historic	Site	2002 (Alice Hale, Greenwood & Associates)	Outside
P-19- 003100	CA-LAN- 003100H	Historic	Site	2002 (A. Wesson, URS Corporation)	Outside
P-19- 003101	CA-LAN- 003101H	Historic	Site	2002 (A. Wesson, URS)	Outside
P-19- 003120	CA-LAN- 003120H	Historic	Structure, Object, Site	2003 (Peter Messick, Greenwood & Assoc.); 2010 (Michael Sampson and Mary Garrett, State of Calif., Dept of Parks & Rec.)	Outside
P-19- 003169	CA-LAN- 003169H	Historic	Site	2003 (M. Robinson, N. Harris, Applied Earthworks, Inc)	Outside
P-19- 003303	CA-LAN- 003303H	Historic	Site	2003 (Robin Turner, Victoria Avalos, Cogstone Resource Management)	Outside
P-19- 003304	CA-LAN- 003304H	Historic	Site	2003 (Robin Turner, Victoria Avalos, Cogstone Resource Management)	Outside
P-19- 003305	CA-LAN- 003305H	Historic	Site	2003 (Robin Turner, Cogstone Resource Management)	Outside
P-19- 003306	CA-LAN- 003306H	Historic	Site	2003 (Robin Turner, Cogstone Resource Management)	Outside
P-19- 003307	CA-LAN- 003307H	Historic	Site	2003 (Robin Turner, Cogstone Resource Management)	Outside
P-19- 003337	CA-LAN- 003337H	Historic	Site	2000 (Frank Humphries, William Self Associates)	Outside
P-19- 003338	CA-LAN- 003338H	Protohistoric, Historic	Site	2000 (Humphries, Frank, William Self Associates); 2000 (Humphries, Frank, William Self Associates); 2006 (Moore, Leann, Cogstone Resource Management)	Outside

Primary Number	Trinomial Number	Age	Туре	Recording Year (Recorder/Affiliation)	Relationship to Project Structur
P-19- 003352	CA-LAN- 003352H	Historic	Site	2005 (John M. Foster, Greenwood & Associates)	Outside
P-19- 003353	CA-LAN- 003353H	Historic	Site	2005 (John M. Foster, Greenwood & Associates)	Outside
P-19- 003549	CA-LAN- 003549H	Historic	Site, Element of District	2006 (A. Cordner, Greenwood & Associates); 2019 (Marc A. Beherec, AECOM)	Outside
P-19- 003588	CA-LAN- 003588H	Historic	Site	2006 (John M. Foster, Greenwood & Associates)	Outside
P-19- 003686	-	Historic	Site	2003 (Alice Hale)	Outside
P-19- 003767	CA-LAN- 003767H	Historic	Building, Site	2007 (Laurie Solis, URS Corp)	Outside
P-19- 003777	CA-LAN- 003777H	Historic	Site	2008 (Candace Ehringer, Frank Humphries, EDAW, Inc); 2011 (Dana Slawson, Greenwood and Associates)	Outside
P-19- 003803	CA-LAN- 003803H	Historic	Structure, Site	2008 (Monica Strauss, Sara Dietler, John Dietler, Candace Ehringer, Edaw)	Outside
P-19- 003862	CA-LAN- 003862H	Historic	Site	2009 (Dietler, John and Gini Austerman, SWCA Environmental Consultants)	Outside
P-19- 004112	CA-LAN- 004112H	Historic	Structure, Site, Other	2008 (Candace Ehringer, Linda Kry, Frank Humphries, and Adela L. Amaral, AECOM)	Outside
P-19- 004113	CA-LAN- 004113H	Historic	Structure, Site, Other	2008 (Candace Ehringer & Frank Humphries, AECOM)	Outside
P-19- 004171	CA-LAN- 004171H	Historic	Site	2009 (Denise Ruzicka and Karimah Richardson, Archaeopaleo Resource Management)	Outside
P-19- 004182	CA-LAN- 004182H	Historic	Site	2011 (John M. Foster, Greenwood & Associates)	Outside
P-19- 004192	CA-LAN- 004192H	Historic	Site	2010 (L. Solis, N. Orsi, URS Corporation)	Outside
P-19- 004193	CA-LAN- 004193H	Historic	Site	2010 (L. Solis, N. Orsi, URS Corporation)	Outside
P-19- 004198	CA-LAN- 004198H	Historic	Site	2011 (Linda Kry and Adela Amaral, AECOM)	Outside
P-19- 004320	-	Historic	Site	2006 (A. Cordner)	Outside
P-19- 004451	-	Historic	Site	2014 (Andrew Garrison, SRS)	Outside
P-19- 004460	CA-LAN- 004460H	Historic	Site	2014 (Michael Vader, ESA); 2016 (V. Ortiz, ESA)	Within NFF-13
P-19- 004644	CA-LAN- 004644H	Historic	Site	2015 (Jillian L. Hahnlen, Brian F. Smith & Associates)	Outside
P-19- 004648	CA-LAN- 004648H	Historic	Site	2015 (Reily Murphy, AECOM)	Outside
P-19- 004649	CA-LAN- 004649H	Historic	Site	2012 (Frank Humphries, AECOM)	Outside
P-19- 004650	CA-LAN- 004650H	Historic	Site	2012 (Frank Humphries, AECOM)	Outside

Primary Number	Trinomial Number	Age	Туре	Recording Year (Recorder/Affiliation)	Relationship to Project Structure
P-19- 004651	CA-LAN- 004651H	Historic	Site	2012 (Reily Murphy, AECOM)	Outside
P-19- 004652	CA-LAN- 004652H	Historic	Site	2013 (Frank Humphries, AECOM)	Outside
P-19- 004653	CA-LAN- 004653H	Historic	Site	2013 (Frank Humphries, AECOM)	Outside
P-19- 004654	CA-LAN- 004654H	Historic	Site	2013 (Frank Humphries, AECOM)	Outside
P-19- 004655	CA-LAN- 004655H	Historic	Site	2013 (Frank Humphries, AECOM)	Outside
P-19- 004656	CA-LAN- 004656H	Historic	Site	2012 (Frank Humphries, AECOM)	Outside
P-19- 004657	CA-LAN- 004657H	Historic	Site	2012 (Frank Humphries, AECOM)	Outside
P-19- 004658	CA-LAN- 004658H	Historic	Site	2013 (Frank Humphries, AECOM)	Outside
P-19- 004659	CA-LAN- 004659H	Historic	Site	2013 (Frank Humphries, AECOM)	Outside
P-19- 004660	CA-LAN- 004660H	Historic	Site	2013 (Frank Humphries, AECOM)	Outside
P-19- 004661	CA-LAN- 004661H	Historic	Site	2014 (Frank Humphries, AECOM)	Outside
P-19- 004662	CA-LAN- 004662	Prehistoric	Site	2013 (Frank Humphries, AECOM)	Outside
P-19- 004670	CA-LAN- 004670H	Historic	Site	2014 (Holly Duke, Cogstone)	Outside
P-19- 004741	CA-LAN- 004741H	Historic	Site	2007 (Jillian L. Hahnlen, Brian F. Smith & Associates, Inc)	Outside
P-19- 004802	CA-LAN- 004802H	Historic	Site	2013 (Marc A. Beherec, AECOM)	Outside
P-19- 004829	CA-LAN- 004829H	Historic	Site	2017 (H. Chodsky, ESA)	Outside
P-19- 004832	-	Historic	Site	2017 (Nicholas Hearth, Duke CRM)	Outside
P-19- 004862	-	Historic	Site	2015 (Marc Beherec, AECOM)	Outside
P-19- 004903	CA-LAN- 004903H	Historic	Structure, Object, Site	2013 (Kyle Garcia, ESA)	Outside
P-19- 004914	CA-LAN- 004914H	Historic	Site	2019 (C. Ehringer, ESA)	Outside
P-19- 100281	-	Prehistoric	Other	1998 (A. Hale, Greenwood & Associates)	Outside
P-19- 100881	-	Historic	Object	2009 (K. Richardson, M. Phil, ArchaeoPaleo Resource Management)	Outside
P-19- 120013	-	Prehistoric, Historic	Site	1996 (P. Eisentraut, SCC Information, UCLA)	Outside
P-19- 120014	-	Historic	Site	1996 (P. Eisentraut, SCC Information, UCLA)	Outside

Source: South Central Coastal Information Center (2022)

Appendix L.2



AB 52 Notification Letters and Delivery Confirmations

May 20, 2022

RE: AB 52 Tribal Consultation Notice—Transportation Communication Network Project

Dear Tribal Representative:

This letter is to inform you that the Los Angeles Metropolitan Transportation Authority (LA Metro) as the Lead Agency under the California Environmental Quality Act (CEQA), is reviewing the following proposed Project:

LA Metro proposes to implement the Transportation Communication Network (TCN) Program (Project or TCN Program), which would provide a network of digital displays (TCN Structures) that would incorporate intelligent technology components to promote roadway efficiency, improve public safety, increase communication, and provide for outdoor advertising that would be used to fund new and expanded transportation programs consistent with the goals of the Metro Vision 2028 Plan. Implementation of the Project would include the installation of up to 34 Freeway-Facing TCN Structures and 22 Non-Freeway Facing TCN Structures, all on LA Metro-owned property with locations listed on Table 1 and Table 2 on pages 2 and 3 and shown on the attached three figures. The locations for the TCN Structures are used primarily for Metro operations which include rail corridors, stations, parking, bus depots, and equipment lots. The total maximum amount of digital signage associated with the TCN Structures would be up to approximately 65,000 square feet. As part of implementation of the TCN Structures, a take-down program would also be implemented whereby existing static displays would be removed. Signage to be removed would include approximately 200 static displays on Metro-owned property located within the City of Los Angeles (City). The City would establish a Zoning Ordinance that would provide a mechanism to review and approve The Zoning Ordinance would regulate the location, the TCN Structures citywide. operation, design, take-down program, and community benefits of the TCN Structures. The Zoning Ordinance would also impose digital display and illumination standards to support the TCN Structures.

Construction of the Project would commence with the removal of static displays. The TCN Structures would each be constructed on an approximately 10-foot by 10-foot area. Construction would include the use of a drill rig that would drill a hole up to 50 feet in depth for the largest digital displays, however, the majority of the locations may only require depths of 30 feet or less, depending on soil conditions and size of the proposed TCN Structure. Further, minor trenching would be required to lay electrical conduit to connect to Los Angeles Department of Water and Power (LADWP). Limited grading and export of approximately 93 cubic yards of soil would be required per TCN Structure installation. The TCN Structures are anticipated to be installed in a phased approach, and would take approximately four weeks per sign for installation. Overall, Project construction is anticipated to commence in 2023 and be completed in 2025.

Table 1 Freeway Facing TCN Structure Locations

Sign ID	Map No.	Location
FF-01	3	US-101 North Lanes at Union Station
FF-02	3	US-101 South Lanes at Center Street
FF-03	3	US-101 North Lanes at Keller Street
FF-04	3	US-101 South Lanes at Beaudry Street
FF-05	1	US-101 North Lanes, Northwest of Lankershim Boulevard
FF-06	3	I-5 South Lanes at North Avenue 19
FF-07	3	I-5 North Lanes at San Fernando Road
FF-08	3	I-5 South Lanes and Exit Ramp to I-10
FF-09	3	I-10 West Lanes (Bus Yard)
FF-10	3	I-10 West Lanes and Entrance Ramp from I-5
FF-11	3	I-10 East Lanes and Exit Ramp to SR-60 and I-5
FF-12	3	I-10 West Lanes at Griffin Avenue and East 16th Street
FF-13	1	SR-2 South Lanes Northeast of Casitas Avenue
FF-14	1	SR-2 North Lanes Northeast of Casitas Avenue
FF-15	1	SR-170 South Lanes at Raymer Street
FF-16	1	SR-170 North Lanes North of Sherman Way
FF-17	1	I-5 North Lanes South of Tuxford Street
FF-18	1	I-5 South Lanes South of Tuxford Street
FF-19	1	SR-118 East of San Fernando Road
FF-20	1	SR-118 East of San Fernando Road
FF-21	2	I-110 South Lanes at Exposition Boulevard
FF-22	1	I-5 North Lanes at San Fernando Road
FF-23	2	I-110 North Lanes at Exposition Boulevard
FF-24	1	I-5 South Lanes at San Fernando Road and Sepulveda Boulevard
FF-25	1	I-405 South Lanes at Victory Boulevard
FF-26	2	I-405 North Lanes at Exposition Boulevard
FF-27	2	I-405 South Lanes at Exposition Boulevard
FF-28	2	I-10 West at Robertson Boulevard
FF-29	2	SR-90 East at Culver Boulevard
FF-30	2	SR-90 West at Culver Boulevard
FF-31	2	I-105 West Lanes at Aviation Boulevard
FF-32	2	I-105 East Lanes at Aviation Boulevard
FF-33	2	I-110 South Lanes at Slauson Avenue
FF-34	2	I-110 North Lanes at Slauson Avenue
Source: F	FKA, 2022.	

Per AB 52, you have the right to consult on a proposed project prior to the release of a negative declaration, mitigated negative declaration, or environmental impact report. You have 30 calendar days from receipt of this letter to notify us in writing if you want to consult on this project.

Table 2
Non-Freeway Facing TCN Structure Locations

Sign ID	Map No.	Location
NFF-1	1	Northeast corner of Vermont Avenue and Sunset Boulevard
NFF-2	3	Spring Street Bridge, 326 feet North of Aurora Street
NFF-3	1	Northwest corner of Lankershim Boulevard and Chandler Boulevard
NFF-4	1	Northwest corner of Lankershim Boulevard and Universal Hollywood Drive
NFF-5	1	Southwest corner of Lankershim Boulevard and Universal Hollywood Drive
NFF-6	3	Southwest corner of 4th Street and Hill Street
NFF-7	2	Venice Boulevard, 240 feet West of Robertson Boulevard
NFF-8	3	Southeast corner of Alameda Street and Commercial Street
NFF-9	1	Northeast corner of Van Nuys Boulevard and Orange Line Busline
NFF-10	1	Southeast corner of Sepulveda Boulevard and Erwin Street
NFF-11	2	Southwest of Crenshaw Boulevard, 175 feet South of 67th Street
NFF-12	2	Southeast corner of Crenshaw Boulevard and Exposition Boulevard
NFF-13	3	Southeast corner of East Cesar Chavez Avenue and North Vignes Street
NFF-14	2	Pico Boulevard and Exposition Boulevard, South of rail
NFF-15	2	Pico Boulevard, 445 feet West of Sawtelle Boulevard
NFF-16	3	Southeast corner of South Central Avenue and East 1st Street
NFF-17	2	Century Boulevard, 152 feet West of Aviation Boulevard
NFF-18	2	Southwest Aviation Boulevard and South of Arbor Vitae Street
NFF-19	2	Northwest corner of Vermont Avenue and Beverly Boulevard
NFF-20	2	Southwest corner of Santa Monica Boulevard and Vermont Avenue
NFF-21	3	South of 4th Street 210 feet East of South Santa Fe Avenue
NFF-22	3	Northwest corner of East 7th Street and South Alameda Street
Source: F	KA, 2022.	

Please provide your contact information and mail your request to:

LA Metro

Attn: Shine Ling, Manager, Development Review Team

One Gateway Plaza, Mail Stop 22-9 Los Angeles, CA 90012-3745

Email: tcn@metro.net Phone: (213) 922-3410

Sincerely,

Shine Ling, AICP

Manager, Development Review Team

Attachments:

Figure 1: Regional Project Location Map—North
Figure 2: Regional Project Location Map—South
Figure 3: Regional Project Location Map—Downtown

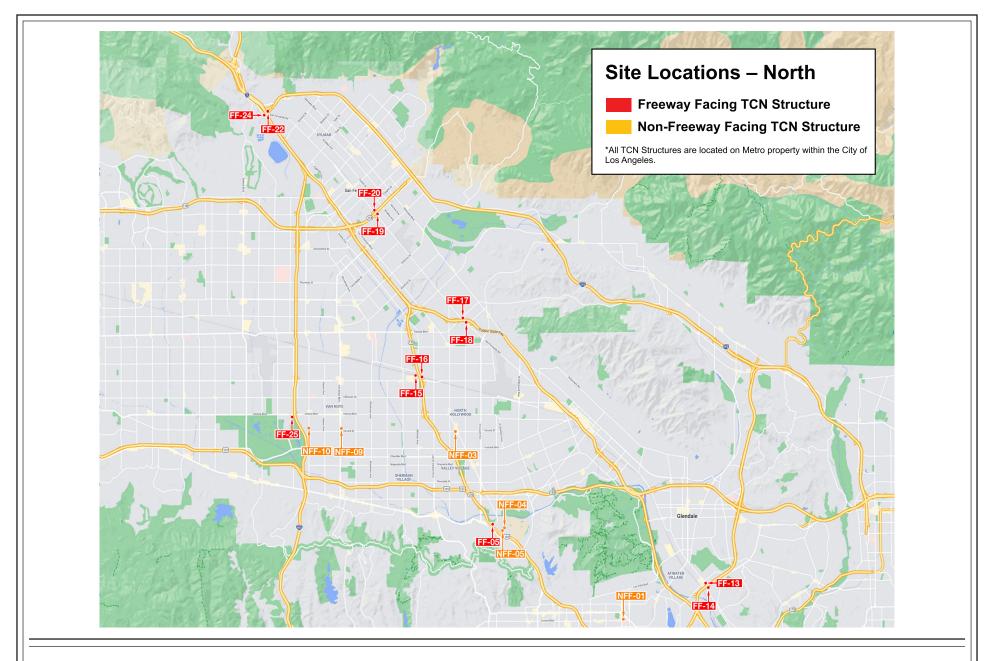


Figure 1
Regional Project Location Map – North

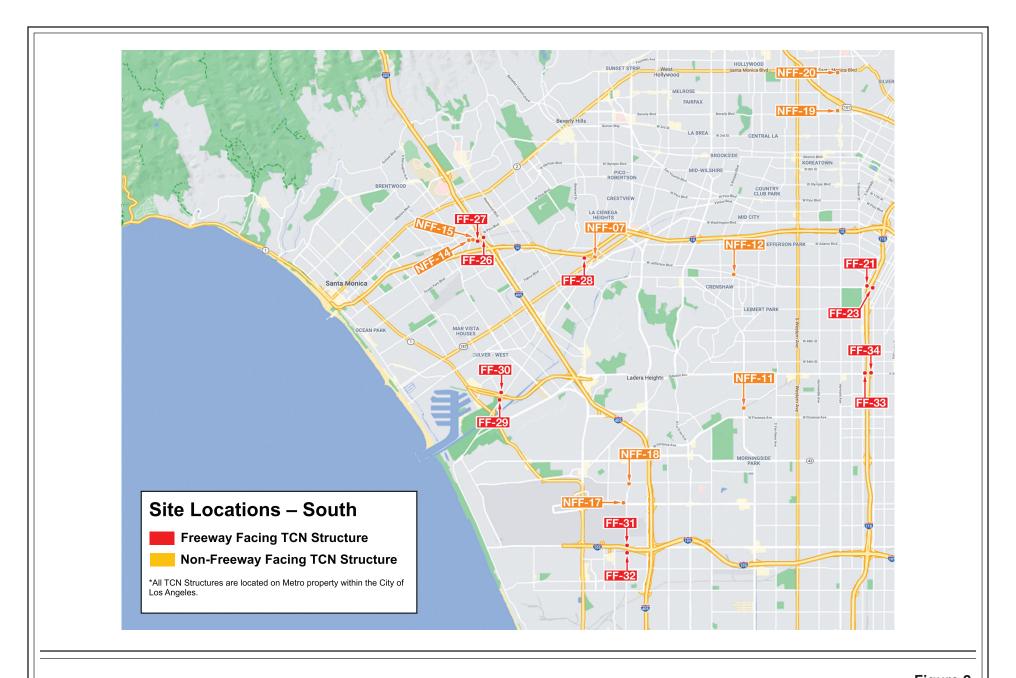


Figure 2
Regional Project Location Map – South



Figure 3
Regional Project Location Map – Downtown

July 21, 2022

RE: AB 52 Tribal Consultation Notice—Transportation Communication Network Project

Dear Tribal Representative:

This letter is to inform you that the Los Angeles Metropolitan Transportation Authority (LA Metro) as the Lead Agency under the California Environmental Quality Act (CEQA), is reviewing the following proposed Project:

LA Metro proposes to implement the Transportation Communication Network (TCN) Program (Project or TCN Program), which would provide a network of digital displays (TCN Structures) that would incorporate intelligent technology components to promote roadway efficiency, improve public safety, increase communication, and provide for outdoor advertising that would be used to fund new and expanded transportation programs consistent with the goals of the Metro Vision 2028 Plan. Implementation of the Project would include the installation of up to 34 Freeway-Facing TCN Structures and 22 Non-Freeway Facing TCN Structures, all on LA Metro-owned property with locations listed on Table 1 and Table 2 on pages 2 and 3 and shown on the attached three figures. The locations for the TCN Structures are used primarily for Metro operations which include rail corridors, stations, parking, bus depots, and equipment lots. The total maximum amount of digital signage associated with the TCN Structures would be up to approximately 65,000 square feet. As part of implementation of the TCN Structures, a take-down program would also be implemented whereby existing static displays would be removed. Signage to be removed would include approximately 200 static displays on Metro-owned property located within the City of Los Angeles (City). The City would establish a Zoning Ordinance that would provide a mechanism to review and approve The Zoning Ordinance would regulate the location, the TCN Structures citywide. operation, design, take-down program, and community benefits of the TCN Structures. The Zoning Ordinance would also impose digital display and illumination standards to support the TCN Structures.

Construction of the Project would commence with the removal of static displays. The TCN Structures would each be constructed on an approximately 10-foot by 10-foot area. Construction would include the use of a drill rig that would drill a hole up to 50 feet in depth for the largest digital displays, however, the majority of the locations may only require depths of 30 feet or less, depending on soil conditions and size of the proposed TCN Structure. Further, minor trenching would be required to lay electrical conduit to connect to Los Angeles Department of Water and Power (LADWP). Limited grading and export of approximately 93 cubic yards of soil would be required per TCN Structure installation. The TCN Structures are anticipated to be installed in a phased approach, and would take approximately four weeks per sign for installation. Overall, Project construction is anticipated to commence in 2023 and be completed in 2025.

Table 1 Freeway Facing TCN Structure Locations

Sign ID	Map No.	Location
FF-01	3	US-101 North Lanes at Union Station
FF-02	3	US-101 South Lanes at Center Street
FF-03	3	US-101 North Lanes at Keller Street
FF-04	3	US-101 South Lanes at Beaudry Street
FF-05	1	US-101 North Lanes, Northwest of Lankershim Boulevard
FF-06	3	I-5 South Lanes at North Avenue 19
FF-07	3	I-5 North Lanes at San Fernando Road
FF-08	3	I-5 South Lanes and Exit Ramp to I-10
FF-09	3	I-10 West Lanes (Bus Yard)
FF-10	3	I-10 West Lanes and Entrance Ramp from I-5
FF-11	3	I-10 East Lanes and Exit Ramp to SR-60 and I-5
FF-12	3	I-10 West Lanes at Griffin Avenue and East 16th Street
FF-13	1	SR-2 South Lanes Northeast of Casitas Avenue
FF-14	1	SR-2 North Lanes Northeast of Casitas Avenue
FF-15	1	SR-170 South Lanes at Raymer Street
FF-16	1	SR-170 North Lanes North of Sherman Way
FF-17	1	I-5 North Lanes South of Tuxford Street
FF-18	1	I-5 South Lanes South of Tuxford Street
FF-19	1	SR-118 East of San Fernando Road
FF-20	1	SR-118 East of San Fernando Road
FF-21	2	I-110 South Lanes at Exposition Boulevard
FF-22	1	I-5 North Lanes at San Fernando Road
FF-23	2	I-110 North Lanes at Exposition Boulevard
FF-24	1	I-5 South Lanes at San Fernando Road and Sepulveda Boulevard
FF-25	1	I-405 South Lanes at Victory Boulevard
FF-26	2	I-405 North Lanes at Exposition Boulevard
FF-27	2	I-405 South Lanes at Exposition Boulevard
FF-28	2	I-10 West at Robertson Boulevard
FF-29	2	SR-90 East at Culver Boulevard
FF-30	2	SR-90 West at Culver Boulevard
FF-31	2	I-105 West Lanes at Aviation Boulevard
FF-32	2	I-105 East Lanes at Aviation Boulevard
FF-33	2	I-110 South Lanes at Slauson Avenue
FF-34	2	I-110 North Lanes at Slauson Avenue
Source: F	FKA, 2022.	

Per AB 52, you have the right to consult on a proposed project prior to the release of a negative declaration, mitigated negative declaration, or environmental impact report. You have 30 calendar days from receipt of this letter to notify us in writing if you want to consult on this project.

Table 2
Non-Freeway Facing TCN Structure Locations

Sign ID	Map No.	Location
NFF-1	1	Northeast corner of Vermont Avenue and Sunset Boulevard
NFF-2	3	Spring Street Bridge, 326 feet North of Aurora Street
NFF-3	1	Northwest corner of Lankershim Boulevard and Chandler Boulevard
NFF-4	1	Northwest corner of Lankershim Boulevard and Universal Hollywood Drive
NFF-5	1	Southwest corner of Lankershim Boulevard and Universal Hollywood Drive
NFF-6	3	Southwest corner of 4th Street and Hill Street
NFF-7	2	Venice Boulevard, 240 feet West of Robertson Boulevard
NFF-8	3	Southeast corner of Alameda Street and Commercial Street
NFF-9	1	Northeast corner of Van Nuys Boulevard and Orange Line Busline
NFF-10	1	Southeast corner of Sepulveda Boulevard and Erwin Street
NFF-11	2	Southwest of Crenshaw Boulevard, 175 feet South of 67th Street
NFF-12	2	Southeast corner of Crenshaw Boulevard and Exposition Boulevard
NFF-13	3	Southeast corner of East Cesar Chavez Avenue and North Vignes Street
NFF-14	2	Pico Boulevard and Exposition Boulevard, South of rail
NFF-15	2	Pico Boulevard, 445 feet West of Sawtelle Boulevard
NFF-16	3	Southeast corner of South Central Avenue and East 1st Street
NFF-17	2	Century Boulevard, 152 feet West of Aviation Boulevard
NFF-18	2	Southwest Aviation Boulevard and South of Arbor Vitae Street
NFF-19	2	Northwest corner of Vermont Avenue and Beverly Boulevard
NFF-20	2	Southwest corner of Santa Monica Boulevard and Vermont Avenue
NFF-21	3	South of 4th Street 210 feet East of South Santa Fe Avenue
NFF-22	3	Northwest corner of East 7th Street and South Alameda Street
Source: F	KA, 2022.	

Please provide your contact information and mail your request to:

LA Metro

Attn: Shine Ling, Manager, Development Review Team

One Gateway Plaza, Mail Stop 22-9 Los Angeles, CA 90012-3745

Email: tcn@metro.net Phone: (213) 922-3410

Sincerely,

Shine Ling, AICP

Manager, Development Review Team

Attachments:

Figure 1: Regional Project Location Map—North
Figure 2: Regional Project Location Map—South
Figure 3: Regional Project Location Map—Downtown




Figure 1
Regional Project Location Map – North




Figure 2
Regional Project Location Map – South



Figure 3
Regional Project Location Map – Downtown

Native American Heritage Commission Tribal Consultation List Los Angeles County 6/21/2022

Barbareno/Ventureno Band of

Mission Indians

Julie Tumamait-Stenslie, Chairperson

365 North Poli Ave

Ojai, CA, 93023 Phone: (805) 646 - 6214 itumamait@hotmail.com Chumash

Chumash Council of Bakersfield

Julio Quair, Chairperson 729 Texas Street

Bakersfield, CA, 93307 Phone: (661) 322 - 0121 chumashtribe@sbcglobal.net Chumash

Coastal Band of the Chumash Nation

Mia Lopez, Chairperson P. O. Box 4464

Santa Barbara, CA, 93140 Phone: (805) 324 - 0135 cbcntribalchair@gmail.com Chumash

Coastal Band of the Chumash Nation

Gabe Frausto, Vice Chair P.O. Box 4464

Santa Barbara, CA, 93140 Phone: (805) 324 - 0135 cbcn22vicechair@gmail.com Chumash

Fernandeno Tataviam Band of Mission Indians

Jairo Avila, Tribal Historic and Cultural Preservation Officer 1019 Second Street, Suite 1

San Fernando, CA, 91340 Phone: (818) 837 - 0794 Fax: (818) 837-0796

jairo.avila@tataviam-nsn.us

Fernandeno Tataviam Band of Mission Indians

Rudy Ortega, Tribal President 1019 Second Street, Suite 1 San Fernando, CA, 91340

Phone: (818) 837 - 0794 Fax: (818) 837-0796 rortega@tataviam-nsn.us **Tataviam**

Tataviam

Gabrieleno Band of Mission Indians - Kizh Nation

Andrew Salas, Chairperson

P.O. Box 393

Covina, CA, 91723 Phone: (626) 926 - 4131 admin@gabrielenoindians.org

Gabrieleno/Tongva San Gabriel Band of Mission Indians

Anthony Morales, Chairperson

P.O. Box 693

San Gabriel, CA, 91778

Phone: (626) 483 - 3564 Fax: (626) 286-1262 GTTribalcouncil@aol.com

Gabrielino /Tongva Nation

Sandonne Goad, Chairperson

106 1/2 Judge John Aiso St.,

#231

Los Angeles, CA, 90012 Phone: (951) 807 - 0479 sgoad@gabrielino-tongva.com

Gabrielino Tongva Indians of California Tribal Council

Christina Conley, Tribal Consultant and Administrator

P.O. Box 941078 Simi Valley, CA, 93094

Phone: (626) 407 - 8761

christina.marsden@alumni.usc.ed

u

Gabrielino Tongva Indians of California Tribal Council

Robert Dorame, Chairperson

P.O. Box 490

Bellflower, CA, 90707 Phone: (562) 761 - 6417

Fax: (562) 761-6417 gtongva@gmail.com

Gabrielino-Tongva Tribe

Charles Alvarez,

23454 Vanowen Street West Hills, CA, 91307

Phone: (310) 403 - 6048 roadkingcharles@aol.com

Gabrielino

Gabrielino

Gabrieleno

Gabrieleno

Gabrielino

Gabrielino

This list is current only as of the date of this document. Distribution of this list does not relieve any person of statutory responsibility as defined in Section 7050.5 of the Health and Safety Code, Section 5097.94 of the Public Resources Code and section 5097.98 of the Public Resources Code.

This list is only applicable for consultation with Native American tribes under Public Resources Code Sections 21080.3.1 for the proposed Transportation Communication Network Project, Los Angeles County.

Native American Heritage Commission Tribal Consultation List Los Angeles County 6/21/2022

Juaneno Band of Mission Indians Acjachemen Nation -**Belardes**

Matias Belardes, Chairperson

32161 Avenida Los Amigos Juaneno

Chumash

Cahuilla

Chumash

San Juan Capisttrano, CA, 92675

Phone: (949) 293 - 8522 kaamalam@gmail.com

Northern Chumash Tribal Council

Violet Walker, Chairperson

P.O. Box 6533

Los Osos, CA, 93412 Phone: (760) 549 - 3532 violetsagewalker@gmail.com

San Fernando Band of Mission Indians

Donna Yocum, Chairperson

P.O. Box 221838 Kitanemuk Newhall, CA, 91322 Vanyume Phone: (503) 539 - 0933 Tataviam

Fax: (503) 574-3308 ddyocum@comcast.net

San Luis Obispo County Chumash Council

1030 Ritchie Road Chumash

Grover Beach, CA, 93433

Santa Rosa Band of Cahuilla Indians

Lovina Redner, Tribal Chair

P.O. Box 391820 Anza, CA, 92539

Phone: (951) 659 - 2700 Fax: (951) 659-2228 Isaul@santarosa-nsn.gov

Santa Ynez Band of Chumash Indians

Kenneth Kahn, Chairperson

P.O. Box 517 Santa Ynez, CA, 93460

Phone: (805) 688 - 7997 Fax: (805) 686-9578

kkahn@santaynezchumash.org

Soboba Band of Luiseno Indians

Isaiah Vivanco, Chairperson

P. O. Box 487

San Jacinto, CA, 92581 Phone: (951) 654 - 5544

Fax: (951) 654-4198 ivivanco@soboba-nsn.gov

Soboba Band of Luiseno Indians

Joseph Ontiveros, Cultural Resource Department

P.O. BOX 487 San Jacinto, CA, 92581

Phone: (951) 663 - 5279 Fax: (951) 654-4198

jontiveros@soboba-nsn.gov

Cahuilla Luiseno

Cahuilla Luiseno

This list is current only as of the date of this document. Distribution of this list does not relieve any person of statutory responsibility as defined in Section 7050.5 of the Health and Safety Code, Section 5097.94 of the Public Resources Code and section 5097.98 of the Public Resources Code.

This list is only applicable for consultation with Native American tribes under Public Resources Code Sections 21080.3.1 for the proposed Transportation Communication Network Project, Los Angeles County.



The following is the proof-of-delivery for tracking number: 776919971221

Delivery Information:

Status: Delivered To: Receptionist/Front Desk

Signed for by: M.MOSQUEDA Delivery Location: 1019 2ND ST

Service type: FedEx Standard Overnight

Special Handling: Deliver Weekday SAN FERNANDO, CA, 91340

Delivery date: May 23, 2022 12:17

Shipping Information:

Tracking number: 776919971221 **Ship Date:** May 20, 2022

Weight: 0.5 LB/0.23 KG

Recipient:

Rudy Ortega, Tribal President, Fernandeno Tataviam Band of Mission Indians 1019 Second St. Ste. #1 SAN FERNANDO, CA, US, 91340 Shipper:

Stephanie Eyestone Jones, Eyestone Environmental 2121 Rosecrans Ave Ste. 3355 El Segundo, CA, US, 90245

Reference Metro TCN/AB 52 Letters





The following is the proof-of-delivery for tracking number: 776920132811

Delivery Information:

Status: Delivered To: Receptionist/Front Desk

Signed for by: M.MOSQUEDA Delivery Location: 1019 2ND ST

Service type: FedEx Standard Overnight

Special Handling: Deliver Weekday SAN FERNANDO, CA, 91340

Delivery date: May 23, 2022 12:17

Shipping Information:

Tracking number: 776920132811 **Ship Date:** May 20, 2022

Weight: 0.5 LB/0.23 KG

Recipient:

Jairo Avila, TribalHistoric&Cultural, Fernandeno Tataviam Preservation Off. Band of Indians 1019 Second St. Ste. #1 SAN FERNANDO, CA, US, 91340 Shipper:

Stephanie Eyestone Jones, Eyestone Environmental 2121 Rosecrans Ave Ste. 3355 El Segundo, CA, US, 90245

Reference Metro TCN/AB 52 Letters





The following is the proof-of-delivery for tracking number: 776920195437

Delivery Information:

Delivered Status:

Signed for by: Signature not required

Service type: FedEx Standard Overnight

Special Handling: Deliver Weekday

LOS ANGELES, CA, 90012

Residence

106 1/2 JUDGE JOHN AISO S

Delivery date: May 23, 2022 13:24

Shipping Information:

Tracking number: Ship Date: 776920195437 May 20, 2022

> Weight: 0.5 LB/0.23 KG

Recipient:

Sandonne Goad, Chairperson, Gabrielino/Tongva Nation 106 1/2 Judge John Aiso St.,#231 LOS ANGELES, CA, US, 90012

Shipper:

Delivered To:

Delivery Location:

Stephanie Eyestone Jones, Eyestone Environmental 2121 Rosecrans Ave Ste. 3355

El Segundo, CA, US, 90245

Reference

Metro TCN/AB 52 Letters



The following is the proof-of-delivery for tracking number: 776920220372

Delivery Information:

Delivered Status:

Signed for by: Signature not required

Service type: FedEx Standard Overnight

Deliver Weekday; Residential Delivery Special Handling:

West Hills, CA, 92307

23454 VANOWEN ST

Residence

Delivery date: May 24, 2022 14:21

Shipping Information:

Tracking number: Ship Date: 776920220372 May 20, 2022

> Weight: 0.5 LB/0.23 KG

Recipient:

Charles Alvarez, Gabrielino-Tonga Tribe 23454 Vanowen Street West Hills, CA, US, 92307

Shipper:

Delivered To:

Delivery Location:

Stephanie Eyestone Jones, Eyestone Environmental 2121 Rosecrans Ave Ste. 3355

El Segundo, CA, US, 90245

Reference Metro TNC/AB 52 Letters



The following is the proof-of-delivery for tracking number: 777452781983

Delivery Information:

Delivered Status:

Signed for by: Signature not required

Service type: FedEx Standard Overnight

Deliver Weekday; Residential Delivery Special Handling:

OJAI, CA, 93023

Residence 365 N POLI ST

Delivery date: Jul 22, 2022 14:28

Shipping Information:

Tracking number: Ship Date: Jul 21, 2022 777452781983

> Weight: 0.5 LB/0.23 KG

Recipient:

Julie Tumamait-Stenslie, Chairperson, Barbareno/Ventureno Band of Mission Indians 365 N. Poli Ave. OJAI, CA, US, 93023

Shipper:

Stephanie Eyestone Jones, Eyestone Environmental 2121 Rosecrans Ave Ste. 3355

Delivered To:

Delivery Location:

El Segundo, CA, US, 90245

Reference Metro/ AB 52 Letter



Dear Customer,

The following is the proof-of-delivery for tracking number: 777452854353

Delivery Information:

Delivered Status:

Signed for by: Signature not required

Service type: FedEx Standard Overnight

Deliver Weekday; Residential Delivery Special Handling:

BAKERSFIELD, CA, 93307

Residence

729 TEXAS ST

Delivery date: Jul 22, 2022 10:55

Shipping Information:

Tracking number: Ship Date: Jul 21, 2022 777452854353

> Weight: 0.5 LB/0.23 KG

Recipient:

Julio Quair, Chairperson, Chumash Council of Bakersfield 729 Texas Street BAKERSFIELD, CA, US, 93307

Shipper:

Delivered To:

Delivery Location:

Stephanie Eyestone Jones, Eyestone Environmental 2121 Rosecrans Ave Ste. 3355

El Segundo, CA, US, 90245

Reference Metro/ AB 52 Letter

Residence



Dear Customer,

The following is the proof-of-delivery for tracking number: 777452941860

Delivery Information:

Delivered Status:

Signed for by: Signature not required

Service type: FedEx Standard Overnight

Deliver Weekday; Residential Delivery Special Handling:

SAN JUAN CAPISTRANO, CA, 92675

32161 AVENIDA LOS AMIGOS

Delivery date: Jul 22, 2022 14:44

Shipping Information:

Tracking number: Ship Date: 777452941860 Jul 21, 2022

> Weight: 0.5 LB/0.23 KG

Recipient:

Matias Belardes, Chairperson, Juaneno Band of Mission Indians Acjachemen Nation--Belardes 32161 Avenida Los Amigos SAN JUAN CAPISTRANO, CA, US, 92675

Shipper:

Delivered To:

Delivery Location:

Stephanie Eyestone Jones, Eyestone Environmental 2121 Rosecrans Ave Ste. 3355 El Segundo, CA, US, 90245

Reference Metro/ AB 52 Letter



Dear Customer,

The following is the proof-of-delivery for tracking number: 777453025042

Delivery Information:

Delivered Status:

Signed for by: Signature not required

Service type: FedEx Standard Overnight

Deliver Weekday; Residential Delivery Special Handling:

GROVER BEACH, CA, 93433

Residence 1030 RITCHIE RD

Delivery date: Jul 22, 2022 10:48

Shipping Information:

Tracking number: Ship Date: Jul 21, 2022 777453025042

> Weight: 0.5 LB/0.23 KG

Recipient:

San Luis Obispo County, San Luis Obispo County Chumash Council 1030 Ritchie Rd.

GROVER BEACH, CA, US, 93433

Shipper:

Delivered To:

Delivery Location:

Stephanie Eyestone Jones, Eyestone Environmental 2121 Rosecrans Ave Ste. 3355

El Segundo, CA, US, 90245

Reference Metro/ AB 52 Letter

FAQs >

Track Another Package +

Tracking Number: 70220410000177772841

Remove X

Your item could not be delivered on August 9, 2022 at 12:56 pm in LOS OSOS, CA 93402. It was held for the required number of days and is being returned to the sender.

USPS Tracking Plus[®] Available ✓

Unclaimed/Being Returned to Sender

August 9, 2022 at 12:56 pm LOS OSOS, CA 93402 Feedback

Get Updates ✓

Text & Email Updates



Tracking History



August 9, 2022, 12:56 pm

Unclaimed/Being Returned to Sender

LOS OSOS, CA 93402

Your item could not be delivered on August 9, 2022 at 12:56 pm in LOS OSOS, CA 93402. It was held for the required number of days and is being returned to the sender.

August 5, 2022

Reminder to pick up your item before August 6, 2022 LOS OSOS, CA 93412

July 23, 2022, 10:29 am

1 of 3

8/15/2022, 9:12 AM

Product Information	· · · · · · · · · · · · · · · · · · ·
USPS Tracking Plus®	<u> </u>
LAWNDALE, CA 90260	
July 21, 2022, 2:41 pm USPS in possession of item	
July 21, 2022, 9:03 pm Arrived at USPS Regional Origin Facility LOS ANGELES CA DISTRIBUTION CENTER	-
July 22, 2022 In Transit to Next Facility	
July 23, 2022, 1:04 am Arrived at USPS Regional Facility SANTA BARBARA CA DISTRIBUTION CENTER	
July 23, 2022, 10:28 am Arrived at Post Office LOS OSOS, CA 93402	
Available for Pickup LOS OSOS, CA 93412	

Can't find what you're looking for?

Go to our FAQs section to find answers to your tracking questions.

2 of 3 8/15/2022, 9:12 AM

FAQs >

Track Another Package +

Tracking Number: 70220410000177772858

Remove X

Your item has been delivered and is available at a PO Box at 11:38 am on July 26, 2022 in SAN JACINTO, CA 92583.

USPS Tracking Plus[®] Available ✓



July 26, 2022 at 11:38 am SAN JACINTO, CA 92583

Feedback

Get Updates ✓

Text & Email Updates



Tracking History



July 26, 2022, 11:38 am

Delivered, PO Box

SAN JACINTO, CA 92583

Your item has been delivered and is available at a PO Box at 11:38 am on July 26, 2022 in SAN JACINTO, CA 92583.

July 23, 2022, 8:02 am

Available for Pickup

SAN JACINTO, CA 92583

July 23, 2022, 7:40 am

Arrived at Post Office
SAN JACINTO, CA 92583

July 22, 2022, 8:04 am
Arrived at USPS Regional Facility
MORENO VALLEY CA DISTRIBUTION CENTER

July 21, 2022, 9:03 pm
Arrived at USPS Regional Origin Facility
LOS ANGELES CA DISTRIBUTION CENTER

July 21, 2022, 2:44 pm
USPS in possession of item
LAWNDALE, CA 90260

USPS Tracking Plus®

See Less ∧

Can't find what you're looking for?

Go to our FAQs section to find answers to your tracking questions.

FAQs

FAQs >

Track Another Package +

Tracking Number: 70220410000177772865

Remove X

Your item was picked up at the post office at 1:54 pm on August 8, 2022 in SIMI VALLEY, CA 93065.

USPS Tracking Plus[®] Available ✓

OVER INDICATE OF STREET O

August 8, 2022 at 1:54 pm SIMI VALLEY, CA 93065 Feedback

Get Updates ✓

Text & Email Updates

Tracking History



August 8, 2022, 1:54 pm

Delivered, Individual Picked Up at Post Office

SIMI VALLEY, CA 93065

Your item was picked up at the post office at 1:54 pm on August 8, 2022 in SIMI VALLEY, CA 93065.

August 5, 2022

Reminder to pick up your item before August 6, 2022 SIMI VALLEY, CA 93094

July 23, 2022, 11:19 am

Available for Pickup

Product Information	~
USPS Tracking Plus®	~
	r ee ab ack
LAWNDALE, CA 90260	¬ g
July 21, 2022, 2:40 pm USPS in possession of item	
July 21, 2022, 9:03 pm Arrived at USPS Regional Origin Facility LOS ANGELES CA DISTRIBUTION CENTER	
July 22, 2022, 4:08 pm Arrived at USPS Regional Facility SANTA BARBARA CA DISTRIBUTION CENTER	
July 23, 2022, 1:04 am Departed USPS Regional Facility SANTA BARBARA CA DISTRIBUTION CENTER	
SIMI VALLEY, CA 93065	

Can't find what you're looking for?

Go to our FAQs section to find answers to your tracking questions.

FAQs

FAQs >

Track Another Package +

Tracking Number: 70220410000177772872

Remove X

Your item was picked up at the post office at 4:10 pm on July 25, 2022 in SANTA YNEZ, CA 93460.

USPS Tracking Plus[®] Available ✓

Over State 1 Delivered, Individual Picked Up at Post Office

July 25, 2022 at 4:10 pm SANTA YNEZ, CA 93460 Feedback

Get Updates ✓

Text & Email Updates



Tracking History



July 25, 2022, 4:10 pm

Delivered, Individual Picked Up at Post Office

SANTA YNEZ, CA 93460

Your item was picked up at the post office at 4:10 pm on July 25, 2022 in SANTA YNEZ, CA 93460.

July 23, 2022, 7:43 am

Available for Pickup

SANTA YNEZ, CA 93460

July 23, 2022, 7:31 am

Arrived at Post Office

SANTA YNEZ, CA 93460	
July 23, 2022, 12:56 am Arrived at USPS Regional Facility SANTA BARBARA CA DISTRIBUTION CENTER	
July 22, 2022 In Transit to Next Facility	
July 21, 2022, 9:03 pm Arrived at USPS Regional Origin Facility LOS ANGELES CA DISTRIBUTION CENTER	
July 21, 2022, 2:43 pm USPS in possession of item LAWNDALE, CA 90260	- de
USPS Tracking Plus®	× 5
Product Information	~

Can't find what you're looking for?

Go to our FAQs section to find answers to your tracking questions.

FAQs

FAQs >

Track Another Package +

Tracking Number: 70220410000177772889

Remove X

Your package will arrive later than expected, but is still on its way. It is currently in transit to the next facility.

USPS Tracking Plus[®] Available ✓

In Transit, Arriving Late

August 13, 2022

=eedback

Get Updates ✓

Text & Email Updates



Tracking History



August 13, 2022

In Transit, Arriving Late

Your package will arrive later than expected, but is still on its way. It is currently in transit to the next facility.

August 10, 2022, 10:15 am

Departed USPS Regional Origin Facility
LOS ANGELES CA DISTRIBUTION CENTER

August 5, 2022, 5:33 pm

Arrived at USPS Regional Origin Facility LOS ANGELES CA DISTRIBUTION CENTER

1 of 3 8/15/2022, 9:11 AM

Reminder to pick up your item before August 6, 2022 SANTA BARBARA, CA 93140

August 2, 2022, 9:16 am

Arrived at USPS Facility PASADENA, CA 91109

August 1, 2022, 9:33 am

Unclaimed/Being Returned to Sender SANTA BARBARA, CA 93103

July 23, 2022, 11:17 am

Available for Pickup SANTA BARBARA, CA 93103

July 23, 2022, 12:56 am

Arrived at USPS Regional Facility SANTA BARBARA CA DISTRIBUTION CENTER

July 21, 2022, 9:03 pm

Arrived at USPS Regional Origin Facility LOS ANGELES CA DISTRIBUTION CENTER

July 21, 2022, 2:41 pm

USPS in possession of item LAWNDALE, CA 90260

USPS Tracking Plus®

Product Information

See Less ∧

8/15/2022, 9:11 AM

FAQs >

Track Another Package +

Tracking Number: 70220410000177772896

Remove X

Your item has been delivered and is available at a PO Box at 8:57 am on July 23, 2022 in ANZA, CA 92539.

USPS Tracking Plus[®] Available ✓



July 23, 2022 at 8:57 am ANZA, CA 92539

Feedback

Get Updates ✓

Text & Email Updates

Tracking History



July 23, 2022, 8:57 am

Delivered, PO Box

ANZA, CA 92539

Your item has been delivered and is available at a PO Box at 8:57 am on July 23, 2022 in ANZA, CA 92539.

July 23, 2022, 8:54 am

Arrived at Post Office

ANZA, CA 92539

July 22, 2022

See Less ∧	
Product Information	~
USPS Tracking Plus®	~
July 21, 2022, 2:42 pm USPS in possession of item LAWNDALE, CA 90260	
July 21, 2022, 9:03 pm Arrived at USPS Regional Origin Facility LOS ANGELES CA DISTRIBUTION CENTER	
Arrived at USPS Regional Origin Facility	
In Transit to Next Facility	

Can't find what you're looking for?

Go to our FAQs section to find answers to your tracking questions.

FAQs

FAQs >

Track Another Package +

Tracking Number: 70220410000177772902

Remove X

Your package will arrive later than expected, but is still on its way. It is currently in transit to the next facility.

USPS Tracking Plus[®] Available ✓

In Transit, Arriving Late

August 13, 2022

=eedback

Get Updates ✓

Text & Email Updates



Tracking History



August 13, 2022

In Transit, Arriving Late

Your package will arrive later than expected, but is still on its way. It is currently in transit to the next facility.

August 12, 2022, 12:15 am

Departed USPS Regional Origin Facility
LOS ANGELES CA DISTRIBUTION CENTER

August 11, 2022, 11:07 am

Arrived at USPS Regional Origin Facility LOS ANGELES CA DISTRIBUTION CENTER

1 of 3 8/15/2022, 9:09 AM

August 5, 2022

Reminder to pick up your item before August 6, 2022 SANTA BARBARA, CA 93140

August 2, 2022, 9:16 am

Arrived at USPS Facility PASADENA, CA 91109

August 1, 2022, 9:33 am

Unclaimed/Being Returned to Sender SANTA BARBARA, CA 93103

July 23, 2022, 11:17 am

Available for Pickup SANTA BARBARA, CA 93103

July 23, 2022, 12:48 am

Departed USPS Regional Facility
SANTA BARBARA CA DISTRIBUTION CENTER

July 22, 2022, 11:10 pm

Arrived at USPS Regional Facility
SANTA BARBARA CA DISTRIBUTION CENTER

July 21, 2022, 9:03 pm

Arrived at USPS Regional Origin Facility LOS ANGELES CA DISTRIBUTION CENTER

July 21, 2022, 2:38 pm

USPS in possession of item LAWNDALE, CA 90260

USPS Tracking Plus®



2 of 3 8/15/2022, 9:09 AM

FAQs >

Track Another Package +

Tracking Number: 70210950000043250989

Remove X

Your item has been delivered and is available at a PO Box at 10:46 am on May 23, 2022 in COVINA, CA 91723.

USPS Tracking Plus[®] Available ✓



May 23, 2022 at 10:46 am COVINA, CA 91723

Feedback

Get Updates ✓

Text & Email Updates

V

Tracking History



May 23, 2022, 10:46 am

Delivered, PO Box

COVINA, CA 91723

Your item has been delivered and is available at a PO Box at 10:46 am on May 23, 2022 in COVINA, CA 91723.

May 22, 2022

In Transit to Next Facility

May 21, 2022, 8:05 pm

Departed USPS Regional Facility

May 21, 2022, 3:55 am Arrived at USPS Regional Facility SANTA ANA CA DISTRIBUTION CENTER May 20, 2022, 9:06 pm Arrived at USPS Regional Origin Facility LOS ANGELES CA DISTRIBUTION CENTER May 20, 2022, 1:31 pm USPS in possession of item LAWNDALE, CA 90260 USPS Tracking Plus®

See Less ^

Can't find what you're looking for?

Go to our FAQs section to find answers to your tracking questions.

FAQs

2 of 2 7/25/2022, 10:08 AM

FAQs >

Track Another Package +

Tracking Number: 70210950000043250996

Remove X

Your item was picked up at the post office at 9:45 am on May 23, 2022 in SAN GABRIEL, CA 91778.

USPS Tracking Plus[®] Available ✓

⊘ Delivered, Individual Picked Up at Post Office

May 23, 2022 at 9:45 am SAN GABRIEL, CA 91778 Feedback

Get Updates ✓

Text & Email Updates



Tracking History



May 23, 2022, 9:45 am

Delivered, Individual Picked Up at Post Office

SAN GABRIEL, CA 91778

Your item was picked up at the post office at 9:45 am on May 23, 2022 in SAN GABRIEL, CA 91778.

May 23, 2022, 7:43 am

Available for Pickup

SAN GABRIEL, CA 91778

May 23, 2022, 7:26 am

Arrived at Post Office

1 of 2

7/25/2022, 10:09 AM

\
_

Can't find what you're looking for?

Go to our FAQs section to find answers to your tracking questions.

FAQs

2 of 2 7/25/2022, 10:09 AM

FAQs >

Track Another Package +

Tracking Number: 70210950000043251009

Remove X

Your item was picked up at the post office at 11:25 am on May 23, 2022 in SAN JACINTO, CA 92583.

USPS Tracking Plus[®] Available ✓

⊘ Delivered, Individual Picked Up at Post Office

May 23, 2022 at 11:25 am SAN JACINTO, CA 92583

Feedback

Get Updates ✓

Text & Email Updates

Tracking History



May 23, 2022, 11:25 am

Delivered, Individual Picked Up at Post Office SAN JACINTO, CA 92583

Your item was picked up at the post office at 11:25 am on May 23, 2022 in SAN JACINTO, CA 92583.

May 23, 2022, 8:58 am

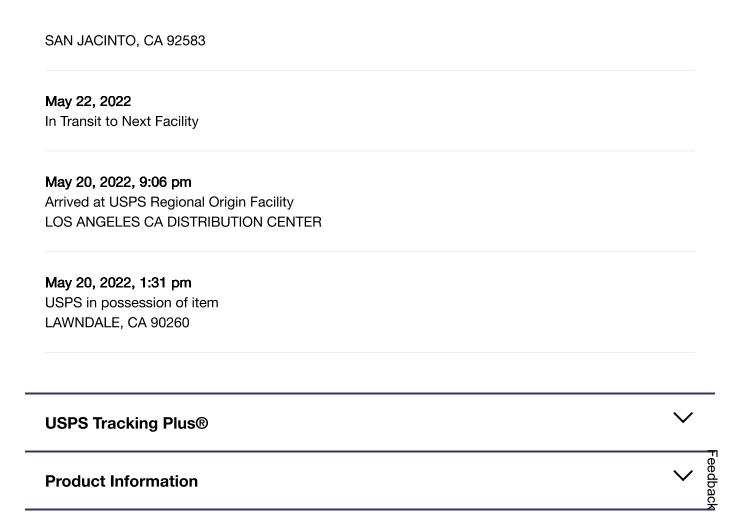
Available for Pickup SAN JACINTO, CA 92583

May 23, 2022, 8:21 am

Arrived at Post Office

1 of 2

7/25/2022, 10:04 AM



Can't find what you're looking for?

Go to our FAQs section to find answers to your tracking questions.

FAQs

2 of 2 7/25/2022, 10:04 AM

FAQs >

Track Another Package +

Tracking Number: 70210950000043251016

Remove X

Your item was picked up at the post office at 11:56 am on May 25, 2022 in BELLFLOWER, CA 90706.

USPS Tracking Plus[®] Available ✓

OVER INDICATE OF STREET O

May 25, 2022 at 11:56 am BELLFLOWER, CA 90706

Feedback

Get Updates ✓

Text & Email Updates

Tracking History



May 25, 2022, 11:56 am

Delivered, Individual Picked Up at Post Office

BELLFLOWER, CA 90706

Your item was picked up at the post office at 11:56 am on May 25, 2022 in BELLFLOWER, CA 90706.

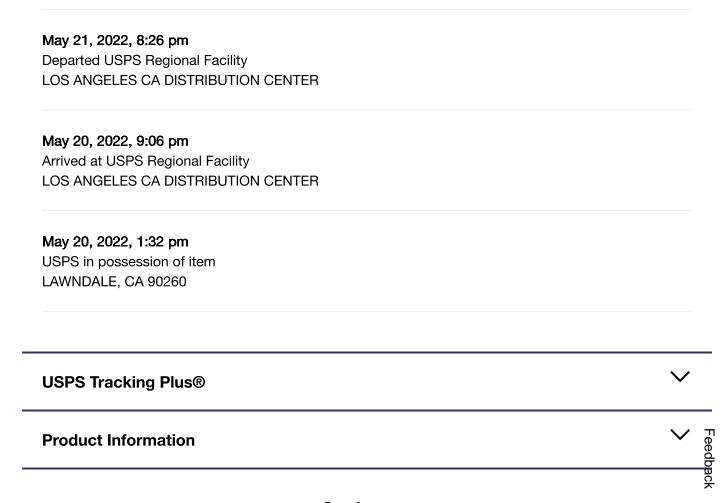
May 23, 2022, 10:59 am

Available for Pickup BELLFLOWER, CA 90707

May 22, 2022

In Transit to Next Facility

1 of 2 7/25/2022, 10:07 AM



Can't find what you're looking for?

Go to our FAQs section to find answers to your tracking questions.

FAQs

2 of 2 7/25/2022, 10:07 AM

FAQs >

Track Another Package +

Tracking Number: 70210950000043251023

Remove X

Your item was picked up at the post office at 2:41 pm on May 26, 2022 in NEWHALL, CA 91321.

USPS Tracking Plus[®] Available ✓

⊘ Delivered, Individual Picked Up at Post Office

May 26, 2022 at 2:41 pm NEWHALL, CA 91321

Get Updates ✓

-eedback

Text & Email Updates

Tracking History

 \wedge

1 of 3 7/25/2022, 10:10 AM

Delivered, Individual Picked Up at Post Office

NEWHALL, CA 91321

Your item was picked up at the post office at 2:41 pm on May 26, 2022 in NEWHALL, CA 91321.

May 24, 2022, 11:17 am

Available for Pickup NEWHALL, CA 91322

May 23, 2022

In Transit to Next Facility

May 22, 2022, 1:11 pm

Departed USPS Regional Facility
SANTA CLARITA CA DISTRIBUTION CENTER

May 21, 2022, 4:20 pm

Arrived at USPS Regional Facility
SANTA CLARITA CA DISTRIBUTION CENTER

May 20, 2022, 9:06 pm

Arrived at USPS Regional Origin Facility LOS ANGELES CA DISTRIBUTION CENTER

May 20, 2022, 1:33 pm

USPS in possession of item LAWNDALE, CA 90260

USPS Tracking Plus®

Product Information

See Less ∧

2 of 3 7/25/2022, 10:10 AM

Feedback

FAQs >

Track Another Package +

Tracking Number: 70210950000043251030

Remove X

Your item was picked up at the post office at 9:53 am on May 25, 2022 in THERMAL, CA 92274.

USPS Tracking Plus[®] Available ✓

⊘ Delivered, Individual Picked Up at Post Office

May 25, 2022 at 9:53 am THERMAL, CA 92274

Get Updates ✓

eedback

Text & Email Updates



Tracking History



May 25, 2022, 9:53 am

Delivered, Individual Picked Up at Post Office

THERMAL, CA 92274

Your item was picked up at the post office at 9:53 am on May 25, 2022 in THERMAL, CA 92274.

May 23, 2022, 3:21 pm

Available for Pickup

THERMAL, CA 92274

May 23, 2022, 3:16 pm

Arrived at Post Office

THERMAL, CA 92274

1 of 2

7/25/2022, 10:05 AM

May 22, 2022, 7:07 pm Departed USPS Regional Facility MORENO VALLEY CA DISTRIBUTION CENTER	
May 22, 2022 In Transit to Next Facility	
May 21, 2022, 12:45 pm Arrived at USPS Regional Facility MORENO VALLEY CA DISTRIBUTION CENTER	
May 20, 2022, 9:06 pm Arrived at USPS Regional Origin Facility LOS ANGELES CA DISTRIBUTION CENTER	
May 20, 2022, 1:33 pm USPS in possession of item LAWNDALE, CA 90260	reedback
USPS Tracking Plus®	~
Product Information	~

Can't find what you're looking for?

Go to our FAQs section to find answers to your tracking questions.

FAQs