Regional Connector Transit Corridor Draft Environmental Impact Statement/ Draft Environmental Impact Report

APPENDIX AA

PARKLANDS AND OTHER COMMUNITY FACILITIES

State Clearinghouse Number: 2009031043

Regional Connector Transit Corridor Parklands and Other Community Facilities Technical Memorandum And Section 4(f) Evaluation

March 15, 2010

Prepared for

Los Angeles County Metropolitan Transportation Authority

One Gateway Plaza Los Angeles, CA 90012

State Clearinghouse Number: 2009031043

This technical memorandum was prepared by:

CDM

523 West Sixth Street Suite 400 Los Angeles, CA 90014

TABLE OF CONTENTS

1.0 Summary	1
2.0 Introduction	3
3.0 Methodology for Impact Evaluation	5
3.1 Regulatory Framework	
3.1.1 Federal	
3.1.1.1 Parklands and Schools	5
3.1.1.2 Fire Services	
3.1.2 State	(
3.1.2.1 Fire Services	<i>6</i>
3.1.2.2 Educational Facilities:	6
3.1.3 Local	(
3.1.3.1 Los Angeles County	<i>6</i>
3.1.3.2 City of Los Angeles	7
3.2 Standards of Significance	<u>9</u>
3.2.1 NEPA and Section 4(f)	9
3.2.2 CEQA	
3.3. Methodology	
3.4 Section 4(f) Evaluation Methodology	12
4.0 Affected Environment	13
4.1 Existing Parks and Community Facilities Context	13
4.1.1 Los Angeles County	13
4.1.2 City of Los Angeles	
4.1.2.1 Central City Community Plan Area	
4.1.2.2 Central City North Community Plan Area	
4.2 Existing Parklands and Community Facilities	
5.0 Impacts	47
5.1 Parklands and Recreational Resources	47
5.1.1 No Build Alternative	
5.1.2 TSM Alternative	
5.1.3 At-Grade Emphasis LRT Alternative	
5.1.3.1 Acquisition	
5.1.3.2 Access	
5.1.3.3 Parking	
5.1.4 Underground Emphasis LRT Alternative	
5.1.4.1 Acquisition	
5.1.4.2 Access	

5.1.4.3 Parking	59
5.1.4.4 Design Options	
5.1.5 Fully Underground LRT Alternative – Little Tokyo Variation 1 and Fully	
Underground LRT Alternative – Little Tokyo Variation 2	60
5.1.5.1 Acquisition	
5.1.5.2 Access	64
5.1.5.3 Parking	65
5.2 Public Services and Religious Facilities	65
5.2.1 No Build Alternative	65
5.2.2 TSM Alternative	66
5.2.3 At-Grade Emphasis LRT Alternative	66
5.2.3.1 Acquisition	66
5.2.3.2 Access	72
5.2.3.3 Parking	73
5.2.4 Underground Emphasis LRT Alternative	74
5.2.4.1 Acquisition	74
5.2.4.2 Access	80
5.2.4.3 Parking	
5.2.4.4 Design Options	82
5.2.5 Fully Underground LRT Alternative – Little Tokyo Variation 1 and Fully	
Underground LRT Alternative – Little Tokyo Variation 2	
5.2.5.1 Acquisition	
5.2.5.2 Access	
5.2.5.3 Parking	
5.3 Educational Facilities	
5.3.1 No Build Alternative	
5.3.2 TSM Alternative	
5.3.3 At-Grade Emphasis LRT Alternative	
5.3.3.1 Acquisition	
5.3.3.2 Access	
5.3.3.3 Parking	
5.3.4 Underground Emphasis LRT Alternative	
5.3.4.1 Acquisition	
5.3.4.2 Access	
5.3.4.3 Parking	
5.3.4.4 Design Options	102
5.3.5 Fully Underground LRT Alternative – Little Tokyo Variation 1 and Fully	
Underground LRT Alternative – Little Tokyo Variation 2	
5.3.5.1 Acquisition	
5.3.5.2 Access	
5.3.5.3 Parking	108



6.0 Potential Mitigation Measures	109
7.0 Conclusions	111
7.1 Parklands and Recreational Resources	111
7.1.1 No Build Alternative	
7.1.1.1 NEPA Findings	
7.1.1.2 CEQA Determinations	
7.1.2 TSM Alternative	
7.1.2.1 Section 4(f) and NEPA Findings	
7.1.2.2 CEQA Determinations	
7.1.3 At-Grade Emphasis LRT Alternative	
7.1.3.1 Section 4(f) and NEPA Findings	
7.1.3.2 CEQA Determinations	
7.1.4 Underground Emphasis LRT Alternative	
7.1.4.1 Section 4(f) and NEPA Findings	
7.1.4.2 CEQA Determinations	
7.1.4.3 Design Options	
7.1.5 Fully Underground LRT Alternative – Little Tokyo Variation 1 and Fully	
Underground LRT Alternative – Little Tokyo Variation 2	114
7.1.5.1 Section 4(f) and NEPA Findings	
7.1.5.2 CEQA Determinations	
7.2 Public Services and Religious Facilities	114
7.2.1 No Build Alternative	114
7.2.1.1 NEPA Findings	114
7.2.1.2 CEQA Determinations	115
7.2.2 TSM Alternative	115
7.2.2.1 NEPA Findings	115
7.2.2.2 CEQA Determinations	115
7.2.3 At-Grade Emphasis LRT Alternative	115
7.2.3.1 NEPA Findings	115
7.2.3.2 CEQA Determinations	
7.2.4 Underground Emphasis LRT Alternative	116
7.2.4.1 NEPA Findings	116
7.2.4.2 CEQA Determinations	116
7.2.4.3 Design Options	117
7.2.5 Fully Underground LRT Alternative – Little Tokyo Variation 1 and Fully	
Underground LRT Alternative – Little Tokyo Variation 2	
7.2.5.1 NEPA Findings	
7.2.5.2 CEQA Determinations	
7.3 Educational Facilities	
7.3.1 No Build Alternative	118

7.3.1.1 NEPA Findings	
7.3.1.2 CEQA Determinations	
7.3.2 TSM Alternative	
7.3.2.1 Section 4(f) and NEPA Findings	
7.3.2.2 CEQA Determinations	
7.3.3 At-Grade Emphasis LRT Alternative	
7.3.3.1 Section 4(f) and NEPA Findings	
7.3.4 Underground Emphasis LRT Alternative	
7.3.4.1 Section 4(f) and NEPA Findings	
7.3.4.2 CEQA Determinations	
7.3.4.3 Design Options	
7.3.5 Fully Underground LRT Alternative – Little Tokyo Variation 1 and Fully	
Underground LRT Alternative – Little Tokyo Variation 2	119
7.3.5.1 Section 4(f) and NEPA Findings	
7.3.5.2 CEQA Determinations	119
8.0 References Cited	121
Tables 4-1. Summary of the Parklands and Community Facilities Located Within 0.25 M the Project Alternatives	
the Project Alternatives	1 /
4-2. Parklands and Recreational Resources Within 0.25 Miles of the Project Alternatives	23
4-3. Public Services and Religious Facilities Within 0.25 Miles of the Project Alternatives	28
4-4. Educational Facilities Within 0.25 Miles of the Project Alternatives	39
5-1. Parklands and Recreational Resources Within 0.25 Miles of the Proposed At Grade Emphasis LRT Alternative	
5-2. Parklands and Recreational Resources Within 0.25 Miles of the Proposed Underground Emphasis LRT Alternative	55
5-3. Parklands and Recreational Resources Within 0.25 Miles of the Proposed Fu Underground LRT Alternative – Little Tokyo Variation 1 and Fully Undergr LRT Alternative – Little Tokyo Variation 2	ound

	. Public Services and Religious Facilities Within 0.25 Miles of the Proposed At- Grade Emphasis LRT Alternative67
5-5	. Public Services and Religious Facilities Within 0.25 Miles of the Proposed Underground Emphasis LRT Alternative
5-6	5. Public Services and Religious Facilities Within 0.25 Miles of the Proposed Fully Underground LRT Alternative – Little Tokyo Variation 1 and Fully Underground LRT Alternative – Little Tokyo Variation 2
5-7	7. Educational Facilities Within 0.25 Miles of the Proposed At-Grade Emphasis LRT Alternative91
5-8	Educational Facilities Within 0.25 Miles of the Proposed Underground Emphasis LRT Alternative96
5-9	Educational Facilities Within 0.25 Miles of the Proposed Fully Underground LRT Alternative – Little Tokyo Variation 1 and Fully Underground LRT Alternative – Little Tokyo Variation 2
Figures:	
Ū	. Parklands and Recreational Resources – TSM Alternative19
4-	. Parklands and Recreational Resources – TSM Alternative
4- ⁻	
4- ²	Parklands and Recreational Resources – At-Grade Emphasis LRT Alternative20 Parklands and Recreational Resources – Underground Emphasis LRT Alternative
4-7 4-3 4-4	Parklands and Recreational Resources – At-Grade Emphasis LRT Alternative20 Parklands and Recreational Resources – Underground Emphasis LRT Alternative
4-7 4-3 4-4	Parklands and Recreational Resources – At-Grade Emphasis LRT Alternative20 Parklands and Recreational Resources – Underground Emphasis LRT Alternative

4-8. ∣	– Public Services and Religious Facilities – Fully Underground LRT Alternative - Little Tokyo Variation 1 and Fully Underground LRT Alternative – Little Toky	
	Variation 2	.38
4-9.	Educational Facilities – TSM Alternative	.43
4-10.	Educational Facilities – At-Grade Emphasis LRT Alternative	.44
4-11.	Educational Facilities – Underground Emphasis LRT Alternative	.45
4-12.	Educational Facilities – Fully Underground LRT Alternative – Little Tokyo Variation 1 and Fully Underground LRT Alternative – Little Tokyo Variation	

ACRONYMS

ALRT At-Grade Emphasis

CALTRANS California Department of Transportation

CBC California Building Code

CCR California Code of Regulations

CEQA California Environmental Quality Act

FIDM Fashion Institute of Design and Merchandising

FLRT Fully Underground LRT Alternative

FTA Federal Transit Administration

LACFD Los Angeles County Fire Department

LACSD Los Angeles County Sheriff's Department

LADOT Los Angeles Department of Transportation

LAFD Los Angeles Fire Department

LAPD Los Angeles Police Department

LAUSD Los Angeles Unified School District

LRT Light Rail Transit

LTSM TSM Lower Grand Shuttle Bus

Metro Los Angeles County Metropolitan Transportation Authority

(LACMTA)

MOCA Museum of Contemporary Art

MONA Museum of Neon Art

NEPA National Environmental Policy Act

SAFETEA-LU Safe, Accountable, Flexible, Efficient Transportation Equity Act – A

Legacy for Users

TPS Transport Priority System

TSM Transportation Management System

UFC Uniform Fire Code

ULRT Underground Emphasis

USC United States Code

USDOT US Department of Transportation

UTSM TSM Upper Grand Shuttle Bus

1.0 SUMMARY

This technical memorandum analyzes whether construction and operation of the proposed Regional Connector Transit Corridor project would result in potential adverse (National Environmental Policy Act [NEPA]) and significant (California Environmental Quality Act [CEQA]) short-term, long-term, and cumulative impacts on local parklands and community facilities. The analysis addresses potential direct and indirect impacts based on proposed acquisitions and potential effects on access.

Existing parklands and community facilities are located within 0.25 miles of the proposed Regional Connector Transit Corridor project alignments, stations, and construction sites. After cataloging the parklands and community facilities in close proximity to the proposed project, including those facilities found to be potential Section 4(f) resources, it was determined that the impacts to these facilities are less than significant (not adverse) for all alternatives and no mitigation is required.

2.0 INTRODUCTION

Transit improvements typically can enhance accessibility to parklands and community facilities, particularly for those individuals who are transit dependent. However, physical features associated with construction and operation of the transit improvements can also have direct and indirect adverse effects by acquisition of physical property, disruption to parkland users and other community facilities and their associated services, and changes to roadways and public right-of-ways that reduce pedestrian or vehicular access to facilities.

This technical memorandum identifies existing and potentially affected parklands and community facilities along and/or within 0.25 miles of either side of proposed project alignments, stations, and sites associated with construction activities. Parklands include public parks and outdoor recreational facilities, but do not include private plazas or private building-related open space. Community facilities include police and fire services, libraries, educational facilities (including day cares), churches, cemeteries, hospitals, and convalescent homes.

3.0 METHODOLOGY FOR IMPACT EVALUATION

3.1 Regulatory Framework

The following sections describe the regulatory framework used to guide parkland and community facility development by applicable jurisdictions in the project area, as well as determine adverse and significant impacts.

3.1.1 Federal

3.1.1.1 Parklands and Schools

Section 4(f) of the United States Department of Transportation (USDOT) Act of 1966 (recodified as amended at 49 United States Code [USC] Section 303) affords special protection to public recreational lands and facilities, including local parks and school facilities, that are open and available to the general public for recreational purposes, significant cultural resources, and natural wildlife refuges. Federally funded transportation improvement projects are prohibited from encroachment (direct impacts, constructive use, or a taking) on Section 4(f) lands unless it can be demonstrated that no other alternative exists. Parks and recreational Section 4(f) lands within or adjacent to the proposed corridor are discussed in Section 4. The Historic, Archaeological and Paleontological Resources Technical Memorandum discusses Section 4(f) as it relates to historical resources.

Since 1966, Section 4(f) has undergone several changes. In August 2005, Section 6009(a) of the Safe, Accountable, Flexible, Efficient Transportation Act – A Legacy for Users (SAFETEA-LU) made the first substantive revision to Section 4(f) since the 1966 USDOT Act. Section 6009, which amended existing Section 4(f) legislation at both Title 49 USC Section 303 and Title 23 USC Section 138, simplified the process and approval of projects that would have only *de minimis* impacts on lands impacted by Section 4(f). Under the new provisions, once the Federal Transit Administration (FTA) determines that a transportation use of Section 4(f) property results in a *de minimis* impact, analysis of avoidance alternatives is not required and the Section 4(f) evaluation process is complete.

3.1.1.2 Fire Services

The Uniform Fire Code (UFC) contains regulations relating to building construction and maintenance and the use of their premises. Topics addressed in the UFC include fire department access, fire hydrants, automatic sprinkler systems, fire alarm systems, fire and explosion hazards safety, and hazardous materials storage and use. The regulations also include provisions intended to protect and assist fire responders, industrial processes, and many other general and specialized fire safety requirements for new and existing buildings and their premises. The UFC contains specialized technical regulations related to fire and human safety.

3.1.2 State

3.1.2.1 Fire Services

California Code of Regulations (CCR) Title 24 of the California Building Code (CBC) is a compilation of building standards. State fire regulations are set forth in Section 13000 et seq. of the California Health and Safety Code and include regulations for building standards (as also set forth in the CBC), fire protection and notification systems, fire protection devices such as extinguishers and smoke alarms, high-rise building and childcare facility standards, and fire suppression training. If there is no local fire authority and in state-owned and state-occupied facilities, the California State Fire Marshall has full enforcement jurisdiction of state fire regulations.

3.1.2.2 Educational Facilities:

Each of the state school districts is subject to the regulations of the California Education Code (CEC) and the governance of the California State Board of Education, relative to funding, school curriculum, operations, and facilities (including location considerations).

3.1.3 Local

Parklands, public services (i.e., police and fire protection), libraries, and other community facilities (i.e., educational facilities) are generally regulated by local agencies. Therefore, these components and implementation of the proposed project alternatives would be regulated primarily by agencies and policies of Los Angeles County and the City of Los Angeles.

In addition, public schools within 0.25 miles of either side of the proposed project alignments, stations, and maintenance and operations facility sites are within the Los Angeles Unified School District (LAUSD), which has its own policies and procedures. Specific policies pertaining to other community facilities are implemented through land use and zoning, and are described in more detail in the Land Use and Development Technical Memorandum.

The following sections summarize many of the applicable local policies, listed by jurisdiction:

3.1.3.1 Los Angeles County

Parklands and community facilities are subject to the guidelines set forth in the Los Angeles County General Plan. The County's General Plan has policies that affect park and recreation facilities and police and fire services in the project area, including the following:

- Parks and Recreation: Policy C/OS 1.1 promotes acquisition and preservation of open space areas throughout the County.
- Police Services: Policy PS 8.1 promotes phased development, whereby land use proposals are developed in conjunction with approved law enforcement capabilities.

• Fire Services: The Los Angeles County Fire Code and General Plan establish standards, policies, and goals for fire suppression facilities within the County. In addition, the County's General Plan includes policies (such as Policy PS 7.1) that promote phased development, whereby land use proposals are developed in conjunction with approved fire protection capabilities.

3.1.3.2 City of Los Angeles

Citywide Level

Parks and Recreation: Recreational planning is accomplished through various land use plans, including the City of Los Angeles General Plan and various community plans, specific plans, and recreational use plans developed by the City of Los Angeles Department of Recreation and Parks.

According to the City of Los Angeles Public Recreation Plan, a satisfactory recreation system must measure up to accepted standards in three respects. The first standard is sufficient land area must be set aside for recreation; the second is recreation areas must be properly distributed in residential areas throughout the City; and third, facilities must meet different recreation needs, including both active and passive recreation and provisions for every age (City of Los Angeles 1980).

Police Services: While there are no specific local or regional plans that address police services, the City's General Plan framework and specific community plans contain policies and objectives that ensure adequate police service infrastructure for the Los Angeles Police Department (LAPD).

Fire Services: The City of Los Angeles both surrounds and adjoins other cities, counties, and state and federally controlled lands; therefore, it has joined a variety of mutual aid agreements with other jurisdictions for the cooperative response and management of fires and other emergency incidents. The Los Angeles Fire Department (LAFD) participates in automatic response agreements with the County. The City's General Plan and Fire Code (part of the City's municipal code) contain the goals, objectives, and policies related to fire prevention and suppression services.

Community Level

The project area crosses two designated City of Los Angeles communities: Central City and Central City North. Both of these communities have community plans that contain applicable policies regarding existing parklands and community facilities. These policies are discussed in the following sections.

Central City Community Plan

Central City is a community within the City of Los Angeles located south of Sunset Boulevard/Cesar Chavez Avenue, north of the Santa Monica Freeway (I-10), east of the Harbor Freeway (I-110), and west of Alameda Street. The following paragraphs summarize applicable Central City Community Plan policies, listed by community facility type.

Parks and Recreation: Policy 4-1.1 seeks to expand the range of potential open space resources at the neighborhood and community levels. Policy 4-2.1 fosters physical and visual links between open spaces and public spaces in downtown Los Angeles with the implementation of the Civic Center Shared Facilities and Enhancement Plan and Metro's Angel's Walk Pedestrian Master Plan. Increased use of existing parks and recreational spaces is encouraged with Policy 4-3.1. Policy 4-4.1 supports improvement of Central City's pedestrian environment in recognition of its important role in the efficiency of the downtown's transportation and circulation systems. This policy also promotes improvement of the quality of life for its residents, workers and visitors.

Police Services: Policy 5-1.1 requires consultation with the LAPD during review of development projects and land use changes to determine law enforcement needs and requirements. This policy also requires decision-makers for proposed projects to include findings relevant to impacts to police service demand

Fire Services: Policy 6-1.1 requires coordination with the LAFD during review of significant development projects to determine the impacts on fire service demand. This policy requires decision-makers for proposed development projects to include findings regarding potential impacts to fire service demand and encourages continued consultation with the LAFD.

Libraries: Policy 8-1.1 encourages flexibility in locating libraries in mixed-use projects, pedestrian-oriented areas, transit-oriented districts, and similar areas.

Educational Facilities: Policy 7-1.1 encourages the location and design of school locations to be compatible with the surrounding neighborhood and to use schools to create a logical buffer between different land uses. It also requires that decision-makers be involved in review of proposed schools and adopt findings that support the application of this objective. Policy 7-1.2 encourages changes to the planning and building code to allow reuse of existing buildings for educational purposes.

Central City North Community Plan

Central City North is a community within the City of Los Angeles adjacent to downtown Los Angeles. The community is bounded by the Los Angeles River on the east; the City of Vernon to the south; Alameda Street, Cesar Chavez Avenue, Sunset Boulevard, and Marview Avenue to the west; and Stadium Way, Lilac Terrace, and North Broadway to the north. The following

paragraphs summarize applicable Central City North Community Plan policies, listed by community facility type:

Parks and Recreation: Policy 4-1.1 seeks to protect and preserve recreational facilities and park space by designating city recreation and park facilities as open space. Policy 5-1.1 encourages retention of passive and visual open space to provide a balance to the urban development of the Plan area. Policy 5-2.1 promotes accessibility, security, and safety of park users, especially families with children and senior citizens, by park design, construction, and maintenance methods.

Police Services: Policy 8-1.1 requires consultation with the LAPD during review of significant development projects to determine potential impacts on police service demand. Decision-makers are required to include findings considering potential impacts of a proposed project on police service demands.

Fire Services: Policy 9-1.1 requires coordination with the LAFD during review of significant development projects to determine the potential impact on fire service demands. This policy requires decision-makers to include findings regarding potential impacts on fire service demands of a proposed project.

Libraries: Policy 7-1.1 encourages flexibility in locating libraries in mixed-use projects, shopping malls, pedestrian-oriented areas, transit stations, office buildings, and other similar areas.

Educational Facilities: Policy 6-1.1 encourages the development and design of school locations to be compatible with the surrounding land uses and community character, and to use schools as a logical transition and buffer between different land uses.

3.2 Standards of Significance

3.2.1 NEPA and Section 4(f)

NEPA does not have specific requirements related to potential impacts on parklands and community facilities. However, Section 4(f) of the USDOT Act of 1966 requires protection of certain parklands and community facilities, as specified in the regulation. Section 4(f) properties are considered significant if they play an important role in meeting community objectives in terms of availability and functions of recreation, park, or wildlife and waterfowl.

Only selected levels of significance are relevant to this project because not all of the resources described in the guidance are present in the urban-built environment of downtown Los Angeles. Significance is determined by consultation with local, state, or federal agencies with jurisdiction over the resources. Therefore, a significant adverse impact to Section 4(f) properties would occur if an alternative would require:

- Direct use of Section 4(f) lands (physical acquisition, displacement or relocation)
- Constructive use (indirect effect) of Section 4(f) lands by which a project's proximity to the Section 4(f) resources substantially impairs the normal use of the land (i.e., altering access, introducing significant noise or vibration, casting shadows, or other substantive changes to the visual setting)

3.2.2 CEQA

CEQA thresholds for parklands are identified in Section K of the *L.A. CEQA Thresholds Guide* (City of Los Angeles 2006). In accordance with CEQA, a project would normally have a significant impact on parklands if it could:

- Result in substantial adverse physical impacts from new or physically altered government facilities, need for new or physically altered government facilities, and construction that could cause significant environmental impacts to maintaining acceptable service ratios, response times, or other performance objectives for parks.
- Increase the use of existing neighborhood and regional parks or other regional facilities to the extent that substantial physical deterioration of the facility would occur or be accelerated.
- Include recreational facilities or require construction or expansion of recreational facilities that might have a physical effect on the environment.

As indicated in the *L.A. CEQA Thresholds Guide* (City of Los Angeles 2006), significant impacts to community/public facilities would occur if the project could:

- Result in substantial adverse physical impacts associated with providing new or physically altered governmental facilities, need for new or physically altered governmental facilities, and construction that could cause significant environmental impacts to maintaining acceptable service ratios, response times, or other performance objectives for police protection, fire protection, schools, or other public facilities.
- Impair implementation of or physically interfere with an adopted emergency response plan or emergency evacuation plan.

3.3. Methodology

Potential impacts to parkland and community facilities, including Section 4(f) resources, were assessed by conducting an inventory of facilities located within 0.25 mile of either side of proposed project alignments, stations, and sites associated with construction (also referred to as the "project area"). A 0.25-mile radius from proposed alignments is consistent with

previous environmental analyses for Metro transit projects and identifies the facilities that are in closest proximity, thereby indicating those that could be directly or indirectly impacted by the proposed transit improvements.

Direct effects/impacts are those caused directly by, and immediately related to, project activities such as land acquisitions or noise from construction. This would occur only at facilities located adjacent to the project. Indirect effects/impacts are caused by the proposed project, but may occur later in time and at some distance from the project, or are in the chain of cause-and-effect relationships (such as elimination of parking that negatively affects a resource). Indirect effects/impacts would most likely occur at facilities adjacent to or in close proximity to the project.

This impact analysis for parklands and community facilities, including Section 4(f) resources, identifies locations of these facilities within the project area, and overlays the sites on the proposed transit alternatives to assess direct and indirect impacts. The first step was to identify parklands and community facilities within the area of potential impact. These sites were identified from existing sources, including planning documents for the City and County of Los Angeles; various internet sites for federal, state, and local agencies; map and satellite imagery of the area of potential impact; and field investigations. It should be noted that public parklands are protected as Section 4(f) resources, and were also identified for analysis. These sites are included on the figures in Section 4 that show the area of impact and are listed in the tables in Section 4 that show the proximity of each site to the alternative alignments.

The second step in the impact analysis was to consider potential short-term and long-term impacts on parklands and community facilities associated with construction and operation of the proposed project. The analysis addressed potential direct impacts from proposed acquisitions and indirect impacts from potential effects of project activities (i.e., construction of guideways and trackwork, underground and at-grade stations, tunnels, and below-grade separations) on pedestrian and vehicular access (including parking). Indirect impacts could be potentially significant if they create barriers or substantial disruption to pedestrian and vehicular access. , All applicable regulatory requirements and standards of significance were applied to analyze the potential for impacts.

Construction period impacts are discussed for each type of community facility, and specific facilities as appropriate. Operational impacts are anticipated to be primarily beneficial if they increase access to parks and community facilities.

Proximity impacts related specifically to traffic, safety, air quality, noise, and other related issues could also have an effect on parklands and community facilities. Effects on pedestrian and vehicular access are discussed further in the Transportation Technical Memorandum. Existing and future safety and security issues for motorists and the surrounding community are discussed in the Safety and Security Technical Memorandum. Other potential indirect

impacts related to air quality and noise impacts are addressed in the Air Quality and Noise Technical Memorandums, respectively.

This analysis also discusses cumulative (including growth inducing) impacts from construction and operation of the project alternatives. Cumulative impacts are environmental changes that result from the incremental impact of the project when added to other closely related past, present, and reasonably foreseeable projects. If there are no direct or indirect impacts, then there would be no cumulative effects.

3.4 Section 4(f) Evaluation Methodology

For Section 4(f) resources, the impact analysis includes a description of each affected public recreational land and facility and its significance. Significance is determined by consultation with federal, state, or local agencies that have jurisdiction over the site. Section 4(f) criteria for "use" (i.e., direct and constructive impacts) are applied to each resource identified. The analysis also describes alternatives that would avoid the use of the resource, measures that would minimize harm, and required coordination with other agencies.

Section 4(f) requires that lands meeting the 4(f) criteria must be protected unless unusual factors or unique problems are present, or the cost, environmental impacts, or community disruption from potential alternatives are particularly large. Therefore, if a Section 4(f) property would be impacted by a proposed project, the analysis must demonstrate that there are no other prudent and feasible alternatives that do not affect the 4(f) property.

If all potential alternatives include the use of Section 4(f) lands, the alternative that has the least overall impact on the resource (including mitigation measures), while still being prudent and feasible, is the alternative that must be selected.

This technical memorandum analyzes only Section 4(f) public recreational lands and facilities. An analysis of Section 4(f) effects related to historical resources is provided in the Historic, Archaeological, and Paleontological Resources Technical Memorandum.

4.0 AFFECTED ENVIRONMENT

This section describes the existing parklands and community facilities within the project area. The first part describes the general County and City settings for these facilities and the second part provides an inventory of existing facilities and maps showing the locations of each facility relative to each alternative's alignment.

4.1 Existing Parks and Community Facilities Context

The project area is encompassed by the jurisdictions of Los Angeles County and the City of Los Angeles. The following provides a general context for the parklands and community facilities under these jurisdictions:

4.1.1 Los Angeles County

Parks and Recreation: Los Angeles County offers its residents an array of parks, gardens, and beaches. There is one county park, the Civic Center Mall, located within 0.25 miles of the proposed alternatives. It is located adjacent to the Hall of Administration and the County Courthouse, on the block bounded by 1st Street, Hill Street, Temple Street, and Grand Avenue.

Police Services: The Los Angeles County Sheriff's Department (LACSD) currently employs approximately 9,474 sworn peace officers and 7,738 professional staff. The LACSD is comprised of 11 divisions, which provide law enforcement services to 40 contract cities, 90 unincorporated communities, 9 community colleges, Metro, and 48 superior courts (County of Los Angeles 2007). There are no LACSD stations located within 0.25 miles of the proposed alternatives.

Fire Services: The Los Angeles County Fire Department (LACFD) provides fire and safety services to unincorporated areas of Los Angeles County, contracted cities, and cities that are under an agreement for the cooperative response and management of fires and other emergency incidents, including the City of Los Angeles. The LACFD currently employs over 4,500 personnel, ranging from firefighters and paramedics to lifeguards and pilots. The LACFD operates 165 fire stations and several fire prevention offices (County of Los Angeles 2007). There are no LACFD fire stations within 0.25 miles of the proposed alternatives.

Libraries: Los Angeles County provides library services to residents living in the unincorporated areas of the County. One Los Angeles County library (Los Angeles County Law Library) is located within 0.25 miles of the proposed project.

Educational Facilities: There are no Los Angeles County educational facilities within the project area.

Other Community Facilities: A portion of the project area extends through the Civic Center, where there are number of government buildings and public facilities. There are five Los Angeles County government offices within the project area: the Los Angeles County Hall of Records, Los Angeles Archives & Records Center, Los Angeles County Courthouse, and two Los Angeles Superior Court locations (Broadway and Temple Street and 1st and Hill Streets).

4.1.2 City of Los Angeles

4.1.2.1 Central City Community Plan Area

Parks and Recreation: Downtown Los Angeles has the least amount of public open space of any major U.S. urban center. There are seven public parks and recreational facilities operated by the City of Los Angeles Department of Recreation and Parks in the Central City Community Plan area. Four of those parks (Pershing Square, City Hall South Lawn Park, Grand Hope Park, and Los Angeles Plaza Park) are located within 0.25 miles of the proposed project. Maguire Gardens is a landscaped open space located adjacent to all of the proposed alternatives at 5th and Flower Streets, but it is designated by the City of Los Angeles as a public facility, not a park. Fletcher Bowron Square is located near the proposed alternatives, but it is also designated as a public facility, not a park. In addition to these public spaces, there are a number of private building-related parks and plazas.

Police Services: The LAPD provides police protection services in the City of Los Angeles, which is an area of approximately 483 square miles, with 21 communities representing approximately four million residents (LAPD 2007). In addition to administrative and special investigative units, the City of Los Angeles is divided into four smaller operational units, or bureaus: the Central Bureau, the South Bureau, the West Bureau, and the Valley Bureau.

To facilitate response times, the LAPD has approximately 21 individual police stations located throughout the bureaus. The LAPD employs approximately 9,600 sworn and 2,900 civilian personnel, providing an average of approximately 2.4 sworn officers per 1,000 people (LAPD 2007). The LAPD Headquarters is located within 0.25 miles of the proposed project. The Central Bureau Station also services the area, but is located more than 0.25 miles from the proposed build alternatives. Additionally, the United States Department of Justice Los Angeles Federal Metropolitan Detention Center jail facility is located within 0.25-miles of all of the alternatives.

Fire Services: The LAFD provides fire suppression, emergency medical care, technical rescue, hazardous materials handling, disaster response, and community services to the City of Los Angeles. The LAFD has 3,594 uniformed personnel and 346 non-sworn support personnel located at 106 neighborhood fire stations, serving a 471-square-mile jurisdiction (LAFD 2008). There are 1,101 uniformed firefighters, including 226 firefighter/ paramedics, always on duty throughout the City. The location and number of stations that would be called in the event of a fire or other emergency depends on a number of factors, including the type of emergency,

severity of the emergency, and availability of the nearest fire station. In actuality, the resources of the entire LAFD force could be available collectively. There are three fire stations within the Central City Community Plan area and one of them lies within 0.25-miles of the proposed alternatives: Fire Station No. 3 at 1st Street and Fremont Avenue.

Libraries: There are two public libraries operated by the Los Angeles Public Library system within the Central City Community Plan area. Both of these are located within 0.25 miles of the proposed project. These libraries are the Central Library in the Financial District on Flower and 5th Streets and the Little Tokyo Branch Library at Alameda and 3rd Streets. Additionally, there are six other libraries in the area that are open to the public at least on a limited basis.

Educational Facilities: The LAUSD is the primary school district within the City of Los Angeles. The LAUSD encompasses a service area of almost 704 square miles, which is broken into eight local districts. In addition to the City of Los Angeles, the LAUSD serves all or portions of several incorporated cities and portions of the County, thus representing a total population of approximately 4.5 million residents. The LAUSD operates approximately 1,190 schools, including kindergarten through grade 12 (K-12), community and occupational centers, and charter schools (LAUSD 2008). The LAUSD is undergoing a \$19.3 billion voter-approved transformation to build new schools and improve existing facilities. These improvements are being implemented to reduce overcrowding throughout the district. Since the program began in 2000, 67 new schools have been constructed, 12 new schools are currently under construction, 19 projects are under construction, and 171 projects have been completed (LAUSD 2008). Within the Central City Community Plan area, there is only one public elementary school. However, the area is also served by another elementary school in Chinatown, a high school in Westlake, a junior high in Boyle Heights, and the planned Edward R. Roybal Learning Center in Central City West. Three LAUSD high schools lie within 0.25 miles of the proposed project (California Academy for Liberal Studies Early College High School, Oscar de la Hoya Amino Leadership Charter High School, and High School for the Visual and Performing Arts).

Other Community Facilities: There are a number of other community facilities both within the Central City Community Plan area and within 0.25 miles of the proposed project alternatives. These include six museums, two medical facilities, ten day-care facilities, and numerous religious facilities.

4.1.2.2 Central City North Community Plan Area

Parks and Recreation: The City of Los Angeles Department of Recreation and Parks operates two community parks and nine neighborhood parks in the Central City North Community Plan area. None of these parks is located with 0.25 miles of the proposed project.

Police Services: Police protection services are provided by the LAPD. One police station, the Chinatown Substation, serves the area. There are no Central City North Community Plan police stations located within 0.25 miles of the proposed project alignments.

Fire Services: Fire services are provided by the LAFD. Two fire stations provide fire protection in the Central City North Community Plan area. Only one is within 0.25 miles of the proposed alignments. LAFD Station No. 4, is located on Temple Street between Garey and Alameda Streets.

Libraries: Two public libraries serve the Central City North Community Plan area. The Chinatown Branch Library in Chinatown at Castelar Elementary School is located outside the 0.25-mile radius around the proposed alignments. The Little Tokyo Branch Library is in the Central City Community Plan area, but serves the Central City North Community Plan area as well. The Little Tokyo Branch Library lies within 0.25 miles of the proposed project alignments.

Educational Facilities: The LAUSD is the primary school district servicing the Central City North Community Plan area. Within the community plan area are two elementary schools and one high school. Other LAUSD schools outside of the Central City North Community Plan area that serve the area include an elementary and junior high school in Boyle Heights, an elementary school in Central City, a high school in Westlake, and a junior high school in Lincoln Heights. None of these LAUSD schools are within 0.25 miles of the proposed project. No private schools are located within 0.25 miles of the proposed alignments.

Other Community Facilities: Other community facilities within the Central City North Community Plan area include two daycares, two religious facilities, and one medical facility within 0.25 miles of the proposed project alternatives.

4.2 Existing Parklands and Community Facilities

Existing parklands and community facilities within the area are described in the following paragraphs. The parklands and community facilities that service the area or are within 0.25 miles of the proposed project alternatives alignments and stations are detailed in Figures 4-1 through 4-12 and Tables 4-2 through 4-4. Figures 4-1 through 4-4 show parklands and recreational resources within 0.25 miles of each alternative and correspond to the numbers on Table 4-2, which describes each facility. Figures 4-5 through 4-8 show public services and religious facilities within 0.25 miles of each alternative and correspond to the numbers on Table 4-3, which describes each facility. Figures 4-9 through 4-12 show educational facilities within 0.25 miles of each alternative and correspond to the numbers on Table 4-4, which describes each facility.

Table 4-1 summarizes the number of parklands and community facilities located within 0.25 miles of the proposed project. Figures 4-1 through 4-4 and Table 4-2 pertain to the parklands

and other recreational resources—including parklands, museums, and recreational $% \left(1\right) =\left(1\right) \left(1\right) \left$ facilities—located within the project area and associated with the proposed alternatives.

Table 4-1. Summary of the Parklands and Community Facilities Located Within 0.25 Miles of the Project Alternatives

		Project Alternatives			
Facility Type	TSM	At-Grade Emphasis LRT	Underground Emphasis LRT	Fully Underground LRT – Little Tokyo Variation 1	Fully Underground LRT – Little Tokyo Variation 2
Parks	5	5	5	5	5
Recreational Facilities	7	6	6	6	6
Police Services	4	3	3	3	3
Fire Services	2	2	2	2	2
Libraries	9	4	3	3	3
Day-Care and Pre-School	13	6	7	8	8
Public Elementary and Middle Schools	0	0	0	0	0
Public High Schools	3	2	2	2	2
Colleges, Universities, & Trade Schools	12	8	9	10	10
Private Schools	0	0	0	0	0
Government Offices	13	13	12	12	12
Medical Facilities	1	1	1	1	1

Table 4-1. Summary of the Parklands and Community Facilities Located Within 0.25 Miles of the Project Alternatives

	Project Alternatives				
Facility Type	TSM	At-Grade Emphasis LRT	Underground Emphasis LRT	Fully Underground LRT – Little Tokyo Variation 1	Fully Underground LRT – Little Tokyo Variation 2
Religious Facilities	13	10	11	11	11
Museums	6	6	4	4	4

Source: CDM 2009



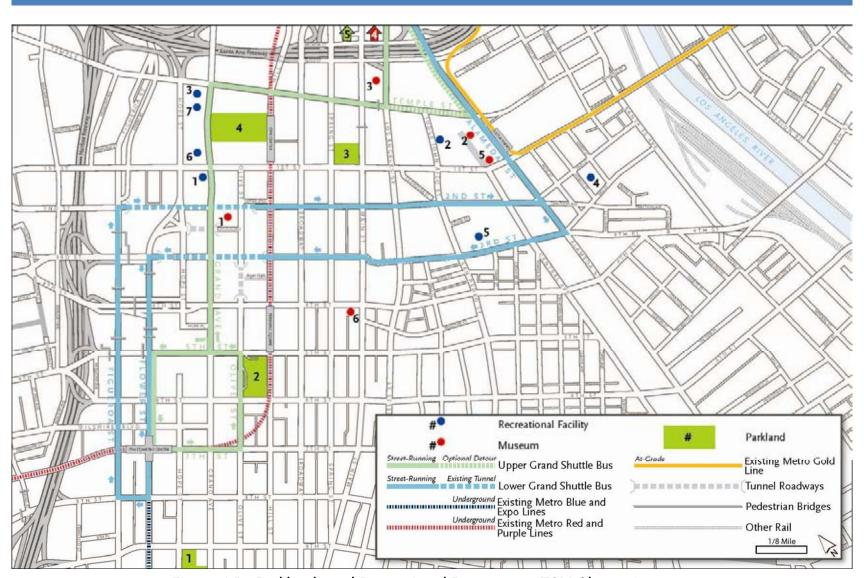


Figure 4-1. Parklands and Recreational Resources – TSM Alternative



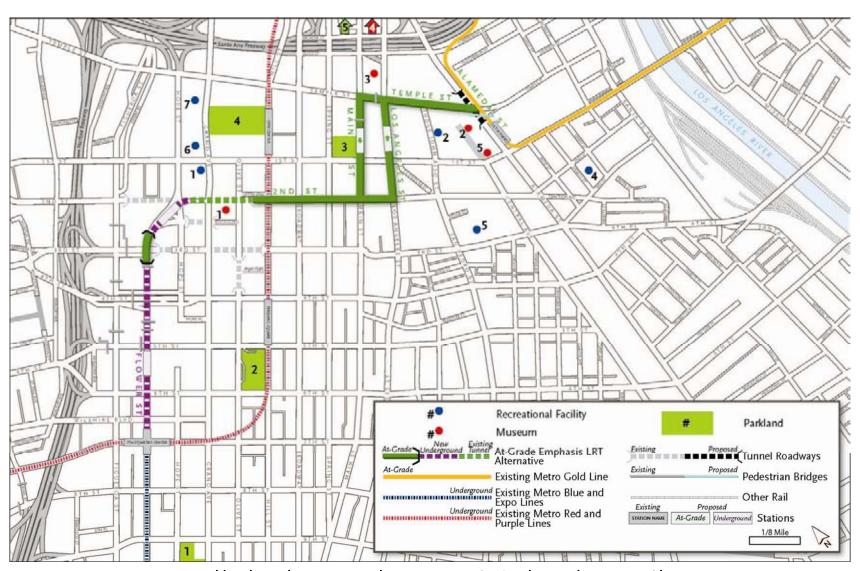


Figure 4-2. Parklands and Recreational Resources - At-Grade Emphasis LRT Alternative



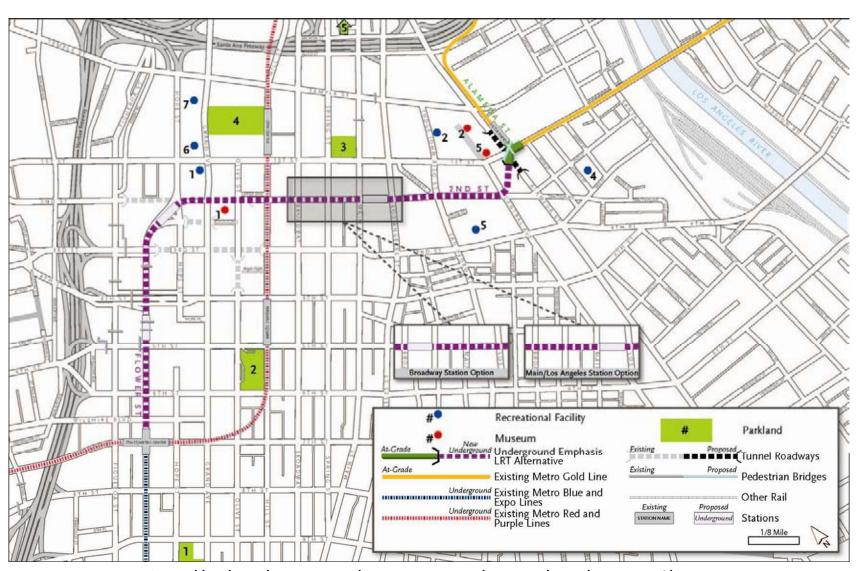


Figure 4-3. Parklands and Recreational Resources – Underground Emphasis LRT Alternative



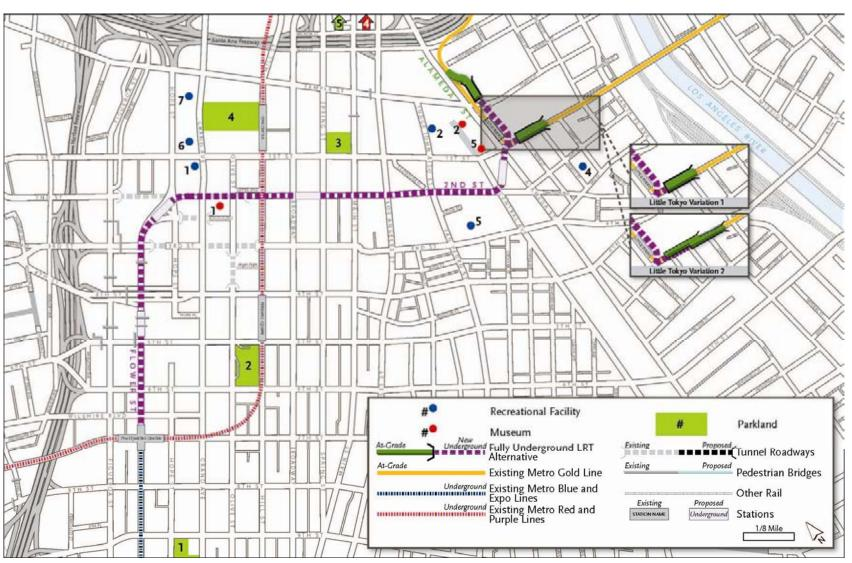


Figure 4-4. Parklands and Recreational Resources – Fully Underground LRT Alternative – Little Tokyo Variation 1 and Fully Underground LRT Alternative – Little Tokyo Variation 2

	Table 4-2. Parklands and Recreational Resources Within 0.25 Miles of the Project Alternatives						
Map No¹	Name	Type of Facility	Approx Size (acres)	Location	Regulatory Agency	Proximity to Alignment (miles²)	
Parkla	nds						
1	Grand Hope Park	Special Features: Decorative sidewalks 2 fountains Clock tower Pergolas Children's play area Displays of various artists' work	2.5	919 S Grand Avenue	City of Los Angeles	0.16 ALRT 0.16 ULRT 0.16 FLRT 0.16 LTSM 0.25 UTSM	
2	Pershing Square	Special Features: Ice Skating Rink (seasonal) Stage Sunken Amphitheatre Other Programs: Earth Day Shakespeare in the Park Special Events Concert St. Patrick's Day Parade	5.0	532 S Olive Street	City of Los Angeles	0.24 ALRT 0.24 ULRT 0.24 FLRT 0.24 LTSM 0.01 UTSM	
3	City Hall South Lawn Park	Landscaped grounds of City Hall	4.0	200 N Main Street	City of Los Angeles	0.04 ALRT 0.14 ULRT 0.14 FLRT 0.14 LTSM 0.13 UTSM	

Table 4-2. Parklands and Recreational Resources Within 0.25 Miles of the Project Alternatives

Map No ¹	Name	Type of Facility	Approx Size (acres)	Location	Regulatory Agency	Proximity to Alignment (miles²)
4	Civic Center Mall	 Special Features: Large fountain Multi-story parking garage for county employees underneath Coffee shop 	5.0	Block bounded by S Hill Street, S Grand Avenue, W 1street, & W Temple Street	County of Los Angeles	0.14 ALRT 0.14 ULRT 0.14 FLRT 0.14 LTSM 0.01 UTSM
5	Los Angeles Plaza Park	 Special Features: Part of El Pueblo de Los Angeles (see Museums) Restaurants and Shops Olvera Street 	7.0	125 Paseo de la Plaza	City of Los Angeles	0.25 ALRT 0.25 ULRT 0.25 FLRT 0.10 LTSM 0.01 UTSM
Museu	ıms					
1	Museum of Contempor ary Art (MOCA)	Museum devoted to contemporary art	N/A	250 S Grand Avenue	City of Los Angeles	0.09 ALRT 0.09 ULRT 0.09 FLRT 0.03 LTSM 0.04 UTSM
2	The Geffen Contempor ary at MOCA	Museum devoted to contemporary art, it is part of MOCA	N/A	152 N Central Avenue	City of Los Angeles	0.09 ALRT 0.09 ULRT 0.09 FLRT 0.03 LTSM 0.04 UTSM
3	Los Angeles Children's Museum	Not open to the public yet. Beginning fabrication of exhibits.	1.3	310 N Main Street	Private	0.06 ALRT 0.32 ULRT 0.28 FLRT 0.18 LTSM 0.03 UTSM



Table 4-2. Parklands and Recreational Resources Within 0.25 Miles of the Project Alternatives

Map No¹	Name	Type of Facility	Approx Size (acres)	Location	Regulatory Agency	Proximity to Alignment (miles²)	
4	El Pueblo de Los Angeles State Historical Monument	A living museum whose role is as a historic and symbolic heart of the City Attractions include: • Avila Adobe • Chinese American Museum • Plaza Firehouse Museum • Sepulveda House • Italian Hall Museum • Pico House • Olvera Street	44.0	500 Block of N Main Street	City of Los Angeles	0.24 ALRT 0.50 ULRT 0.20 FLRT 0.08 LTSM 0.03 UTSM	
5	Japanese American National Museum	Museum to promote understanding and appreciation of America's ethnic and cultural diversity by sharing the Japanese American experience.	N/A	369 E 1 st Street	Private	0.13 ALRT 0.02 ULRT 0.02 FLRT 0.01 LTSM 0.13 UTSM	
6	Museum of Neon Art (MONA)	Museum to encourage learning and curiosity through the preservation, collection, and interpretation of neon art.	N/A	136 W 4 th Street	Private	0.26 ALRT 0.26 ULRT 0.26 FLRT 0.13 LTSM 0.35 UTSM	
Recrea	Recreational Facilities						
1	The Walt Disney Concert Hall	Concert House, Los Angeles Music Center	3.6	111 S Grand Avenue	County of Los Angeles	0.06 ALRT 0.06 ULRT 0.06 FLRT 0.04 LTSM 0.08 UTSM	



Table 4-2. Parklands and Recreational Resources Within 0.25 Miles of the Project Alternatives

Map No ¹	Name	Type of Facility	Approx Size (acres)	Location	Regulatory Agency	Proximity to Alignment (miles²)
2	Union Center for the Arts	Exhibition space for LA Artcore where new and original art works are displayed each month.	N/A	120 Judge John Aiso Street	Private	0.10 ALRT 0.14 ULRT 0.14 FLRT 0.14 LTSM 0.10 UTSM
3	Ahmanson Theatre	Performance Center	N/A	135 N Grand Avenue	County of Los Angeles	0.29 ALRT 0.29 ULRT 0.29 FLRT 0.29 LTSM 0.03 UTSM
4	Maryknoll Shotokan Karate Club	Nonprofit organization dedicated to teaching traditional karate.	N/A	222 S Hewitt Street	Private	0.20 ALRT 0.20 ULRT 0.10 FLRT 0.16 LTSM 0.34 UTSM
5	Japanese American Cultural and Community Center	Mission is to present, perpetuate, transmit and promote Japanese and Japanese American arts and culture to diverse audiences, and to provide a center to enhance community programs.	N/A	244 S San Pedro Street, Suite 505	Private	0.13 ALRT 0.07 ULRT 0.07 FLRT 0.07 LTSM 0.13 UTSM
6	Dorothy Chandler Pavilion	Concert House, Los Angeles Music Center	N/A	135 N Grand Avenue	County of Los Angeles	0.14 ALRT 0.14 ULRT 0.14 FLRT 0.14 LTSM 0.03 UTSM

Table 4-2. Parklands and Recreational Resources Within 0.25 Miles of the Project Alternatives

Map No ¹	Name	Type of Facility	Approx Size (acres)	Location	Regulatory Agency	Proximity to Alignment (miles²)
7	Mark Taper Forum	Performance Center	N/A	135 N Grand Avenue	,	0.25 ALRT 0.25 ULRT 0.25 FLRT 0.25 LTSM 0.04 UTSM

Source: CDM, 2009

Note: Distances are approximate following a straight line from location to the alternative line.

Table 4-3 and Figures 4-5 through 4-8 pertain to public service facilities (which include police and fire services, libraries, government offices, medical facilities, and religious facilities) within the project area and associated with the proposed alternatives.

¹ Map numbers correspond to Figures 4-1 through 4-4.

² Distance to At-Grade Emphasis (ALRT), Underground Emphasis (ULRT), Fully Underground LRT Alternative – Little Tokyo Variation 1 and Fully Underground LRT Alternative – Little Tokyo Variation 2 (FLRT), Transportation System Management (TSM) Lower Grand Shuttle Bus (LTSM) and TSM Upper Grand Shuttle Bus (UTSM) unless otherwise noted.



Map No¹	Facility	Address	Proximity to Alignment (miles) ²
Police Serv	ices³	1	
1	LAPD Parker Center	150 N Los Angeles Street	0.00 ALRT 0.14 ULRT 0.14 FLRT 0.14 LTSM 0.12 UTSM
2	New LAPD Headquarters	100 W 1 st Street	0.01 ALRT 0.00 ULRT 0.00 FLRT 0.01 LTSM 0.17 UTSM
3	LAPD Central Division	251 E 6 th Street	0.40 ALRT 0.40 ULRT 0.40 FLRT 0.24 LTSM 0.70 UTSM
4	Los Angeles Federal Metropolitan Detention Center	535 N Alameda Street	0.10 ALRT 0.20 ULRT 0.20 FLRT 0.01 LTSM 0.01 UTSM
Fire Service	es	1	
1	Fire Station #3	108 N Fremont Avenue	0.25 ALRT 0.25 ULRT 0.25 FLRT 0.15 LTSM 0.25 UTSM
2	Fire Station #4	450 E Temple Street	0.20 ALRT 0.20 ULRT 0.20 FLRT 0.20 LTSM



Map No¹	Facility	Address	Proximity to Alignment (miles) ²
			0.20 UTSM
Libraries			
1	Little Tokyo Branch Public Library	203 S Los Angeles Street	0.02 ALRT 0.01 ULRT 0.01 FLRT 0.32 LTSM 0.02 UTSM
2	Los Angeles County Law Library	301 W 1 st Street	0.13 ALRT 0.13 ULRT 0.13 FLRT 0.13 LTSM 0.16 UTSM
3	Los Angeles Central Library	630 W 5 th Street	0.09 ALRT 0.09 ULRT 0.13 FLRT 0.09 LTSM 0.03 UTSM
4	Nonprofit Resource Library	1000 N Alameda Street, Ste 250	0.25 ALRT 0.25 ULRT 0.25 FLRT 0.25 LTSM 0.02 UTSM
5	United States Court Library	312 N Spring Street, #G8	0.08 ALRT 0.29 ULRT 0.29 FLRT 0.29 LTSM 0.02 UTSM
Governme	nt Offices		
la	Los Angeles City Hall	200 N Spring Street	0.03 ALRT 0.20 ULRT



Map No ¹	Facility	Address	Proximity to Alignment (miles) ²
			0.20 FLRT 0.20 LTSM 0.07 UTSM
16	City Hall East/Annex	200 N Main Street	0.00 ALRT 0.11 ULRT 0.11 FLRT 0.12 LTSM 0.01 UTSM
2	Los Angeles County Archives & Records Center	222 N Hill Street	0.11 ALRT 0.25 ULRT 0.25 FLRT 0.25 LTSM 0.03 UTSM
3	Los Angeles Superior Stanley Mosk Courthouse	110 N Grand Avenue	0.15 ALRT 0.15 ULRT 0.15 FLRT 0.15 LTSM 0.08 UTSM
4	Los Angeles Superior Stanley Mosk Courthouse	111 N Hill Street	0.15 ALRT 0.15 ULRT 0.15 FLRT 0.15 LTSM 0.14 UTSM
5	State of California Administrative Offices	300 S Spring Street	0.13 ALRT 0.13 ULRT 0.13 FLRT 0.01 LTSM 0.32 UTSM
6	State of California Department Offices	320 W 4 th Street	0.26 ALRT 0.26 ULRT 0.26 FLRT 0.13 LTSM



Map No¹	Facility	Address	Proximity to Alignment (miles) ²
			0.22 UTSM
7	Former Site of State of California Department Offices (Planned Federal Courthouse Site)	107 S Broadway	0.09 ALRT 0.09 ULRT 0.09 FLRT 0.09 LTSM 0.21 UTSM
8	United States Federal Government Offices	251 S Olive Street	0.09 ALRT 0.09 ULRT 0.09 FLRT 0.04 LTSM 0.07 UTSM
9	United States Federal Building (Roybal Center)	255 E Temple Street	0.01 ALRT 0.23 ULRT 0.18 FLRT 0.23 LTSM 0.03 UTSM
10	United States Federal Courthouse	312 N Spring Street	0.06 ALRT 0.30 ULRT 0.30 FLRT 0.30 LTSM 0.03 UTSM
11	Caltrans – District 7	100 S Main Street	0.01 ALRT 0.00 ULRT 0.00 FLRT 0.02 LTSM 0.25 UTSM
12	Los Angeles Superior Courthouse – Clara Shortridge Foltz Criminal Justice Center	210 W Temple Street	0.10 ALRT 0.23 ULRT 0.23 FLRT 0.23 LTSM 0.01 UTSM



Map No ¹	Facility	Address	Proximity to Alignment (miles) ²
13	Kenneth Hahn Hall of Administration	500 W Temple Street	0.25 ALRT 0.23 ULRT 0.23 FLRT 0.23 LTSM 0.01 UTSM
Medical Fa	ıcilities		
1	Veterans Administration Los Angeles Ambulatory Care Center	351 E Temple Street	0.02 ALRT 0.17 ULRT 0.15 FLRT 0.05 LTSM 0.01 UTSM
Religious F	acilities		
1	Third Church of Christ Scientist	730 S Hope Street	0.10 ALRT 0.10 ULRT 0.10 FLRT 0.10 LTSM 0.07 UTSM
2	Higashi Honganji Buddhist Temple	505 E 3 rd Street	0.13 ALRT 0.13 ULRT 0.13 FLRT 0.12 LTSM 0.10 UTSM
3	Koyasan Buddhist Temple	342 E 1 st Street	0.18 ALRT 0.05 ULRT 0.05 FLRT 0.04 LTSM 0.18 UTSM
4	Union Church of Los Angeles	401 E 3 rd Street	0.19 ALRT 0.12 ULRT 0.12 FLRT 0.01 LTSM



Map No¹	Facility	Address	Proximity to Alignment (miles) ²
			0.36 UTSM
5	Centenary United Methodist Church	300 S Central Avenue	0.22 ALRT 0.22 ULRT 0.22 FLRT 0.09 LTSM 0.45 UTSM
6	St. Francis Xavier Chapel Japanese Catholic Center	222 S Hewitt Street	0.19 ALRT 0.19 ULRT 0.15 FLRT 0.13 LTSM 0.33 UTSM
7	Zenshuji Soto Mission	123 S Hewitt Street	0.12 ALRT 0.13 ULRT 0.08 FLRT 0.12 LTSM 0.23 UTSM
8	Nishi Hongwanji Buddhist Temple	815 E 1 st Street	0.28 ALRT 0.20 ULRT 0.01 FLRT 0.22 LTSM 0.28 UTSM
9	Jodo Shu North America Buddhist	442 E 3 rd Street	0.13 ALRT 0.13 ULRT 0.13 FLRT 0.01 LTSM 0.36 UTSM
10	Vision Full Gospel Church	420 S Grand Avenue	0.15 ALRT 0.15 ULRT 0.15 FLRT 0.15 LTSM

Table 4-3. Public Services and Religious Facilities Within 0.25 mile of the Project Alternatives

Map No¹	Facility	Address	Proximity to Alignment (miles) ²
			0.01 UTSM
11	Church Federation of Southern California	401 E 3 rd Street	0.01 ALRT 0.13 ULRT 0.13 FLRT 0.13 LTSM 0.36 UTSM
12	Cathedral of Our Lady of the Angels	555 W Temple Street	0.30 ALRT 0.30 ULRT 0.30 FLRT 0.30 LTSM 0.01 UTSM

Source: CDM, 2009

Note: Distances are approximate following a straight line from location to the alternative line.

¹ Map numbers correspond to Figures 4-5 through 4-8.

² Distance to At-Grade Emphasis (ALRT), Underground Emphasis (ULRT), Fully Underground LRT Alternative – Little Tokyo Variation 1 and Fully Underground LRT Alternative – Little Tokyo Variation 2 (FLRT), TSM Lower Grand Shuttle Bus (LTSM), and TSM Upper Grand Shuttle Bus (UTSM) unless otherwise noted.

³ The Central Community Police Station of the Central Bureau serves the project area, but is not located within 0.25 miles of the proposed project alternatives.



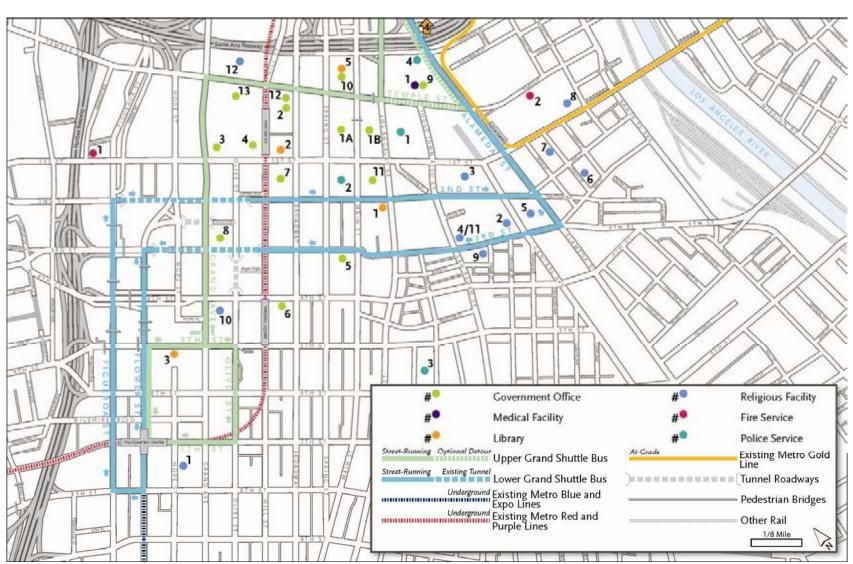


Figure 4-5. Public Services and Religious Facilities - TSM Alternative



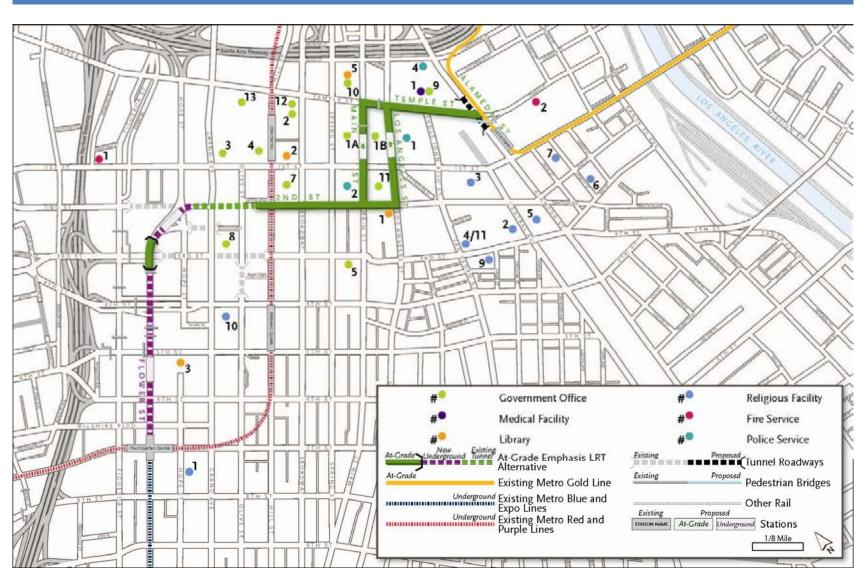


Figure 4-6. Public Services and Religious Facilities - At-Grade Emphasis LRT Alternative



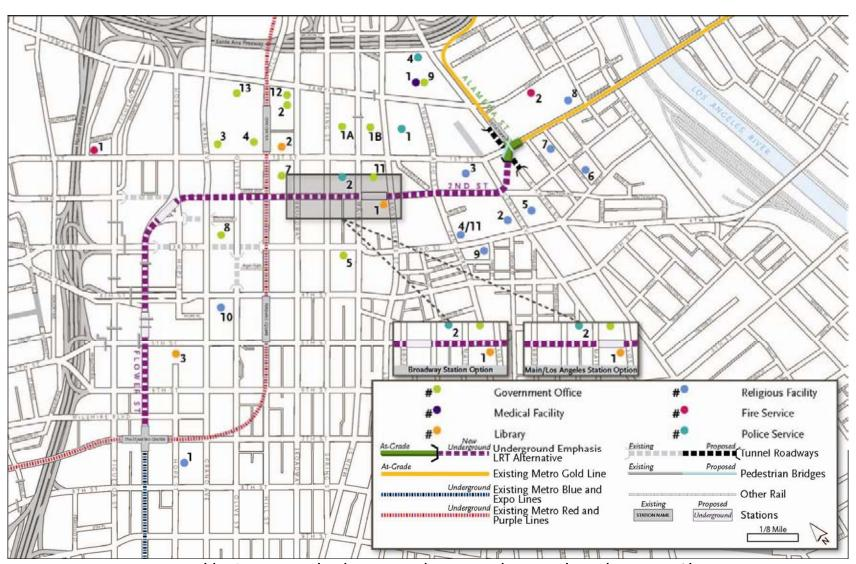


Figure 4-7. Public Services and Religious Facilities – Underground Emphasis LRT Alternative



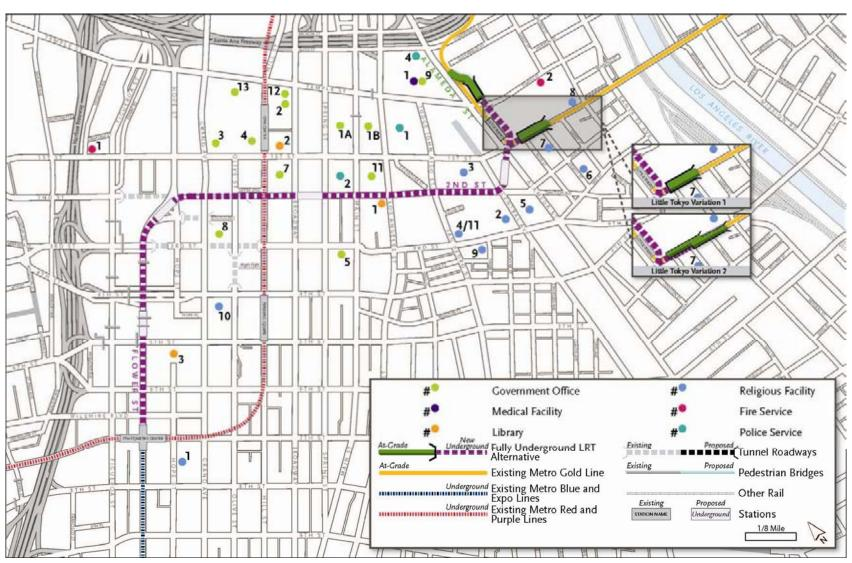


Figure 4-8. Public Services and Religious Facilities – Fully Underground LRT Alternative – Little Tokyo Variation 1 and Fully Underground LRT Alternative – Little Tokyo Variation 2



Table 4-4 and Figures 4-9 through 4-12 pertain to educational facilities, including daycare and preschools, high schools, and college and trade schools within the project area and associated with the project alternatives.

	Table 4-4. Educational Facilities Within 0.25 Miles of the Project Alternatives								
Map No ¹	Name	Location	Proximity to Alignment (miles)²						
Day C	are and Preschools								
1	Nishi Hongwanji Child Development Center	815 E 1 st Street	0.28 ALRT 0.20 ULRT 0.01 FLRT 0.22 LTSM 0.28 UTSM						
2	Lumbini Child Development Center	505 E 3 rd Street	0.33 ALRT 0.08 ULRT 0.08 FLRT 0.02 LTSM 0.32 UTSM						
3	Cal Tot Child Care Center-a Serendipity School	300 S Spring Street	0.13 ALRT 0.13 ULRT 0.13 FLRT 0.01 LTSM 0.41 UTSM						
4	H. Pregerson Child Care Center	255 E Temple Street	0.01 ALRT 0.26 ULRT 0.20 FLRT 0.26 LTSM 0.01 UTSM						
5	Grace Lino Child Care Center	231 E 3 rd Street	0.12 ALRT 0.11 ULRT 0.11 FLRT 0.03 LTSM 0.36 UTSM						



Map No¹	Name	Location	Proximity to Alignment (miles) ²
6	Bright Horizons	550 S Hope Street	0.09
7	Tiny DOTs – Early Education Center	100 S Main Street, suite 130	0.01 ALRT 0.00 ULRT 0.00 FLRT 0.02 LTSM 0.25 UTSM
8	Joy Picus Child Development Center	111 E 1 st Street	0.02 ALRT 0.13 ULRT 0.13 FLRT 0.13 LTSM 0.13 UTSM
Public	c High Schools		
1	California Academy for Liberal Studies Early College High School	700 Wilshire Blvd, 4 th Floor	0.07 ALRT 0.07 ULRT 0.07 FLRT 0.07 LTSM 0.04 UTSM
2	Oscar de la Hoya Animo Leadership Charter High School	350 S Figueroa St, Ste 100	0.07 ALRT 0.07 ULRT 0.07 FLRT 0.01 LTSM 0.23 UTSM
3	High School for the Visual and Performing Arts (formerly known as Central Los Angeles Area New High School #9)	450 N Grand Ave	0.40 ALRT 0.40 ULRT 0.40 FLRT 0.40 LTSM 0.15 UTSM



	Table 4-4. Educational Facilities Within 0.25 Miles of the Project Alternatives								
Map No¹	Name	Location	Proximity to Alignment (miles) ²						
Colle	ge or Trade Schools	1							
1	The Colburn School of Performing Arts	200 S Grand Avenue	0.02 ALRT 0.02 ULRT 0.02 FLRT 0.02 LTSM 0.01 UTSM						
2	The Colburn School Conservatory of Music	200 S Grand Avenue	0.02 ALRT 0.02 ULRT 0.02 FLRT 0.02 LTSM 0.01 UTSM						
3	Chicago School of Professional Psychology	617 W 7 th Street, 8 th Floor	0.12 ALRT 0.12 ULRT 0.12 FLRT 0.12 LTSM 0.01 UTSM						
4	Bukkyo University Los Angeles Extension	442 E 3 rd Street	0.27 ALRT 0.12 ULRT 0.12 FLRT 0.01 LTSM 0.35 UTSM						
5	Golden Gate University	725 S Figueroa Street, Suite 1550	0.08 ALRT 0.08 ULRT 0.08 FLRT 0.01 LTSM 0.08 UTSM						
6	Fashion Institute of Design & Merchandising (FIDM)	919 S Grand Avenue	0.19 ALRT 0.19 ULRT 0.19 FLRT 0.19 LTSM						

Table 4-4. Educational Facilities Within 0.25 Miles of the Project Alternatives

Map No ¹	Name	Location	Proximity to Alignment (miles) ²
			0.27 UTSM
7	University of Southern California (Annenberg School for Communication; Institute for Justice and Journalism; Western Knight Center for Specialized Journalism)	300 S Grand Avenue, Suite 3950	0.02 ALRT 0.02 ULRT 0.02 FLRT 0.02 LTSM 0.04 UTSM
8	University of Southern California (Marshall School of Business; Institute for Communication Technology Management; Sports Business Institute)	444 S Flower Street, Suite 1000	0.08 ALRT 0.08 ULRT 0.08 FLRT 0.04 LTSM 0.01 UTSM
9	Southern California Institute of Architecture	960 E 3 rd Street	0.35 ALRT 0.30 ULRT 0.20 FLRT 0.30 LTSM 0.35 UTSM
10	University of California, Los Angeles (UCLA Extension at Figueroa Courtyard)	261 S Figueroa Street	0.16 ALRT 0.16 ULRT 0.16 FLRT 0.02 LTSM 0.23 UTSM

Source: CDM 2009

¹ Map numbers correspond to Figures 4-9 through 4-12.

Distance to At-Grade Emphasis (ALRT), Underground Emphasis (ULRT), Fully Underground LRT Alternative – Little Tokyo Variation 1 and Fully Underground LRT Alternative – Little Tokyo Variation 2 (FLRT), TSM Lower Grand Shuttle Bus (LTSM), and TSM Upper Grand Shuttle Bus (UTSM) unless otherwise noted. Note: Distances are approximate following a straight line from location to the alternative line.



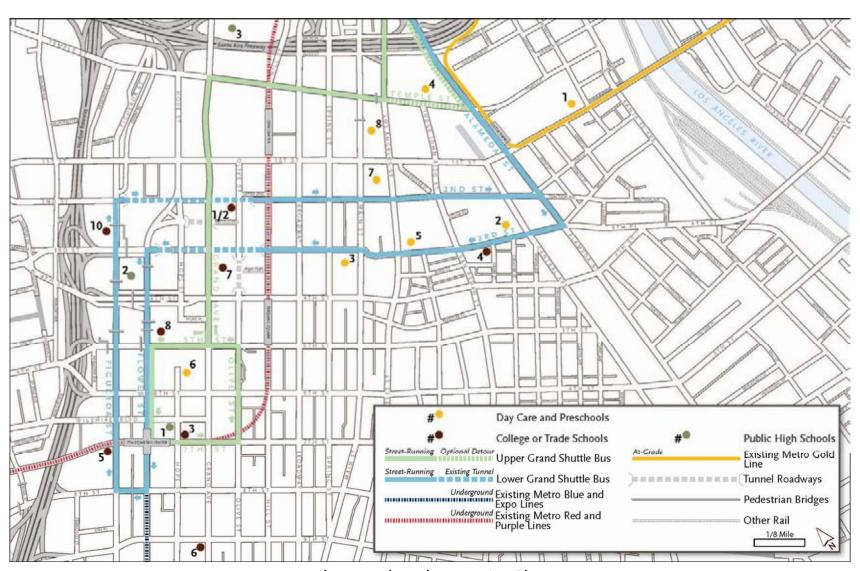


Figure 4-9. Educational Facilities – TSM Alternative



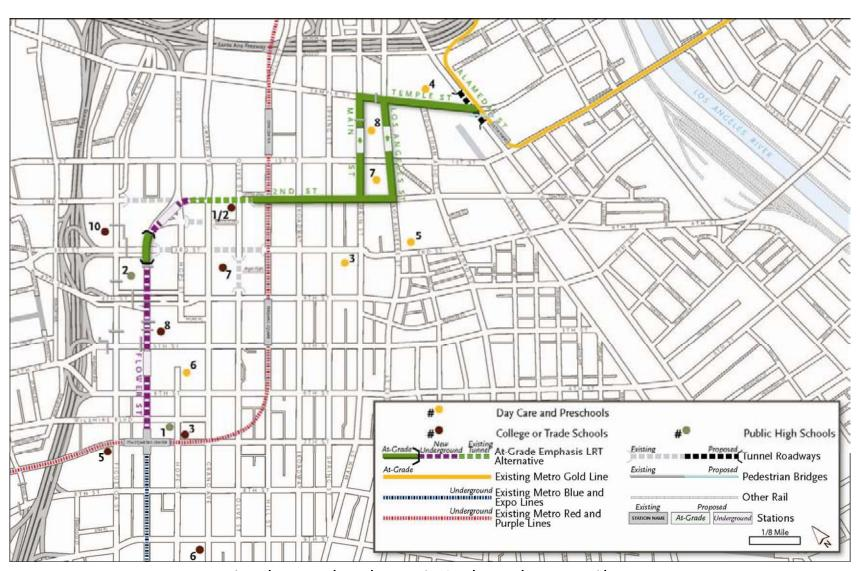


Figure 4-10. Educational Facilities – At-Grade Emphasis LRT Alternative



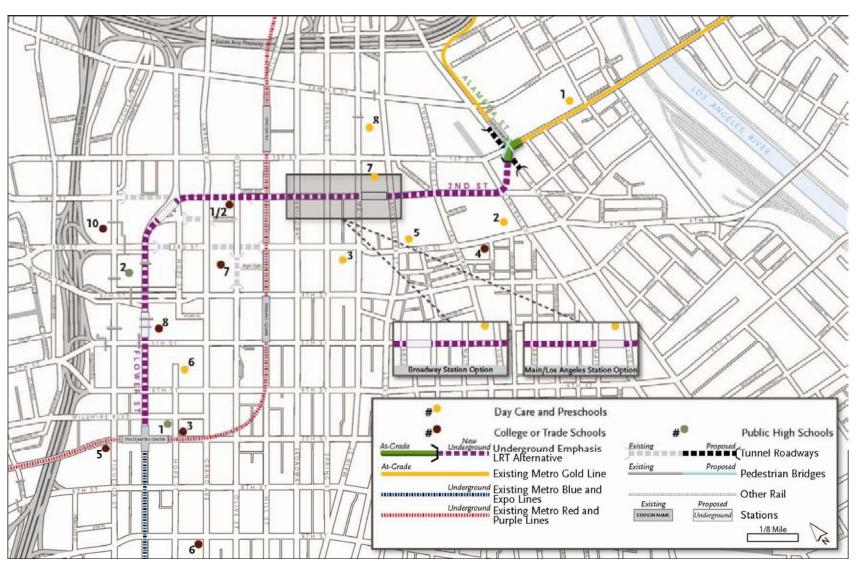


Figure 4-11. Educational Facilities - Underground Emphasis LRT Alternative



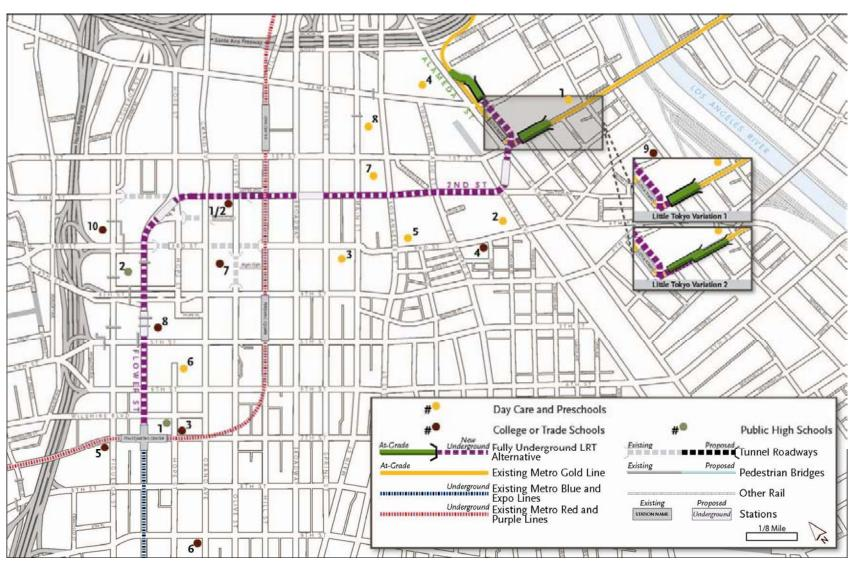


Figure 4-12. Educational Facilities – Fully Underground LRT Alternative – Little Tokyo Variation 1 and Fully Underground LRT Alternative – Little Tokyo Variation 2

5.0 IMPACTS

This section analyzes the potential impacts to parklands and community facilities associated with six project alternatives: No Build (Baseline), Transportation System Management (TSM), At-Grade Emphasis Light Rail Transit (LRT), Underground Emphasis LRT, Fully Underground LRT Alternative – Little Tokyo Variation 1, and Fully Underground LRT Alternative – Little Tokyo Variation 2. The analysis is organized by community facility type and each alternative, except Fully Underground LRT Alternative – Little Tokyo Variation 1 and 2 is addressed separately under each facility type. Fully Underground LRT Alternative – Little Tokyo Variation 1 and Fully Underground LRT Alternative – Little Tokyo Variation 2 were analyzed together due to their similarities.

5.1 Parklands and Recreational Resources

5.1.1 No Build Alternative

The No Build Alternative would maintain existing transit service through the year 2035. No new transit infrastructure would be built, aside from projects currently under construction or identified in Metro's 2009 Long Range Transportation Plan. Therefore, parklands and recreational resources would not be affected by this proposed alternative. In addition, the projects under the No Build Alternative would undergo project-specific environmental review, as appropriate.

Due to the various locations, distance from the proposed project, and additional project-specific environmental review, the projects under the No Build Alternative would not result in significant direct or indirect adverse impacts on parklands, recreational resources, or other Section 4(f) lands within the project area. The No Build Alternative would not have the beneficial impact of increasing non-auto access to recreational areas and open space amenities throughout the region, including to and from downtown. In summary, no cumulative impacts would occur under the No Build Alternative because there would be no significant direct and indirect adverse impacts.

5.1.2 TSM Alternative

The TSM Alternative would include provisions of the No Build Alternative and add two shuttle bus routes to simulate the proposed LRT link between 7th Street/Metro Center and Union Stations. Buses would run frequently, perhaps just a few minutes apart during peak hours, and the routes would be designed to move passengers between the two stations as quickly as possible.

The Upper Grand Shuttle Bus Route would be along Grand Avenue and Temple and Los Angeles Streets, and the Lower Grand Shuttle Bus Route would be along Figueroa, Flower, Second, 3rd, and Alameda Streets. Shuttle buses would use existing bus-only lanes, where

available, and peak hour bus-only lanes would be created where possible by restricting parking on streets that do not already have dedicated all-day bus lanes. The shuttle buses would be fitted with a Transit Priority System (TPS) similar to those used on Metro Rapid to increase bus speed and efficiency.

Stops would be located every two or three blocks to provide adequate coverage of the project service area. The shuttle routes would be operated by Metro and could use 30-foot shuttle buses. As shown on Figure 4-1, the TSM Alternative would be operated within existing public rights-of-way (i.e., streets) and would not have adverse direct or indirect impacts on parklands, recreational resources, or other Section 4(f) lands.

Removal of curb parking spaces may be needed along 2nd Street to create new bus stops for the Lower Grand Route. However, this would not effectively impede access to any surrounding parks or public facilities because there are several large surface parking lots and garages nearby. The TSM Alternative would have a beneficial impact of increasing non-auto access to recreational areas and open space amenities within the downtown area. No cumulative impacts would occur under the TSM Alternative because no direct and indirect adverse impacts are expected.

5.1.3 At-Grade Emphasis LRT Alternative

Table 5-1 summarizes potential impacts to parklands and recreational resources located within 0.25 miles of the At-Grade Emphasis LRT Alternative. The At-Grade Emphasis LRT Alternative would use a combination of at-grade and underground tracks along Temple, Main, Los Angeles, 2^{nd} , and Flower Streets.

5.1.3.1 Acquisition

The At-Grade Emphasis LRT Alternative would include acquisition of additional right-of-way for tracks along the alignment, at-grade stations, and portals to underground stations. Under the worst case scenario, this alternative's alignment would reduce the 2nd Street tunnel from four lanes to a minimum of one lane. One travel lane and 23 on-street parking and five loading spaces along the south side of 2nd Street would be removed to Los Angeles Street, which would leave a single travel lane primarily for access to parking lots and loading zones.

In addition, new right-of-way would be needed for the at-grade double tracks on Flower Street between 4th and 3rd Streets (including the intersection at 3rd and Flower Streets) and on Temple Street between Los Angeles and Alameda Streets. Proposed at-grade single tracks would require property acquisition on Main and Los Angeles Streets between 2nd and Temple Streets, and on Temple and 2nd Streets between Main and Los Angeles Streets. The at-grade stations on Main Street north of 1st Street and on Los Angeles Street north of 1st Street could require acquisition of additional right-of-way. There would be no need for acquisitions, only possible

easements, for the pedestrian entrances to the stations on Flower Street south of 5^{th} Street and southwest of 2^{nd} and Hope Streets.

Construction staging for the proposed Flower/6th/5th Street station is expected to occur within the public right-of-way (i.e., sidewalk) adjacent to the Maguire Gardens at the Los Angeles Central Library, along Flower Street. Construction staging would also be required along the City Hall South Lawn Park's Main Street boundary as part of the proposed Main/1st Street station.

Maguire Gardens is not a designated City park, but an open space area that is part of the Central Library. The garden consists of a grass lawn, seating, and a water feature. In addition, there is a five-story subterranean parking structure located underneath the garden.

City Hall South Lawn Park is a designated park and consists of a lawn, landscaping, and a memorial. The park is mostly used for passive recreation.

The At-Grade Emphasis LRT Alternative would not result in direct or indirect impacts to parklands and recreational facilities from acquisition of or easements on either Maguire Gardens or City Hall South Lawn Park. In addition, because the At-Grade Emphasis LRT Alternative would be located within the existing street system and along existing right-of-way, no direct or indirect impacts associated with acquisition of or easements on a Section 4(f) would occur. Therefore, the At-Grade Emphasis LRT Alternative would not adversely affect the features, attributes, or activities of Section 4(f) parklands or recreational facilities.

	Table 5-1. Parklands and Recreational Resources Within 0.25 Miles of the Proposed At-Grade Emphasis LRT Alternative									
Map No ¹	Name	Location	Proximity to Alignment (miles)		Land Acquisition	Loss of street parking		Barrier to Pedestrian Access		
Parkla	nds									
1	Grand Hope Park	919 S Grand Avenue	0.16	Yes	No	No	No	No		
2	Pershing Square	532 S Olive Street	0.24	Yes	No	No	No	No		
3	City Hall South Lawn	200 N Spring	0.04	Yes	No	Yes	No	Yes²		



Table 5-1. Parklands and Recreational Resources Within 0.25 Miles of the Proposed At-Grade Emphasis LRT Alternative

Map No ¹	Name	Location	Proximity to Alignment (miles)		Land Acquisition	Loss of street parking	Affect vehicle access	Barrier to Pedestrian Access
	Park	Street						
4	Civic Center Mall	Block bounded by S Hill Street, S Grand Avenue, W 1 st Street, and W Temple Street	0.14	Yes	No	No	No	No
5	Los Angeles Plaza Park	125 Paseo de la Plaza	0.25	No	No	No	No	No
Museu	ıms							
1	Museum of Contemporar y Art (MOCA)		0.09	Yes	No	No	No	No
2	The Geffen Contemporar y at MOCA	152 N Central Avenue	0.09	Yes	No	Yes²	Yes²	Yes²
3	Los Angeles Children's Museum	310 N Main Street	0.06	Yes	No	No	No	No
4	El Pueblo de Los Angeles State Historical	500 Block of N Main Street	0.24	Yes	No	No	No	No



Table 5-1. Parklands and Recreational Resources Within 0.25 Miles of the Proposed At-Grade Emphasis LRT Alternative

Map No¹	Name	Location	Proximity to Alignment (miles)		Land Acquisition	Loss of street parking	Affect vehicle access	Barrier to Pedestrian Access
	Monument							
5	Japanese American National Museum	369 E 1 st Street	0.13	Yes	No	Yes	Yes	Yes²
6	Museum of Neon Art (MONA)	136 W 4 th Street	0.26	No	No	No	No	No
Recrea	tional Facilitie	es		I	l			
1	The Walt Disney Concert Hall	111 S Grand Avenue	0.06	Yes	No	Yes²	No	No
2	Union Center for the Arts	120 Judge John Aiso Street	0.10	Yes	No	No	No	No
4	Maryknoll Shotokan Karate Club	222 S Hewitt Street	0.20	Yes	No	No	No	No
5	Japanese American Cultural and Community Center	244 S San Pedro Street, Suite 505	0.13	Yes	No	No	No	No
6	Dorothy Chandler	135 N Grand	0.14	Yes	No	No	No	No

Table 5-1. Parklands and Recreational Resources Within 0.25 Miles of the Proposed At-Grade Emphasis LRT Alternative

Map No ¹	Name	Location			Land Acquisition		vehicle	Barrier to Pedestrian Access
	Pavilion	Avenue						
7	Mark Taper Forum	135 N Grand Avenue	0.25	Yes	No	No	No	No

Source: CDM 2009

No current and reasonably foreseeable related actions/projects would result in direct or indirect adverse impacts on the Maguire Gardens at the Central Library, City Hall South Lawn Park, or other parklands. In addition, no current and reasonably foreseeable related actions/projects would involve direct or indirect adverse impacts to other recreational resources within 0.25 miles of the At-Grade Emphasis LRT Alternative. Therefore, no cumulative impacts to parklands and recreational facilities would occur under the At-Grade Emphasis LRT Alternative.

5.1.3.2 Access

For the at-grade segments of the At-Grade Emphasis LRT Alternative, the two LRT tracks would typically occupy a 26-foot-wide surface right-of-way bordered by mountable curbs. An approximately 13-foot right-of-way would be needed along roadway segments with one LRT track, including the couplet on Main and Los Angeles Streets. The Main/1st Street and Los Angeles/1st Street couplet station platforms would require approximately 20 additional feet of right-of-way.

Vehicular and pedestrian crossings would be limited to traffic signal-controlled intersections, with the signal phasing modified to provide adequate green time for the LRT vehicles to cross safely. For safety reasons, no uncontrolled mid-block vehicular crossings of the tracks would be permitted.

¹ Map numbers correspond to Figure 4-2

² Temporary construction-related effects

Access to existing parking structures, parking lots, loading docks, and commercial frontage would be affected by the at-grade LRT facilities. Left-turn parking ingress and egress is presently allowed at many downtown sites. However, the at-grade LRT facilities would eliminate uncontrolled mid-block left turns, thus modifying existing approach and departure traffic patterns.

The proposed At-Grade Emphasis LRT alignment travels at-grade along 2nd Street, and it is assumed that this street would be dedicated as a transit-only roadway between the 2nd Street tunnel and Los Angeles Street. This segment of 2nd Street would be closed to through traffic and provide only emergency vehicle access and local access to adjacent properties.

To minimize conflicts between rail, vehicular, and pedestrian traffic, and to minimize delays at the intersection of Temple and Alameda Streets, this alternative includes a vehicular underpass and a pedestrian overpass along Alameda Street. The underpass would route through traffic beneath the rail tracks and Temple Street traffic. Through traffic traveling north and south on Alameda Street would operate unimpeded without being stopped or delayed at the intersection. In addition, a one-lane, southbound, at-grade frontage road would be provided along Alameda Street to maintain access to businesses and properties on the west side of the street. Three bus loading zone spaces on Alameda Street adjacent to the Japanese American National Museum would have to be permanently removed to accommodate the underpass and associated frontage roads. The museum staff has indicated that many visitors arrive via school buses that unload in these spaces. However, additional bus loading zone spaces are available in front of the museum on 1st Street, and replacement loading spaces could be identified at other locations in close proximity to the museum entrance. Access to the museum's loading dock would be maintained.

During construction, the At-Grade Emphasis LRT Alternative would potentially impact vehicle access to an underground structure along Flower Street adjacent to the Maguire Gardens, pedestrian access to the gardens, and the City Hall South Lawn Park. Although access would be modified during construction, these impacts would be temporary and limited only to the portion of the sites adjacent to the proposed project; therefore, potential impacts on access would not be significant.

During operation of this alternative, the proposed stations in the vicinity of the Maguire Gardens and City Hall South Lawn Park would potentially modify pedestrian access. However, the modifications would be beneficial because the stations would increase access to these open space/park areas. No vehicle access impacts to recreational resources would occur during operation.

Construction of the underpass at Temple and Alameda Streets would occur along Alameda Street between US 101 and 1st Street. This could temporarily interupt vehicle and pedestrian access to the Geffen MOCA and Japanese American National Museum.

City Hall South Lawn Park is the only officially designated park subject to Section 4(f) evaluation along the At-Grade Emphasis LRT Alternative. Construction of the Main/1st Street station would potentially result in a temporary, indirect impact to pedestrian access to this public park. However, due to size and lack of active space and recreational amenities, the City Hall South Lawn Park is not considered a "significant public park" under Section 4(f). Any impacts to the park would be temporary and would not substantially diminish or adversely affect access to the property; therefore, the At-Grade Emphasis LRT Alternative would not adversely affect the features, attributes, or activities of the park.

There are no current and reasonably foreseeable related actions/projects in the vicinity of the open space/park areas (Maguire Gardens and City Hall South Lawn Park) that would be under construction at the same period of the At-Grade Emphasis LRT Alternative (years 2014 through 2018). Therefore, a cumulative impact would not occur under the At-Grade Emphasis LRT Alternative.

5.1.3.3 Parking

Construction of at-grade tracks along 2nd Street and the need for adequate street widths to provide local access lanes would require elimination of 23 existing on-street parking and five loading spaces to accommodate the At-Grade Emphasis LRT Alternative. This loss of parking may result in spillover to adjacent streets if parking on these streets is readily available.

The Alternative Analysis study showed that the number of parking spaces potentially lost under the At-Grade Emphasis LRT Alternative would total 88, with 35 of those spaces located on 2nd Street between Hill and Los Angeles Streets. Recent restriping by the City of Los Angeles to incorporate left-turn pockets has reduced the number of parking spaces potentially lost with this proposed alternative. All of the potentially lost parking spaces would be in the Civic Center, Historic Core, and Bunker Hill areas. No on-street parking would be displaced in the community of Little Tokyo.

In addition, 12 spaces may also be lost along the south side of Temple Street west of Alameda Street due to the proposed underpass. On the north side of Temple Street, the four off-peak parking spaces between Main and Los Angeles Streets would be eliminated. Consequently, it may be necessary to implement mitigation measures such as off-street parking facilities to replace the lost curb spaces. On the east side of Flower Street between 5th and 3rd Streets, seven curb spaces would be removed within one block of Maguire Gardens. An additional five on-street parking spaces on the west side of the street would also be removed. However, this localized loss of parking would not result in an adverse impact to garden access because there is a multi-level parking structure underneath, and several others nearby.

No on-street parking in the immediate vicinity of parkland or recreational resource along the alignment would be affected; therefore, there would be no direct or indirect construction and operational impacts to on-street parking. In addition, there are various nearby off-street

parking options available throughout the project area. Furthermore, operation of the proposed project would be beneficial by providing enhanced access to adjacent parklands and recreational resources.

On the south side of Temple Street, 12 curb parking spaces would need to be removed permanently to accommodate the new light rail tracks. It is possible that these spaces are currently being used by museum visitors. After construction is complete, however, non-automobile access to these museums would be greatly improved by the new transit service, which would more than offset the loss of curb parking.

The At-Grade Emphasis LRT Alternative would not impact a Section 4(f) resource; therefore, the At-Grade Emphasis LRT Alternative would not adversely affect the features, attributes, or activities associated with parklands or recreational resources. Cumulative impacts to parks and recreational facilities would not occur under the At-Grade Emphasis LRT Alternative because no direct or indirect adverse impacts on parking would occur during construction or operation.

5.1.4 Underground Emphasis LRT Alternative

Table 5-2 summarizes impacts to parklands and recreational resources located within 0.25 miles of the Underground Emphasis LRT Alternative. The Underground Emphasis LRT Alternative would have a single at-grade crossing at the intersection of 1st and Alameda Streets; the rest of the route would be constructed underground.

	Table 5-2. Parklands and Recreational Resources Within 0.25 Miles of the Proposed Underground Emphasis LRT Alternative									
Map No¹	Name	Location	Proximity to Alignment (miles)	Within 1/4 mile of station	Land Acquisition	Loss of street parking	Affect vehicle access	Barrier to Pedestrian Access		
Parkla	nds									
1	Grand Hope Park	919 S Grand Avenue	0.16	Yes	No	No	No	No		
2	Pershing Square	532 S Olive Street	0.24	Yes	No	No	No	No		
3	City Hall South Lawn Park	200 N Spring	0.14	Yes	No	No	No	No		

Table 5-2. Parklands and Recreational Resources Within 0.25 Miles of the Proposed Underground Emphasis LRT Alternative

Map No ¹	Name	Location	Proximity to Alignment (miles)	Within 1/4 mile of station	Land Acquisition	Loss of street parking	Affect vehicle access	Barrier to Pedestrian Access
		Street						
4	Civic Center Mall	Block bounded by S Hill Street, S Grand Avenue, W 1st Street, and W Temple Street	0.14	Yes	No	No	No	No
5	Los Angeles Plaza Park	125 Paseo de la Plaza	0.25	No	No	No	No	No
Museu	ıms							
1	Museum of Contemporary Art (MOCA)	250 S Grand Avenue	0.09	Yes	No	No	No	No
2	The Geffen Contemporary at MOCA	152 N Central Avenue	0.09	Yes	No	Yes	Yes²	Yes²
5	Japanese American National Museum	369 E 1 st Street	0.02	Yes	No	Yes	Yes	Yes²
6	Museum of Neon Art (MONA)	136 W 4 th Street	0.26	No	No	No	No	No

Table 5-2. Parklands and Recreational Resources Within 0.25 Miles of the Proposed Underground Emphasis LRT Alternative

Map No¹	Name	Location	Proximity to Alignment (miles)	Within 1/4 mile of station	Land Acquisition	Loss of street parking	Affect vehicle access	Barrier to Pedestrian Access
Recrea	tional Facilities							
1	The Walt Disney Concert Hall	111 S Grand Avenue	0.06	Yes	No	Yes²	No	No
2	Union Center for the Arts	120 Judge John Aiso Street	0.14	Yes	No	No	No	No
4	Maryknoll Shotokan Karate Club	222 S Hewitt Street	0.20	Yes	No	No	No	No
5	Japanese American Cultural and Community Center	244 S San Pedro Street, Suite 505	0.07	Yes	No	No	No	No
6	Dorothy Chandler Pavilion	135 N Grand Avenue	0.14	Yes	No	No	No	No
7	Mark Taper Forum	135 N Grand Avenue	0.25	Yes	No	No	No	No

Source: CDM 2009

¹ Map numbers correspond to Figure 4-3

² Temporary construction-related effects

5.1.4.1 Acquisition

The Underground Emphasis LRT Alternative would require acquisition of private property for additional right-of-way. The single at-grade crossing at the intersection of 1st and Alameda Streets would require acquisition of additional right-of-way at this intersection.

The tracks on 2nd Street would veer north through a new portal located on private property; therefore, acquisition of part of the block bounded by Central Avenue, Alameda Street, 1st Street, and 2nd Street would be required. This block is currently occupied entirely by retail and restaurant businesses. No other acquisitions would be needed for the LRT tracks because the rest of the route would be underground.

The Underground Emphasis LRT Alternative would also require property acquisition for pedestrian entrances to stations on Flower Street north of 5th Street, southwest of the intersection of 2nd and Hope Streets, and on 2nd Street either between Broadway and Spring Street or between Main and Los Angeles Streets.

The Underground Emphasis LRT Alternative would not result in a direct or indirect impact (i.e., acquisition or easement) to any parkland or recreational resource. Therefore, there would be no significant adverse impact.

No Section 4(f) resources are located adjacent to the areas needed for construction or operation of this alternative. Therefore, there would be no direct or indirect significant adverse impacts on access to Section 4(f) lands.

No current or reasonably foreseeable related actions/projects would involve direct or indirect adverse impacts on parklands or recreational resources. Therefore, there would be no cumulative impacts under the Underground Emphasis LRT Alternative.

5.1.4.2 Access

The Underground Emphasis LRT Alternative alignment does not affect surface traffic or pedestrian circulation except at the intersection of Alameda and 1st Streets, where the LRT alignment operates in an at-grade configuration. Consequently, vehicular circulation patterns along downtown streets adjacent to most of the alignment would continue to operate the same as current traffic flow patterns.

A vehicular underpass and pedestrian overpass are proposed at the intersection of Alameda and 1st Streets to minimize potential delays by separating the heavy traffic volumes along Alameda Street from rail traffic. The proposed underpass would result in uninterrupted flow along Alameda Street in the north and south directions between 2nd and Temple Streets. In addition, at-grade frontage roads would be provided along both sides of Alameda Street south of the intersection and on the southbound side of the street north of the intersection to maintain access to adjacent businesses and properties. A full northbound frontage road is

infeasible because of the location of the rail tracks and the Little Tokyo/Arts District Station on the east side of Alameda Street.

Potential direct and indirect impacts to vehicle or pedestrian access to parklands and recreational resources would be minimal because a majority of the construction and operation of the Underground Emphasis LRT Alternative would occur underground. Construction associated with the Flower/5th/4th Street station could temporarily affect pedestrian access along a portion of Maguire Gardens. Three bus loading zone spaces on Alameda Street adjacent to the Japanese American National Museum would have to be permanently removed to accommodate the underpass and associated frontage roads. The museum staff has indicated that many visitors arrive via school buses that unload in these spaces. However, additional bus loading zone spaces are available in front of the museum on 1st Street, and replacement loading spaces could be identified at other locations in close proximity to the museum entrance. Access to the museum's loading dock would be maintained.

Operation of this alternative would not adversely impact access to parklands or recreational resources. In fact, as with the At-Grade Emphasis LRT Alternative, operation would be beneficial by increasing pedestrian access (via the stations) to these parklands and recreational resources.

Construction of the underpass at 1st and Alameda Streets would require work along Alameda Street between Temple and 2nd Streets. This would cause temporary access detours for the Geffen MOCA and Japanese American National Museum. Most of these potential traffic impacts would be resolved once construction is completed.

No Section 4(f) resources are located adjacent to the areas needed for construction or operation of this alternative. Therefore, no direct or indirect adverse impacts on access to Section 4(f) lands would occur.

No current and reasonably foreseeable related actions/projects would involve direct or indirect adverse impacts on parklands or recreational resources. Therefore, no cumulative impacts would occur under the Underground Emphasis LRT Alternative.

5.1.4.3 Parking

With the proposed alignment mostly underground, the Underground Emphasis LRT Alternative would result in a loss of on-street public parking spaces along Flower and Alameda Streets. Seven curb spaces would be removed on Flower Street between 5th and 3rd Streets, which is within one block of Maguire Gardens. However, there would be no adverse impact to garden access because there is a multi-level parking structure underneath, and several others nearby.

The proposed underpass at 1st and Alameda Streets would result in the loss of existing private parking spaces along the east side of Alameda Street near the intersection. Approximately 10 on-street spaces would be displaced, including three bus tour loading spaces. Construction of the Underground Emphasis LRT Alternative would temporarily displace parking spaces along the alignment for the duration of construction in that particular location.

No parkland or recreational resource would be directly impacted by the displaced parking. However, there is the potential that the ten on-street parking spaces displaced could be used by patrons going to the Japanese American National and MOCA (Geffen) museums. However, this would not be an adverse or significant effect on parking for these recreational resources because this indirect impact would be temporary (during construction) and there are off-street parking lots in the area. Also, non-automobile access to the museums would be significantly improved by the new transit service, which would offset the effects of the lost parking spaces.

No Section 4(f) resources are located adjacent to the areas needed for construction or operation of this alternative. Therefore, no would be no direct or indirect adverse impacts on access to Section 4(f) lands.

No current and reasonably foreseeable related actions/projects would involve direct or indirect significant adverse impacts on parklands or recreational resources. Therefore, no cumulative impacts would occur under the Underground Emphasis LRT Alternative.

5.1.4.4 Design Options

The Underground Emphasis LRT Alternative includes the following two design options:

- 2nd Street station Broadway Option: This option would include an underground station on 2nd Street between Broadway and Spring Street.
- 2nd Street station –Los Angeles Street Option: This option would include an underground station on 2nd Street between Main and Los Angeles Streets.

No direct or indirect adverse impacts on parklands and recreational resources from construction and operation of this alternative would occur from acquisition, access, or parking associated with either of the two design options.

5.1.5 Fully Underground LRT Alternative – Little Tokyo Variation 1 and Fully Underground LRT Alternative – Little Tokyo Variation 2

Table 5-3 summarizes impacts to parklands and recreational resources located within 0.25 miles of the Fully Underground LRT Alternative – Little Tokyo Variation 1 and Fully Underground LRT Alternative – Little Tokyo Variation 2. The entire route would be located

underground, and there would be no at-grade crossings constructed as part of these alternatives.

5.1.5.1 Acquisition

The Fully Underground LRT Alternative would require acquisition of private property for additional right-of-way. The tracks on 2nd Street would veer north through a new station located beneath private property on the block bounded by Central Avenue, Alameda Street, 1st Street, and 2nd Street. This block is currently occupied entirely by retail and restaurant businesses.

Metro has identified the entire block for acquisition to stage construction and build a new underground station, station entrances, and ancillary facilities. This block could potentially be used to launch tunnel boring machines and transport material from the tunnels. Metro intends to maintain some of the existing businesses acquired on Central Avenue between 1st and 2nd Streets that are not directly impacted by construction activities. Acquisition of the entire block represents a worst-case scenario. However, no impacts to parklands or recreational resources would occur.

Potential reductions in acquisition on this block may occur based on further engineering analysis during the preliminary engineering and final design stages. Acquisition of part of the vacant parcel on the northeast corner of 1st and Alameda Streets would also be needed for tunnel and portal construction. Additionally, the Fully Underground LRT Alternative – Little Tokyo Variation 2 would require acquisition of small vacant portions of two parcels on the south side of 1st Street between Hewitt and Garey Streets. None of these acquisitions would affect or impede access to any parklands or recreational resources. In addition, property acquisition could be needed for pedestrian entrances to stations on Flower Street north of 5th Street, southwest of the intersection of 2nd and Hope Streets, and on 2nd Street between Broadway and Spring Street.

Neither Fully Underground LRT Alternative – Little Tokyo Variations 1 or 2 would result in a direct or indirect impact (i.e., acquisition or easement) to any parkland or recreational resource. Therefore, there would be no significant adverse impact.

No Section 4(f) resources are located adjacent to the areas needed for construction or operation of these alternatives. Therefore, there would be no direct or indirect significant adverse impacts on access to Section 4(f) lands.

No current and reasonably foreseeable related actions/projects would involve direct or indirect adverse impacts on parklands or recreational resources. Therefore, no cumulative impacts would occur under either alternative.

Table 5-3. Parklands and Recreational Resources Within 0.25 Miles of the Proposed Fully Underground LRT Alternative – Little Tokyo Variation 1 and Fully Underground LRT Alternative – Little Tokyo Variation 2

Map No ¹	Name	Location	Proximity to Alignment (miles)	Within 1/4 mile of station	Land Acquisition	Loss of street parking	vehicle	Barrier to Pedestrian Access			
Parkla	Parklands										
1	Grand Hope Park	919 S Grand Avenue	0.16	Yes	No	No	No	No			
2	Pershing Square	532 S Olive Street	0.24	Yes	No	No	No	No			
3	City Hall South Lawn Park	200 N Spring Street	0.14	Yes	No	No	No	No			
4	Civic Center Mall	Block bounded by S Hill Street, S Grand Avenue, W 1st Street, and W Temple Street	0.14	Yes	No	No	No	No			
5	Los Angeles Plaza Park	125 Paseo de la Plaza	0.25	No	No	No	No	No			
Museums											
1	Museum of Contemporary Art (MOCA)	250 S Grand Avenue	0.09	Yes	No	No	No	No			

Table 5-3. Parklands and Recreational Resources Within 0.25 Miles of the Proposed Fully Underground LRT Alternative – Little Tokyo Variation 1 and Fully Underground LRT Alternative – Little Tokyo Variation 2

Map No ¹	Name	Location	Proximity to Alignment (miles)	Within 1/4 mile of station	Land Acquisition	Loss of street parking	Affect vehicle access	Barrier to Pedestrian Access
2	The Geffen Contemporary at MOCA	152 N Central Avenue	0.09	Yes	No	Yes	Yes²	Yes²
4	El Pueblo de Los Angeles State Historical Monument	500 Block of N Main Street	0.20	No	No	No	No	No
5	Japanese American National Museum	369 E 1 st Street	0.02	Yes	No	Yes	Yes²	Yes²
6	Museum of Neon Art (MONA)	136 W 4 th Street	0.26	No	No	No	No	No
Recre	ational Facilities	3	1	1		1		
1	The Walt Disney Concert Hall	111 S Grand Avenue	0.06	Yes	No	Yes²	No	No
2	Union Center for the Arts	120 Judge John Aiso Street	0.14	Yes	No	No	No	No
4	Maryknoll Shotokan Karate Club	222 S Hewitt Street	0.10	Yes	No	No	No	No

Table 5-3. Parklands and Recreational Resources Within 0.25 Miles of the Proposed Fully Underground LRT Alternative — Little Tokyo Variation 1 and Fully Underground LRT Alternative — Little Tokyo Variation 2

Map No ¹	Name	Location	Proximity to Alignment (miles)	Within 1/4 mile of station	Land Acquisition	Loss of street parking	Affect vehicle access	Barrier to Pedestrian Access
5	Japanese American Cultural and Community Center	244 S San Pedro Street, Suite 505	0.07	Yes	No	No	No	No
6	Dorothy Chandler Pavilion	135 N Grand Avenue	0.14	Yes	No	No	No	No
7	Mark Taper Forum	135 N Grand Avenue	0.25	Yes	No	No	No	No

Source: CDM 2009

5.1.5.2 Access

The Fully Underground LRT Alternative – Little Tokyo Variations 1 and 2 alignments would not affect surface traffic or pedestrian circulation except at the intersection of 1st and Hewitt Streets, where the alignment would prevent cars and pedestrians from crossing 1st Street. Pedestrians and automobiles would still be able to cross nearby at Vignes Street. Consequently, vehicular circulation patterns along downtown streets adjacent to most of the alignment would continue to operate as they do today.

Since a majority of construction and operation of the two alternatives would occur underground, potential direct and indirect impacts to vehicle or pedestrian access to parklands and recreational resources would be minimal. Construction associated with the Flower/5th/4th Street station could temporarily affect pedestrian access along a portion of Maguire Gardens. Operation of this alternative would not adversely impact access to parklands or recreational resources. In fact, as with the At-Grade Emphasis LRT Alternative and Underground Emphasis LRT Alternative, operation would be beneficial by increasing pedestrian access (via the stations) to these parklands and recreational resources.

¹ Map numbers correspond to Figure 4-4.

² Temporary construction-related effects.

During construction, both of the Fully Underground LRT Alternatives may require temporary closure of three bus loading zone spaces on Alameda Street adjacent to the Japanese American National Museum. The museum staff has indicated that many visitors arrive via school buses that unload in these spaces. However, additional bus loading zone spaces are available in front of the museum on 1st Street, and temporary alternate loading spaces could be identified at other locations in close proximity to the museum entrance during construction. Access to the museum's loading dock would be maintained.

No Section 4(f) resources are located adjacent to the areas needed for construction or operation of this alternative. Therefore, no direct or indirect adverse impacts on access to Section 4(f) lands would occur.

No current or reasonably foreseeable related actions/projects would involve direct or indirect adverse impacts on parklands or recreational resources. Therefore, no cumulative impacts would occur under Fully Underground LRT Alternative – Little Tokyo Variations 1 or 2.

5.1.5.3 Parking

Parking impacts of the Fully Underground LRT Alternative – Little Tokyo Variations 1 and 2 would be identical to the Underground Emphasis LRT Alternative except in the vicinity of 1st and Alameda Streets. Here, existing on-street parking and loading spaces would be maintained because the two Fully Underground LRT Alternatives would not include an underpass or pedestrian bridge.

No Section 4(f) resources are located adjacent to the areas needed for construction or operation of this alternative. Therefore, no direct or indirect adverse impacts on access to Section 4(f) lands would occur.

No current or reasonably foreseeable related actions/projects are anticipated to involve direct or indirect significant adverse impacts on parklands or recreational resources. Therefore, no cumulative impacts would occur under either alternative.

5.2 Public Services and Religious Facilities

5.2.1 No Build Alternative

The No Build Alternative would maintain existing transit service through the year 2035. No new transit infrastructure would be built aside from projects currently under construction or identified in Metro's *2009 Long Range Transportation Plan*. Therefore, public facilities would not be affected by the proposed project.

The No Build Alternative would not result in significant adverse impacts on public services and religious facilities (including emergency response times or access). No cumulative

impacts would occur under the No Build Alternative because no significant direct and indirect adverse impacts would occur.

5.2.2 TSM Alternative

The TSM Alternative would include the provisions of the No Build Alternative and add two shuttle bus routes to provide a transit link between 7th Street/Metro Center and Union Stations. The Upper Grand Shuttle Bus Route would be along Grand Avenue and Temple and Los Angeles Streets and the Lower Grand Shuttle Bus Route would be along Figueroa, Flower, 2nd, 3rd, and Alameda Streets. Shuttle buses would use existing bus-only lanes, where available, and peak hour bus-only lanes would be created where possible by restricting parking on streets that do not already have dedicated all-day bus lanes. Stops would be located every two or three blocks to provide adequate coverage of the project service area. As shown in Figure 4-4, the TSM Alternative would be operated within public rights-of-way (i.e., streets).

Improvements associated with the TSM Alternative would add additional buses along the proposed routes. These additional buses would not have a significant adverse direct impact on public services and religious facilities. Even though the TSM Alternative improvements would require very minimal construction, operation of additional buses along the proposed routes could result in an indirect impact on traffic. However, this would not have a significant adverse impact on traffic.

Construction and operation of the TSM Alternative would not have significant adverse direct or indirect impacts on public services and religious facilities. No cumulative impacts would occur from the TSM Alternative because no significant direct and indirect adverse impacts would occur.

5.2.3 At-Grade Emphasis LRT Alternative

Table 5-4 summarizes the impacts to public facilities located within 0.25 miles of the At-Grade Emphasis LRT Alternative. The At-Grade Emphasis LRT Alternative would use a combination of at-grade and underground tracks along Temple, Main, Los Angeles, 2nd, and Flower Streets.

5.2.3.1 Acquisition

The At-Grade Emphasis LRT Alternative would require property acquisitions and easements to create sufficient right-of-way for the tracks along the alignment, at-grade stations, and entrances to the underground stations. In addition, the proposed at-grade stations on Main Street north of 1st Street and on Los Angeles Street north of 1st Street would require acquisition of additional right-of-way. Pedestrian entrances to proposed underground stations on Flower Street south of 5th Street and southwest of 2nd Street and Hope Streets would not require acquisition, only possible easements. The At-Grade Emphasis LRT Alternative would result in a direct impact (i.e., permanent partial take) to portions of the Los Angeles City Hall East/Annex and Parker Center properties for the Main Street and Los Angeles Street stations.

Construction of the Flower/6th/5th Street station would require temporary use of the sidewalk for construction staging adjacent to the Los Angeles Central Library along the portion known as the Maguire Gardens. No acquisition associated with the Central Library facility is proposed and construction staging would not impact the library building. Portions of the City Hall East/Annex and Parker Center properties that would be permanently acquired would not result in a significant adverse effect on the buildings or the function of the sites.

Construction and operation of the At-Grade Emphasis LRT Alternative would not have significant adverse direct or indirect impacts related to acquisitions and easements on public services and religious facilities. No cumulative impacts to public services and religious facilities would occur under the At-Grade Emphasis LRT Alternative because no significant direct and indirect adverse impacts would occur.

Table 5-4. Public Services and Religious Facilities
Within 0.25 Miles of the Proposed At-Grade Emphasis LRT Alternative

Map No ¹	Name	Location	Proximity to Alignment (miles)		Land Acquisition	Loss of street parking	Affect vehicle access	Barrier to Pedestrian Access		
Police Stations ³										
1	LAPD Parker Center	150 N Los Angeles Street	0.00	Yes	Yes	Yes	Yes²	Yes²		
2	New LAPD Headquarters	100 W 1 st Street	0.01	Yes	No	No	No	Yes²		
4	LA Federal Metropolitan Detention Center	535 N Alameda Street	0.10	Yes	No	No	No	No		
Fire S	tations	I		I						
1	LAFD Station #3	108 N Fremont Avenue	0.25	Yes	No	No	No	No		
2	LAFD Station #4	450 E	0.20	Yes	No	No	No	No		



Table 5-4. Public Services and Religious Facilities Within 0.25 Miles of the Proposed At-Grade Emphasis LRT Alternative

Map No ¹	Name	Location	Proximity to Alignment (miles)		Land Acquisition	Loss of street parking	vehicle	Barrier to Pedestrian Access
		Temple						
		Street						
Librar	ies							
1	Little Tokyo Branch Public Library	203 S Los Angeles Street	0.02	Yes	No	Yes	No	No
2	Los Angeles County Law Library	301 W 1 st Street	0.13	Yes	No	No	No	No
3	Los Angeles Central Library	630 W 5 th Street	0.09	Yes	No	No	No	No
5	United States Court Library	312 N Spring Street, #G8	0.08	Yes	No	No	No	No
Gover	nment Offices				l			
la	Los Angeles City Hall	200 N Spring Street	0.03	Yes	No	Yes	Yes²	Yes²
1b	City Hall East/Annex	200 N. Main Street	0.00	Yes	Yes	Yes	Yes	Yes²
2	Los Angeles County Archives & Records	222 N Hill Street	0.11	Yes	No	No	No	No



Table 5-4. Public Services and Religious Facilities Within 0.25 Miles of the Proposed At-Grade Emphasis LRT Alternative

Map No ¹	Name	Location	Proximity to Alignment (miles)		Land Acquisition	Loss of street parking	vehicle	Barrier to Pedestrian Access
3	Los Angeles Superior Courthouse	110 N Grand Avenue	0.15	Yes	No	No	No	No
4	Los Angeles Superior Courthouse	111 N Hill Street	0.15	Yes	No	No	No	No
5	State of California Administrative Offices	300 S Spring Street	0.13	Yes	No	No	No	No
7	Former Site of State of California Department Offices (Planned Federal Courthouse Site)	107 S Broadway	0.09	Yes	No	No	No	No
8	United States Federal Government Offices	251 S Olive Street	0.09	Yes	No	No	No	No
9	United States Federal Building (Roybal Center)	255 E Temple Street	0.01	Yes	No	Yes	Yes²	Yes ²
10	United States Federal Courthouse	312 N Spring Street	0.06	Yes	No	No	No	No



Table 5-4. Public Services and Religious Facilities Within 0.25 Miles of the Proposed At-Grade Emphasis LRT Alternative

Map No ¹	Name	Location	Proximity to Alignment (miles)		Land Acquisition	Loss of street parking	vehicle	Barrier to Pedestrian Access
11	CALTRANS – District 7	100 S Main Street	0.02	Yes	No	Yes²	Yes²	Yes²
12	Los Angeles Superior Courthouse	210 W Temple Street	0.10	No	No	No	No	No
13	Kenneth Hahn Hall of Administration	500 W Temple Street	0.25	No	No	No	No	No
Medic	cal Facilities	l						
1	Veterans Administration Los Angeles Ambulatory Care Center	351 E Temple Street	0.02	Yes	No	Yes	Yes²	Yes²
Religi	ous Facilities	L						
1	Third Church of Christ Scientist	730 S Hope Street	0.10	Yes	No	No	No	No
2	Higashi Honganji Buddhist Temple	505 E 3 rd Street	0.13	Yes	No	No	No	No
3	Koyasan Buddhist Temple	342 E 1 st Street	0.18	Yes	No	No	No	No
4	Union Church of Los Angeles	401 E 3 rd Street	0.19	Yes	No	No	No	No

Table 5-4. Public Services and Religious Facilities Within 0.25 Miles of the Proposed At-Grade Emphasis LRT Alternative

Map No ¹	Name	Location	Proximity to Alignment (miles)		Land Acquisition	Loss of street parking	vehicle	Barrier to Pedestrian Access
5	Centenary United Methodist Church	300 S Central Avenue	0.22	Yes	No	No	No	No
6	St. Francis Xavier Chapel Japanese Catholic Center	222 S Hewitt Street	0.19	Yes	No	No	No	No
7	Zenshuji Soto Mission	123 S Hewitt Street	0.12	Yes	No	No	No	No
9	Jodo Shu North America Buddhist	442 E 3 rd Street	0.13	Yes	No	No	No	No
10	Vision Full Gospel Church	420 S Grand Avenue	0.15	Yes	No	No	No	No
11	Church Federation of Southern California	401 E 3 rd Street	0.13	Yes	No	No	No	No

Source: CDM 2009

¹ Map numbers correspond to Figure 4-6.

² Temporary construction-related effects.

The Central Community Police Station of the Central Bureau serves the project area, but is not located within 0.25 miles of the proposed project.

5.2.3.2 Access

Vehicular and pedestrian crossings would be limited to traffic signal-controlled intersections for the at-grade segments of the At-Grade Emphasis LRT Alternative. Signal phasing would be modified to provide adequate green time for the LRT vehicles to cross safely. Access to existing parking structures, parking lots, loading docks, and commercial frontage would be affected by the at-grade LRT facilities.

Left-turn parking ingress and egress is presently allowed at many downtown sites. The atgrade LRT facilities would eliminate uncontrolled mid-block left-turns, thus modifying existing approach and departure traffic patterns.

The proposed At-Grade Emphasis LRT alignment would travel at-grade along 2nd Street, and this street would be dedicated as a transit-only roadway between the 2nd Street tunnel and Los Angeles Street. This segment of 2nd Street would be closed to through traffic and provide only emergency vehicle access and local access to adjacent properties.

A vehicular underpass and a pedestrian overpass are proposed along Alameda Street to avoid potential conflicts between rail, vehicular, and pedestrian traffic, and to minimize delays at the intersection of Temple and Alameda Streets. Through traffic on Alameda Street would operate unimpeded without being stopped or delayed at the intersection. In addition, a one-lane, southbound, at-grade frontage road would be provided along Alameda Street to maintain access to the businesses and properties on the west side of the street.

During construction, the At-Grade Emphasis LRT Alternative would potentially impact (directly and indirectly) pedestrian and vehicle ingress and egress associated with public services and religious facilities along the entire at-grade alignment. Discrete locations along the alignment that could experience modified pedestrian and vehicle access during construction and operation include LAPD's Parker Center, Caltrans, Los Angeles City Hall and City Hall East/Annex, U.S. Federal Government Building (Roybal Center), Los Angeles Ambulatory Care Center, and the Little Tokyo Branch Public Library.

The At-Grade Emphasis LRT Alternative would also involve modifications to the intersection of Temple and Alameda, one block from LAFD Station #4. This could require re-routing of emergency vehicles, but Metro will attempt to avoid or minimize impacts to emergency response times. Further consultation with LAFD will be needed to determine the extent of this impact.

Standard specifications and traffic work plans would be developed to lessen potential construction impacts on emergency service providers by reducing potential impacts on emergency response times. Potential impacts on other public services and religious facilities during construction would be temporary and therefore would not be considered significant.

Although vehicle and pedestrian access during operation—particularly along Main, Los Angeles, 2nd, and Alameda Streets, and Temple Street near Alameda Street—would be modified, the At-Grade Emphasis LRT Alternative includes elements that would minimize conflicts between rail, vehicular, and pedestrian traffic, and minimize delays at intersections. In addition, modification of pedestrian access during operation of the alternative would be beneficial because the proposed project would increase access to these facilities. Therefore, the effect on vehicle or pedestrian access to and from public services and religious facilities would not be significant.

Reasonably foreseeable related actions/projects under construction at the same time as the proposed project – (years 2014 to 2018) would not involve a direct or indirect adverse impact on public services and religious facilities, including the Children's Museum and Art Park, Block 8, Vibiana Phase II, the Federal Courthouse, and the Grand Phases I-III. As with the proposed project, these projects would be required to coordinate with, as well as prepare and submit traffic work plans to, the City of Los Angeles Department of Transportation (LADOT). LADOT would review and coordinate potential access issues associated with construction and operation of the proposed project and other projects. Therefore, cumulative impacts would not be significant under the At-Grade Emphasis LRT Alternative.

5.2.3.3 Parking

Construction of at-grade tracks along 2nd Street and the need for adequate street widths to provide local access lanes would eliminate existing on-street parking and loading spaces. This potential loss of parking may result in spillover to adjacent streets if parking on these streets is readily available.

Under the At-Grade Emphasis LRT Alternative, a total of 80 on-street parking spaces would be eliminated, with 28 of those spaces located on 2nd Street between Hill and Los Angeles Streets. Recent restriping by the City of Los Angeles to incorporate left-turn pockets has reduced the number of parking spaces potentially lost under this project alternative. All of the eliminated parking spaces would be in the Civic Center, Historic Core, and Financial District areas. No on-street parking would be displaced in the community of Little Tokyo. Of the total 80 parking spaces eliminated, 12 spaces would be lost along the south side of Temple Street west of Alameda Street due to the proposed underpass. Mitigation measures would be considered, including providing off-street parking facilities to replace the eliminated curb spaces.

Construction of the At-Grade Emphasis LRT Alternative would potentially impact (directly and indirectly) on-street parking near public services and religious facilities along the entire atgrade alignment. Specific locations along the alignment that could potentially experience direct and indirect on-street parking impacts during construction and operation of this alternative include LAPD's Parker Center, Los Angeles City Hall and City Hall East/Annex, U.S. Federal Building (Roybal Center), Caltrans, Los Angeles Ambulatory Care Center, and the Little Tokyo Branch Public Library. In some instances, the potential impacts to on-street

parking during construction would be localized and temporary. In other locations (i.e., portions of 2^{nd} and Temple Streets), on-street parking would be eliminated for both construction and operation of the proposed project.

Although the At-Grade Emphasis LRT Alternative would impact on-street parking, impacts to off-street parking would be minimal because the number of spaces eliminated is small compared to other parking available (on- and off-street) throughout the downtown area. In addition, the reduction in on-street parking would be balanced by the benefit that the proposed transit system would provide to downtown access. Therefore, the effect on public services and religious facilities related to potential impacts on parking would not be adverse or significant.

There are several reasonably foreseeable related actions/projects that would involve direct or indirect adverse impacts on public services and religious facilities in the area. As with the proposed project, these projects would be required to coordinate with, as well as prepare and submit traffic work plans to, LADOT. LADOT would review and coordinate potential parking issues associated with construction and operation of the proposed project and other projects. Therefore, cumulative impacts would not be significant from the At-Grade Emphasis LRT Alternative.

5.2.4 Underground Emphasis LRT Alternative

Table 5-5 summarizes potential impacts to public services and religious facilities located within 0.25 miles of the Underground Emphasis LRT Alternative. The Underground Emphasis LRT Alternative would have a single at-grade crossing at the intersection of 1st and Alameda Streets; the rest of the route would be constructed underground.

5.2.4.1 Acquisition

The Underground Emphasis LRT Alternative would require acquisition of private property to create adequate right-of-way for the proposed alignment. The alignment would have a single at-grade crossing at the intersection of 1st and Alameda Streets. This at-grade crossing would require property acquisition at the intersection.

Tracks on 2nd Street would veer north through a new portal located on private property; therefore, acquisition of part of the block bounded by Central Avenue, Alameda Street, 1st Street, and 2nd Street would be required. This block is currently occupied entirely by retail and restaurant businesses. No other acquisitions would be needed for the LRT tracks because the rest of the route would be underground.

The Underground Emphasis LRT Alternative would require acquisitions for pedestrian entrances to stations on Flower Street north of 5th Street, southwest of the intersection of 2nd and Hope Streets, and on 2nd Street either between Broadway and Spring Street or between

Main and Los Angeles Streets. Construction staging associated with the 2nd Street station - Broadway Option could potentially result in a temporary direct impact (i.e., easement) to a portion of the new LAPD headquarters property. The 2nd Street station – Los Angeles Street Option could potentially result in a direct impact (i.e., permanent partial take or temporary easement) to a portion of the new LAPD headquarters (easement for construction staging), Caltrans building (partial take for station entrance), and the Little Tokyo Branch Library (partial take for station plaza). The acquisition could also have an indirect impact to access and on-street parking along 2nd Street used by patrons of those facilities.

The minimal portion of the properties acquired would not result in a significant adverse effect on the buildings or the function of sites associated with public services or religious facilities. Therefore, the construction and operation of the Underground Emphasis LRT Alternative would not have a significant adverse direct or indirect impact on public services or religious facilities. No cumulative impacts would occur from the Underground Emphasis LRT Alternative because no significant direct or indirect adverse impacts would occur.

Table 5-5. Public Services and Religious Facilities Within 0.25 Miles of the Proposed Underground Emphasis LRT Alternative Мар **Proximity** Within Land Loss of Affect Name Location Barrier to 1/2 mile No Acquisition support vehicle Pedestrian to of Alignment ing access Access (miles) station street parking Police Stations² 150 N Los LAPD Parker 0.14 Yes Nο No Nο Nο Center Angeles Street New LAPD 100 W 1st Yes⁴ Yes⁴ Yes⁴ 0.01 Yes⁴ 2 Yes Headquarters Street LA Federal 535 N 0.20 Yes Νo Nο No Νo Metropolitan Alameda Detention Street Center Fire Stations 1 LAFD Station 108 N 0.25 Yes Nο Nο No No

Table 5-5. Public Services and Religious Facilities Within 0.25 Miles of the Proposed Underground Emphasis LRT Alternative

Map No ¹	Name	Location	Proximity to Alignment (miles)	Within ¼ mile of station	Land Acquisition	Loss of support ing street parking		Barrier to Pedestrian Access
	#3	Fremont Avenue						
2	LAFD Station #4	450 E Temple Street	0.15	Yes	No	No	No	No
Librari	es							
1	Little Tokyo Branch Public Library	203 S Los Angeles Street	0.09	Yes	Yes⁴	Yes⁴	Yes⁴	Yes⁴
2	Los Angeles County Law Library	301 W 1 st Street	0.13	Yes	No	No	No	No
3	Los Angeles Central Library Bldg	630 W 5 th Street	0.09	Yes	No	No	No	No
Govern	ment Offices				<u> </u>			
la	Los Angeles City Hall	200 N Spring Street	0.20	Yes	No	No	No	No
16	City Hall East/Annex	200 N. Main Street	0.11	Yes	No	No	No	No
2	Los Angeles County Archives & Records	222 N Hill Street	0.25	Yes	No	No	No	No

Table 5-5. Public Services and Religious Facilities Within 0.25 Miles of the Proposed Underground Emphasis LRT Alternative

Map No ¹	Name	Location	Proximity to Alignment (miles)	Within 1/4 mile of station	Land Acquisition	Loss of support ing street parking	Affect vehicle access	Barrier to Pedestrian Access
3	Los Angeles Superior Courthouse	110 N Grand Avenue	0.15	Yes	No	No	No	No
4	Los Angeles Superior Courthouse	111 N Hill Street	0.15	Yes	No	No	No	No
5	State of California Administrative Offices	300 S Spring Street	0.13	Yes	No	No	No	No
7	Former Site of State of California Department Offices (Planned Federal Courthouse Site)	107 S Broadway	0.09	Yes	No	No	No	No
8	United States Federal Government Offices	251 S Olive Street	0.09	Yes	No	No	No	No
9	United States Federal Building (Roybal Center)	•	0.23	Yes	No	No	No	No

Table 5-5. Public Services and Religious Facilities Within 0.25 Miles of the Proposed Underground Emphasis LRT Alternative

Map No ¹	Name	Location	Proximity to Alignment (miles)	Within ¼ mile of station	Land Acquisition	Loss of support ing street parking	Affect vehicle access	Barrier to Pedestrian Access		
11	Caltrans – District 7	100 S Main Street	0.01	Yes	Yes⁴	Yes⁴	Yes⁴	Yes⁴		
12	Los Angeles Superior Courthouse	210 W Temple Street	0.23	No	No	No	No	No		
13	Kenneth Hahn Hall of Administration	500 W Temple Street	0.23	No	No	No	No	No		
Medica	Medical Facilities									
1	Veterans Administration Los Angeles Ambulatory Care Center	351 E Temple Street	0.17	Yes	No	No	No	No		
Religio	us Facilities									
1	Third Church of Christ Scientist	730 S Hope Street	0.10	Yes	No	No	No	No		
2	Higashi Honganji Buddhist Temple	505 E 3 rd Street	0.13	Yes	No	No	No	No		
3	Koyasan Buddhist Temple	342 E 1 st Street	0.05	Yes	No	No	No	No		

Table 5-5. Public Services and Religious Facilities Within 0.25 Miles of the Proposed Underground Emphasis LRT Alternative

Map No ¹	Name	Location	Proximity to Alignment (miles)	Within ¼ mile of station	Land Acquisition	Loss of support ing street parking	vehicle access	Barrier to Pedestrian Access
4	Union Church of Los Angeles	401 E 3 rd Street	0.12	Yes	No	No	No	No
5	Centenary United Methodist Church	300 S Central Avenue	0.22	Yes	No	No	No	No
6	St. Francis Xavier Chapel Japanese Catholic Center	222 S Hewitt Street	0.19	Yes	No	No	No	No
7	Zenshuji Soto Mission	123 S Hewitt Street	0.13	Yes	No	No	No	No
8	Nishi Hongwanji Buddhist Temple	815 E 1 st Street	0.20	Yes	No	No	No	No
9	Jodo Shu North America Buddhist	442 E 3 rd Street	0.13	Yes	No	No	No	No
10	Vision Full Gospel Church	420 S Grand Avenue	0.15	Yes	No	No	No	No

Table 5-5. Public Services and Religious Facilities Within 0.25 Miles of the Proposed Underground Emphasis LRT Alternative

Map No ¹	Name		Proximity to Alignment (miles)	¼ mile		Loss of support ing street parking		Barrier to Pedestrian Access
11	Church Federation of Southern California	401 E 3 rd Street	0.13	Yes	No	No	No	No

Source: CDM 2009

5.2.4.2 Access

The Underground Emphasis LRT Alternative alignment would not affect surface traffic or pedestrian circulation except at the intersection of Alameda and 1st Streets, where the LRT alignment would operate at-grade. Consequently, vehicular circulation patterns along downtown streets adjacent to most of the alignment would continue to operate in their current traffic flow patterns.

Future roadway levels of service for this alternative would be the same as the No Build and TSM Alternatives except potentially at the intersection of Alameda and 1st Streets. A vehicular underpass and pedestrian overpass would be proposed at this intersection to separate the heavy traffic volumes along Alameda Street from rail traffic and minimize delays.

The proposed underpass would result in uninterrupted flow along Alameda Street in the north and south directions between 2nd and Temple Streets. In addition, at-grade frontage roads would be provided along both sides of Alameda Street south of the intersection, and on the southbound side of the street north of the intersection to maintain access to adjacent businesses and properties. A full northbound frontage road is infeasible because of the location of the rail tracks and the Little Tokyo/Arts District Station on the east side of Alameda Street. Instead, motorists traveling north along this frontage road would have to make a right turn on 1st Street to get back to 2nd Street for through, northbound travel.

¹ Map numbers correspond to Figure 4-7.

² The Central Community Police Station of the Central Bureau serves the project area, but is not located within 0.25 miles of the proposed project.

³ There are no LAFD stations located within 0.25 miles of the proposed project, but five stations serve the area (Fire Stations #3, #4, #9, #10, and #11).

⁴ Temporary construction-related effects.

The new underpass at 1st and Alameda Streets may facilitate emergency vehicle travel through the area, thus shortening trip times. For example, fire trucks from LAFD Station #4 would no longer have to negotiate cross-traffic at 1st Street when traveling south on Alameda Street.

The construction and operation of the Underground Emphasis LRT Alternative would occur mostly underground, and therefore significant adverse impacts to vehicle or pedestrian access to public services and religious facilities would not occur. However, construction of the proposed 2nd Street station – Los Angeles Street Option could temporarily modify and potentially affect pedestrian and vehicular access at the site of the new LAPD headquarters, Caltrans, and the Little Tokyo Branch Public Library.

Operation of this station would result in beneficial effects on pedestrian access because it would increase access to these facilities. In addition, no significant adverse impacts to vehicle access would occur. Therefore, the effect on vehicle or pedestrian access to and from public services and religious facilities would not be significant. No cumulative impacts would occur under the Underground Emphasis LRT Alternative because no direct or indirect significant adverse impacts would occur.

5.2.4.3 Parking

The proposed alignment for this alternative would be mostly underground, and thus would result in the loss of only a few on-street public parking spaces along Flower and Alameda Streets. The proposed underpass at 1st and Alameda Streets would result in the loss of 10 existing on-street parking spaces along the east side of Alameda Street near the intersection, including three bus tour loading spaces on the west side of the street. Approximately 20 on-street spaces would be displaced by this reconfiguration.

Construction of the Underground Emphasis LRT Alternative would temporarily displace parking spaces along the alignment for the duration of construction in discrete locations. In particular, construction of the proposed 2nd Street station – Los Angeles Street Option could temporarily modify and affect on-street parking along 2nd Street in the vicinity of the Caltrans building, new LAPD Headquarters, and Little Tokyo Branch Public Library.

If the proposed station requires modification of on-street parking during operation of the alternative, the loss of on-street parking would be minimal and not significant due to the low number of spaces being taken and availability off-street parking in the area. In addition, potential parking access impacts of the project would be balanced by an increase in non-automobile-related access that would be provided by the new transit system to the Little Tokyo Branch Public Library. Therefore, no direct or indirect potential impacts to public services or religious facilities would occur due to changes in available on-street parking.

No cumulative impacts would occur under the Underground Emphasis LRT Alternative because no direct or indirect significant adverse impacts would occur.

5.2.4.4 Design Options

The Underground Emphasis LRT Alternative includes the following two design options:

- 2nd Street station Broadway Option: This option would include an underground station on 2nd Street between Broadway and Spring Street.
- 2nd Street station –Los Angeles Street Option: This option would include an underground station on 2nd Street between Main and Los Angeles Streets.

The 2nd Street station – Broadway Option has the potential to result in a direct impact (i.e., easement) to a portion of the new LAPD headquarters property. The 2nd Street – Los Angeles Street option would require acquisition of a temporary easement from a portion of the new LAPD headquarters, Caltrans building, and a small plaza area adjacent to the Little Tokyo Branch Library (both permanent partial takes). The direct impacts would not be significant and would not affect the function of the services provided to the public. Construction and operation of the Underground Emphasis LRT Alternative would cause no significant direct or indirect adverse impacts to public services or religious facilities due to acquisition, access, or parking associated with the two design options.

5.2.5 Fully Underground LRT Alternative – Little Tokyo Variation 1 and Fully Underground LRT Alternative – Little Tokyo Variation 2

Table 5-6 summarizes the potential impacts to public services and religious facilities located within 0.25 mile of Fully Underground LRT Alternative – Little Tokyo Variations 1 and 2. The routes of these alternatives are entirely underground, and no at-grade crossings would be constructed.

5.2.5.1 Acquisition

The Fully Underground LRT Alternatives would require acquisition of private property for additional right-of-way. The tracks on 2nd Street would veer north to a new station located beneath private property on the block bounded by Central Avenue, Alameda Street, 1st Street, and 2nd Street. This block is currently occupied entirely by retail and restaurant businesses.

Metro has identified the entire block for acquisition to stage construction and build a new underground station, station entrances, and ancillary facilities. This block is one of two possible launching sites being considered for the tunnel boring machines and transporting material from the tunnels. Metro intends to maintain the existing businesses acquired along Central Avenue between 1st and 2nd Streets that are not directly impacted by construction activities, except for Café Cuba and potentially Starbucks. Acquisition of this block would represent a worst-case scenario. However, no impacts to public services or religious facilities would occur.

Acquisition on this block may be reduced based on further engineering analysis during the preliminary engineering and final design stages. No additional impacts to public services or religious facilities would occur.

Acquisition of part of the vacant parcel on the northeast corner of 1st and Alameda Streets would be needed for tunnel and portal construction. The Fully Underground LRT Alternative – Little Tokyo Variation 2 would also require acquisition of small vacant portions of two parcels on the south side of 1st Street between Hewitt and Garey Streets. None of these acquisitions would affect or impede access to any public services or religious facilities.

Property acquisition could be needed for pedestrian entrances to stations on Flower Street north of 5^{th} Street, southwest of the intersection of 2^{nd} and Hope Streets, and on 2^{nd} Street between Broadway and Spring Street. Construction staging for the 2^{nd} Street/Broadway station could potentially result in a temporary direct impact (i.e., easement) to a portion of the new LAPD headquarters property. The acquisition could also have an indirect impact to access and on-street parking along 2^{nd} Street used by people traveling to the headquarters.

The portion of the properties acquired would not result in a significant adverse effect on the buildings or the function of the sites associated with public services or religious facilities. Therefore, construction and operation of the Fully Underground LRT Alternative – Little Tokyo Variations 1 or 2would not have a significant adverse direct or indirect impact on public services or religious facilities. No cumulative impacts would occur from either alternative because no significant direct or indirect adverse impacts would occur.

Map No¹	Name	Location	Proximity to Alignment (miles)	Within ¼ mile of station	Land Acquisition	Loss of supporting street parking	Affect vehicle access	Barrier to Pedestrian Access
Police Sta	itions ²							
1	LAPD Parker Center	150 N Los Angeles Street	0.14	Yes	No	No	No	No
2	New LAPD Headquarters	100 W 1 st Street	0.01	Yes	Yes⁴	Yes⁴	Yes⁴	Yes⁴

Map No¹	Name	Location	Proximity to Alignment (miles)	Within ¼ mile of station	Land Acquisition	Loss of supporting street parking	Affect vehicle access	Barrier to Pedestrian Access
4	LA Federal Metropolitan Detention Center	535 N Alameda Street	0.20	Yes	No	No	No	No
Fire Statio	ons							
1	LAFD Station #3	108 N Fremont Avenue	0.25	Yes	No	No	No	No
2	LAFD Station #4	450 E Temple Street	0.15	Yes	No	No	No	No
Libraries								
1	Little Tokyo Branch Public Library	203 S Los Angeles Street	0.09	Yes	Yes⁴	Yes⁴	Yes⁴	Yes⁴
2	Los Angeles County Law Library	301 W 1 st Street	0.13	Yes	No	No	No	No
3	Los Angeles Central Library Bldg	630 W 5 th Street	0.09	Yes	No	No	No	No
Governme	ent Offices		l			1		
1a	Los Angeles	200 N Spring	0.20	Yes	No	No	No	No

Map No ¹	Name	Location	Proximity to Alignment (miles)	Within ¼ mile of station	Land Acquisition	Loss of supporting street parking	Affect vehicle access	Barrier to Pedestrian Access
	City Hall	Street						
16	City Hall East/Annex	200 N. Main Street	0.11	Yes	No	No	No	No
2	Los Angeles County Archives & Records	222 N Hill Street	0.25	Yes	No	No	No	No
3	Los Angeles Superior Courthouse	110 N Grand Avenue	0.15	Yes	No	No	No	No
4	Los Angeles Superior Courthouse	111 N Hill Street	0.15	Yes	No	No	No	No
5	State of California Administrative Offices	300 S Spring Street	0.13	Yes	No	No	No	No
7	Former Site of State of California Department Offices (Planned Federal Courthouse Site)	107 S Broadway	0.09	Yes	No	No	No	No

Map No¹	Name	Location	Proximity to Alignment (miles)	Within 1/4 mile of station	Land Acquisition	Loss of supporting street parking	Affect vehicle access	Barrier to Pedestrian Access
8	United States Federal Government Offices	251 S Olive Street	0.09	Yes	No	No	No	No
9	United States Federal Building (Roybal Center)	255 E Temple Street	0.23	Yes	No	No	No	No
11	Caltrans – District 7	100 S Main Street	0.01	Yes	Yes⁴	Yes⁴	Yes⁴	Yes⁴
12	Los Angeles Superior Courthouse	210 W Temple Street	0.23	No	No	No	No	No
13	Kenneth Hahn Hall of Adminstration	500 W Temple Street	0.23	No	No	No	No	No
Medical I	Facilities	l .			L			
1	Veterans Administration Los Angeles Ambulatory Care Center	351 E Temple Street	0.17	Yes	No	No	No	No
Religious	Facilities							

Map No¹	Name	Location	Proximity to Alignment (miles)	Within ¼ mile of station	Land Acquisition	Loss of supporting street parking	Affect vehicle access	Barrier to Pedestrian Access
1	Third Church of Christ Scientist		0.10	Yes	No	No	No	No
2	Higashi Honganji Buddhist Temple	505 E 3 rd Street	0.13	Yes	No	No	No	No
3	Koyasan Buddhist Temple	342 E 1 st Street	0.05	Yes	No	No	No	No
4	Union Church of Los Angeles	401 E 3 rd Street	0.12	Yes	No	No	No	No
5	Centenary United Methodist Church	300 S Central Avenue	0.22	Yes	No	No	No	No
6	St. Francis Xavier Chapel Japanese Catholic Center	222 S Hewitt Street	0.19	Yes	No	No	No	No
7	Zenshuji Soto Mission	123 S Hewitt Street	0.13	Yes	No	No	No	No
8	Nishi Hongwanji Buddhist Temple	815 E 1 st Street	0.20	Yes	No	No	Yes	Yes

Table 5-6. Public Services and Religious Facilities Within 0.25 Miles of the Proposed Fully Underground LRT Alternative — Little Tokyo Variation 1 and Fully Underground LRT Alternative — Little Tokyo Variation 2

Map No ¹	Name	Location	Proximity to Alignment (miles)	Within ¼ mile of station	Land Acquisition	Loss of supporting street parking	Affect vehicle access	Barrier to Pedestrian Access
9	Jodo Shu North America Buddhist	442 E 3 rd Street	0.13	Yes	No	No	No	No
10	Vision Full Gospel Church	420 S Grand Avenue	0.15	Yes	No	No	No	No
11	Church Federation of Southern California	401 E 3 rd Street	0.13	Yes	No	No	No	No

Source: CDM 2009

5.2.5.2 Access

The alignment of both Fully Underground LRT Alternatives would not affect surface traffic or pedestrian circulation except at the intersection of 1st and Hewitt Streets, where the LRT alignments would prevent pedestrians and automobiles from crossing 1st Street. This may affect routes that visitors take to Nishi Hongwanji Temple. However, alternative access would be available (Vignes Street), and this one-block detour would not significantly impede access to the Temple.

Overall, vehicular circulation patterns along downtown streets adjacent to most of the alignment would continue to operate as they currently do. The future roadway levels of service for these alternatives would be the same as the No Build and TSM alternatives.

¹ Map numbers correspond to Figure 4-8.

² The Central Community Police Station of the Central Bureau serves the project area, but is not located within 0.25 mile of the proposed project.

³ There are no LAFD stations located within 0.25 mile of the proposed project, but five stations serve the area (Fire Stations #3, #4, #9, #10, and #11).

⁴ Temporary construction-related effects.

Most of the construction and operation of these two alternatives would occur underground, and significant adverse impacts to vehicle or pedestrian access to public services or religious facilities would not occur. However, construction of the proposed 2nd/Broadway station could temporarily modify and potentially affect pedestrian and vehicular access at the new LAPD headquarters site. Operation of this station would result in beneficial effects because it would increase access for pedestrian use.

There would be no significant adverse impacts to vehicle access. Therefore, the effect on vehicle or pedestrian access to and from public services and religious facilities would not be significant. No cumulative impacts would occur with either alternative because no direct or indirect significant adverse impacts are would occur.

5.2.5.3 Parking

Parking impacts of the Fully Underground LRT Alternative – Little Tokyo Variations 1 and 2 would be identical to the Underground Emphasis LRT Alternative except in the vicinity of 1st and Alameda Streets. Here, no curb parking spaces would be removed because the two Fully Underground LRT Alternatives would not include an underpass or pedestrian bridge and the three bus tour loading spaces on the west side of Alameda would not be permanently displaced. Therefore, a total of approximately 7 on-street spaces would be displaced by the Fully Underground LRT Alternatives.

The loss of on-street parking would be minimal and not significant due to the low number of spaces being taken and available off-street parking in the area. In addition, potential parking access impacts of the project would be balanced by an increase in non-automobile-related access provided by the new transit system to the adjacent library.

Therefore, no direct or indirect potential impacts to public services or religious facilities would occur due to changes in available on-street parking. No cumulative impacts would occur under either alternative because there would be no direct and indirect significant adverse impacts.

5.3 Educational Facilities

5.3.1 No Build Alternative

The No Build Alternative would maintain existing transit service through the year 2035. No new transit infrastructure would be built aside from projects currently under construction or identified in Metro's 2009 Long Range Transportation Plan. Therefore, educational facilities within the corridor would not be affected by the No Build Alternative.

The No Build Alternative would not result in significant adverse impacts on educational facilities. No cumulative impacts would occur under the No Build Alternative because no significant direct and indirect adverse impacts would occur.

5.3.2 TSM Alternative

The TSM Alternative would include provisions of the No Build Alternative and add two shuttle bus routes to provide a link between 7th Street/Metro Center and Union Stations. The Upper Grand Shuttle Bus Route would be along Grand Avenue and Temple and Los Angeles Streets, and the Lower Grand Shuttle Bus Route would be along Figueroa, Flower, 2nd, 3rd, and Alameda Streets. Shuttle buses would use existing bus-only lanes, where available, and peak hour bus-only lanes would be created where possible by restricting parking on streets that do not already have dedicated all-day bus lanes.

Stops would be located every two or three blocks to provide adequate coverage of the project service area. As show on Figure 4-7, the TSM Alternative would be operated within public rights-of-way (i.e., streets).

Improvements associated with the TSM Alternative would require very minimal construction. Additional buses would not have a significant adverse impact on educational facilities; therefore, construction and operation of the TSM Alternative would not have significant direct or indirect impacts on educational facilities. In addition, the TSM Alternative would not have adverse direct or indirect impacts on Section 4(f) resources (i.e., public school facility opened for public recreation). No cumulative impacts would occur under the TSM Alternative because no significant direct or indirect adverse impacts would occur.

5.3.3 At-Grade Emphasis LRT Alternative

Table 5-7 summarizes potential impacts to educational facilities located within 0.25 miles of the At-Grade Emphasis LRT Alternative. This alternative would use a combination of at-grade and underground tracks along Temple, Main, Los Angeles, 2nd, and Flower Streets.

5.3.3.1 Acquisition

The At-Grade Emphasis LRT Alternative would require partial or full acquisition of properties for the tracks along the alignment, at-grade stations, and portals to the underground stations. This alternative's alignment would reduce the 2nd Street tunnel from four lanes to a minimum of one lane (potentially two lanes, pending further detailed engineering).

One travel lane and both parking lanes would be removed along 2nd Street to Los Angeles Street, which would leave a single travel lane, primarily for access to parking lots and loading zones. In addition, new right-of-way would be needed for the at-grade double tracks on Flower Street between 4th and 3rd Streets, including the intersection at 3rd and Flower Streets, and on Temple Street between Los Angeles and Alameda Streets.

Proposed at-grade single tracks would require additional right-of-way on Main and Los Angeles Streets between 2nd and Temple Streets, and on Temple and 2nd Streets between Main and Los Angeles Streets. Additional right-of-way would be required for the proposed

pedestrian entrances to stations on Flower Street south of 5th Street and southwest of 2nd and Hope Streets. In addition, the at-grade stations on Main Street north of 1st Street and on Los Angeles Street north of 1st Street would require acquisition of additional right-of-way.

The At-Grade Emphasis LRT Alternative would not result in a direct or indirect acquisition or easement impact to an educational facility. Therefore, construction and operation of the At-Grade Emphasis LRT Alternative would not have significant direct or indirect adverse impact related to acquisitions or easements on educational facilities.

No impact to a Section 4(f) resource (i.e., schools open to the public for recreation) would occur because there is no proposed direct or indirect impact on an educational facility. No cumulative impacts would occur under the At-Grade Emphasis LRT Alternative because no significant direct or indirect adverse impacts would occur.

Table 5-7. Educational Facilities Within 0.25 Miles of the Proposed At-Grade Emphasis LRT
Alternative

Map No ¹ Day Ca	Name nres and Prescho	Location	Proximity to Alignment (miles)	¼ mile	Land Acquisition	Loss of street parking	Affect vehicle access	Barrier to Pedestrian Access
3	Cal Tot Child Care Center	300 S Spring Street	0.13	Yes	No	No	No	No
4	H. Pregerson Child Care Center	255 E Temple Street	0.01	Yes	No	Yes	Yes ²	Yes²
5	Grace Lino Child Care Center	231 E 3 rd Street	0.12	Yes	No	No	No	No
6	Bright Horizons	550 S Hope Street	0.09	Yes	No	No	No	No
7	Tiny DOTs – Early Education Center	100 S Main Street	0.01	Yes	No	Yes²	Yes²	Yes²

Table 5-7. Educational Facilities Within 0.25 Miles of the Proposed At-Grade Emphasis LRT Alternative

Map No ¹	Name	Location	Proximity to Alignment (miles)	Within ¼ mile of station	Land Acquisition	Loss of street parking	vehicle	Barrier to Pedestrian Access
8	Joy Picus Child Development Center	200 N Main Street	0.00	Yes	No	Yes	Yes	Yes²
Public	High Schools	<u> </u>						
1	California Academy for Liberal Studies Early College High School	700 Wilshire Boulevard	0.07	Yes	No	No	No	No
2	Oscar de la Hoya Animo Leadership Charter High School	350 S Figueroa Street, Suite 100	0.07	Yes	No	No	No	No
College	es and Trade Sch	ools						
1	The Colburn School of Performing Arts	200 S Grand Avenue	0.02	Yes	No	No	No	No
2	The Colburn School of Conservatory Music	225 S Olive Street	0.21	Yes	No	No	No	No

Table 5-7. Educational Facilities Within 0.25 Miles of the Proposed At-Grade Emphasis LRT Alternative

Map No¹	Name	Location	Proximity to Alignment (miles)	Within ¼ mile of station	Land Acquisition	Loss of street parking	vehicle	Barrier to Pedestrian Access
3	Chicago School of Professional Psychology	617 W 7 th Street, Suite 404	0.12	Yes	No	No	No	No
5	Golden Gate University	725 S Figueroa Street, Suite 1550	0.08	Yes	No	No	No	No
6	Fashion Institute of Design & Merchandising (FIDM)	919 S Grand Avenue	0.19	Yes	No	No	No	No
7	USC (Annenberg School for Communication ; Institute for Justice and Journalism; Western Knight Center for Specialized Journalism)	300 S Grand Avenue, Suite 3950	0.02	Yes	No	No	No	No

Table 5-7. Educational Facilities Within 0.25 Miles of the Proposed At-Grade Emphasis LRT
Alternative

Map No¹	Name	Location	Proximity to Alignment (miles)	Within ¼ mile of station	Land Acquisition	Loss of street parking	vehicle	Barrier to Pedestrian Access
8	USC (Marshall School of Business; Institute for Communication Technology Management; Sports Business Institute)	444 S Flower Street, Suite 1000	0.08	Yes	No	No	No	No
10	UCLA Extension at Figueroa Courtyard	261 S Figueroa Street	0.16	Yes	No	No	No	No

Source: CDM 2009

5.3.3.2 Access

For the at-grade segments vehicular and pedestrian crossings would be limited to traffic signal-controlled intersections. Signal phasing would be modified to provide adequate green time for the LRT vehicles to cross safely. For safety reasons, no uncontrolled mid-block vehicular crossings of the tracks would be permitted.

Access to existing parking structures, parking lots, loading docks, and commercial frontage would be affected by the at-grade LRT facilities. Left-turn parking ingress and egress is presently allowed at many downtown sites. However, the at-grade LRT facilities would eliminate uncontrolled mid-block left-turns, and thus modify existing approach and departure traffic patterns.

The proposed At-Grade Emphasis LRT alignment travels at-grade along 2^{nd} Street, and it is assumed that this street would be dedicated as a transit-only roadway between the 2^{nd} Street tunnel and Los Angeles Street. This segment of 2^{nd} Street would be closed to through traffic and provide only emergency vehicle access and local access to adjacent properties.

¹ Map numbers correspond to Figure 4-10.

² Temporary construction-related effects.

This alternative includes a vehicular underpass and pedestrian overpass along Alameda Street to avoid potential conflicts between rail, vehicular, and pedestrian traffic, and minimize delays at the intersection of Temple and Alameda Streets,. Through traffic on Alameda Street would operate unimpeded without being stopped or delayed at the intersection. In addition, a one-lane, southbound, at-grade frontage road would be provided along Alameda Street to maintain access to the businesses and properties on the west side of the street.

Construction of the Alameda Street underpass under the At-Grade Emphasis LRT Alternative would potentially impact (directly and indirectly) pedestrian and vehicle access to the U.S. Federal Government Building (Roybal Center), which contains the H. Pregerson Child Care Center. In addition, construction of the couplet station along Main Street would potentially impact (directly and indirectly) pedestrian and vehicle access to the Tiny DOTs – Early Education Center and pedestrian access to Joy Picus Child Development Center. Potential impacts would be temporary (during construction) and are not considered significant.

Operation of the LRT and station along Main Street could potentially impact vehicle access to the Joy Picus Child Development Center. However, the alignment would only consist of a single LRT track and a couplet station along the roadway. Main Street is wide enough to accommodate the single track and maintain acceptable vehicular circulation. Therefore, impacts associated with vehicle access to the Joy Picus Child Development Center would be less than significant.

No adverse impact to a Section 4(f) educational resource would occur because no direct or indirect impacts on educational facilities would occur. No cumulative impacts would occur under the At-Grade Emphasis LRT Alternative because there would be no significant direct or indirect adverse impacts.

5.3.3.3 Parking

Construction of at-grade tracks along 2nd Street and the need for adequate street widths to provide local access lanes would eliminate existing on-street parking and loading spaces. This loss of parking may result in spillover to adjacent streets if parking on those streets is readily available.

The number of parking spaces potentially lost under the At-Grade Emphasis LRT Alternative would total 80, with 28 of those spaces located on 2nd Street between Hill and Los Angeles Streets. Recent restriping by the City of Los Angeles to incorporate left-turn pockets has reduced the number of parking spaces potentially lost under this project alternative. All of the parking spaces potentially lost would be in the Civic Center area. No on-street parking would be displaced in the community of Little Tokyo.

Twelve spaces would also be lost along the south side of Temple Street west of Alameda Street due to the proposed underpass. Mitigation measures would be considered, including providing off-street parking facilities to replace the lost curb spaces.

Construction and operation of the At-Grade Emphasis LRT Alternative would potentially impact on-street parking that could be used to access the U.S. Federal Government Building (Roybal Center), which contains the H. Pregerson Child Care Center, Joy Picus Child Development Center, and the Tiny DOTs – Early Education Center. The availability of various nearby off-street parking options throughout the project area would result in this impact being not adverse or significant. Furthermore, operation of the proposed project could be beneficial by providing enhanced transit access to the child care centers.

No adverse impact to a Section 4(f) educational resource would occur because there would be no direct or indirect impacts on educational facilities.

Reasonably foreseeable related actions/projects (potential projects under construction at the same time as the proposed alternative - years 2014 to 2018) are in the vicinity of the H. Pregerson Child Care Center and could cause direct and indirect impacts to the Children's Museum and Art Park, which is proposed across Temple Street from the U.S. Federal Government Building (Roybal Center). The off-street parking lot that could be eliminated by the proposed new museum is not a public lot, and potential direct or indirect impacts on parking for the child care center would not be significant. Therefore, cumulative impacts would not be significant under the At-Grade Emphasis LRT Alternative.

5.3.4 Underground Emphasis LRT Alternative

Table 5-8 summarizes potential impacts to educational facilities located within 0.25 miles of the Underground Emphasis LRT Alternative. This alternative would have a single at-grade crossing at the intersection of 1st and Alameda Streets. The rest of the route would be constructed underground.

5.3.4.1 Acquisition

The Underground Emphasis LRT Alternative would require acquisitions of private property for additional right-of-way. The alignment would have a single at-grade crossing at the intersection of 1st and Alameda Streets. The tracks on 2nd Street would veer north through a new portal; therefore, acquisition of a portion of the block bounded by Central Avenue, Alameda, 1st, and 2nd Streets would be required. The properties at this intersection are currently occupied entirely by retail and restaurant businesses. No other right-of-way acquisitions would be needed for the LRT tracks because the rest of the route would be underground. The Underground Emphasis LRT Alternative would also require acquisitions for pedestrian entrances to stations on Flower Street north of 5th Street, southwest of the

intersection of 2nd and Hope Streets, and on 2nd Street either between Broadway and Spring Street or between Main and Los Angeles Streets.

The Underground Emphasis LRT Alternative would not result in direct or indirect acquisition-related impacts to educational facilities. Therefore, the construction and operation of the Underground Emphasis LRT Alternative would not have significant direct or indirect impacts on educational facilities related to acquisitions and easements.

No adverse impacts to a Section 4(f) educational resource (schools open to the public for recreation) would occur because this alternative would have no direct or indirect impacts on educational facilities. No cumulative impacts would occur under the Underground Emphasis LRT Alternative because there would be no significant direct or indirect adverse impacts.

Table 5-8. Educational Facilities Within 0.25 Miles of the Proposed Underground Emphasis LRT Alternative

Map No¹	Name	Location	Proximity to Alignment (miles)	¼ mile	Land Acquisition	Loss of street parking	Affect vehicle access	Barrier to Pedestrian Access
Day Ca	res and Preschoo	ols						
1	Nishi Hongwanji Child Development Center	815 E 1 st Street	0.20	Yes	No	No	No	No
2	Lumbini Child Development Center	505 E 3 rd Street	0.08	Yes	No	No	No	No
3	Cal Tot Child Care Center	300 S Spring Street	0.13	Yes	No	No	No	No
5	Grace Lino Child Care Center	231 E 3 rd Street	0.11	Yes	No	No	No	No
6	Bright Horizons	550 S Hope	0.09	Yes	No	No	No	No

Table 5-8. Educational Facilities Within 0.25 Miles of the Proposed Underground Emphasis LRT
Alternative

Map No ¹	Name	Location	Proximity to Alignment (miles)	¼ mile	Land Acquisition	Loss of street parking	Affect vehicle access	Barrier to Pedestrian Access
		Street						
7	Tiny DOTs – Early Education Center	100 S Main Street	0.00	Yes	No	Yes²	Yes²	Yes²
8	Joy Picus Child Development Center	200 N Main Street	0.11	Yes	No	No	No	No
Public I	High Schools	I		1				
1	California Academy for Liberal Studies Early College High School	700 Wilshire Boulevard	0.07	Yes	No	No	No	No
2	Oscar de la Hoya Animo Leadership Charter High School	350 S Figueroa Street, Suite 100	0.07	Yes	No	No	No	No
College	s and Trade Scho	pols	1	1				
1	The Colburn School of Performing Arts	200 S Grand Avenue	0.02	Yes	No	No	No	No

Table 5-8. Educational Facilities Within 0.25 Miles of the Proposed Underground Emphasis LRT
Alternative

Map No ¹	Name	Location	Proximity to Alignment (miles)	Within ¼ mile of station	Land Acquisition	Loss of street parking	vehicle	Barrier to Pedestrian Access
2	The Colburn School of Conservatory Music	225 S Olive Street	0.05	Yes	No	No	No	No
3	Chicago School of Professional Psychology	617 W 7 th Street, Suite 404	0.12	Yes	No	No	No	No
4	Bukkyo University	442 E 3 rd Street	0.12	Yes	No	No	No	No
5	Golden Gate University	725 S Figueroa Street, Suite 1550	0.08	Yes	No	No	No	No
6	Fashion Institute of Design & Merchandising (FIDM)	919 S Grand Avenue	0.19	Yes	No	No	No	No

Table 5-8. Educational Facilities Within 0.25 Miles of the Proposed Underground Emphasis LRT
Alternative

Map No¹	Name	Location	Proximity to Alignment (miles)	¼ mile	Land Acquisition	Loss of street parking	Affect vehicle access	Barrier to Pedestrian Access
7	USC (Annenberg School for Communication ; Institute for Justice and Journalism; Western Knight Center for Specialized Journalism)	300 S Grand Avenue, Suite 3950	0.02	Yes	No	No	No	No
8	USC (Marshall School of Business; Institute for Communication Technology Management; Sports Business Institute)	444 S Flower Street, Suite 1000	0.08	Yes	No	No	No	No
10	UCLA Extension at Figueroa Courtyard	261 S Figueroa Street	0.16	Yes	No	No	No	No

Source: CDM 2009

5.3.4.2 Access

Construction of Underground Emphasis LRT Alternative – Los Angeles Street Station option along 2^{nd} Street could potentially impact (directly and indirectly) pedestrians and vehicles traveling northbound, from areas south of 2^{nd} Street, to the Tiny DOTs – Early Education

¹ Map numbers correspond to Figures 4-11.

² Temporary construction-related effects.

Center. Potential impacts would be temporary (during construction) and are not considered significant.

The Underground Emphasis LRT Alternative alignment would not affect surface traffic or pedestrian circulation except at the intersection of Alameda and 1st Streets, where the LRT alignment operates in an at-grade configuration. Consequently, vehicular circulation patterns along downtown streets adjacent to most of the alignment would continue to operate as they do today.

Future roadway levels of service for this alternative would be the same as the No Build and TSM alternatives except at the intersection of Alameda and 1st Streets, where a vehicular underpass and pedestrian overpass are proposed. The proposed underpass would result in uninterrupted flow along Alameda Street between 2nd and Temple Streets. In addition, atgrade frontage roads would be provided along both sides of Alameda Street south of the intersection, and on the southbound side of the street north of the intersection, to maintain access to adjacent businesses and properties. A full northbound frontage road is not feasible because of the location of the rail tracks and the Little Tokyo/Arts District Station on the east side of Alameda Street.

The Underground Emphasis LRT Alternative would not result in significant direct or indirect adverse access impacts to an educational facility. Therefore, construction and operation of this alternative would not have a significant adverse impact.

There would be no adverse impact to Section 4(f) resources (schools open to the public for recreation) because there is no proposed direct or indirect impact on educational facilities. No cumulative impacts would occur under the Underground Emphasis LRT Alternative because there would be no significant direct or indirect adverse impacts.

5.3.4.3 Parking

The proposed Underground Emphasis LRT Alternative alignment is mostly underground, and would result in the loss of seven on-street public parking spaces along Flower Street. The proposed underpass at 1st and Alameda Streets would result in the loss of 10 on-street parking spaces along the east side of Alameda Street near the intersection, including three bus tour loading spaces. Approximately 20 on-street spaces would be displaced.

Construction of the Underground Emphasis LRT Alternative would temporarily displace parking spaces along the alignment for the duration of construction in discrete locations. This would not be a significant adverse effect on street parking for educational facilities because the alignment for this alternative would be mostly underground.

The Underground Emphasis LRT Alternative would not result in significant direct or indirect adverse impacts to on-street parking associated with educational facilities. Therefore,

construction and operation of this alternative would not have an adverse or significant impact.

No adverse impacts to a Section 4(f) resource (schools open to the public for recreation) would occur because the Underground Emphasis LRT Alternative would not result in direct or indirect impacts on educational facilities. No cumulative impacts would occur under the Underground Emphasis LRT Alternative because there would be no significant direct or indirect adverse impacts.

5.3.4.4 Design Options

The Underground Emphasis LRT Alternative includes the following two design options:

- 2nd Street station Broadway Option: This option would include an underground station on 2nd Street between Broadway and Spring Street.
- 2nd Street station –Los Angeles Street Option: This option would include an underground station on 2nd Street between Main and Los Angeles Streets.

The two design options would not significantly affect educational facilities by acquisitions or easements, changes in vehicle or pedestrian access, or on-street parking. Therefore, there would be no impacts. In addition, these design options would not have a direct or indirect adverse impact on access and parking to Section 4(f) lands. No cumulative impacts would occur under the design options for the Underground Emphasis LRT Alternative because there would be no direct or indirect adverse impacts.

5.3.5 Fully Underground LRT Alternative – Little Tokyo Variation 1 and Fully Underground LRT Alternative – Little Tokyo Variation 2

Table 5-9 summarizes the potential impacts to educational facilities located within 0.25 miles of the Fully Underground LRT Alternative – Little Tokyo Variations 1 and 2. Both alternatives would be completely underground, and no at-grade crossings would be required.

5.3.5.1 Acquisition

The Fully Underground LRT Alternatives would require acquisition of private property for additional right-of-way. The tracks on 2nd Street would veer north through a new station located beneath private property on the block bounded by Central Avenue, Alameda Street, 1st Street, and 2nd Street. This block is currently occupied entirely by retail and restaurant businesses.

Metro has identified this entire block for acquisition to stage construction and build a new underground station, station entrances, and ancillary facilities. Metro may also use the site to launch tunnel boring machines and transport material from the tunnels.

Metro intends to maintain some of the businesses acquired on Central Avenue between 1st and 2nd Streets that are not directly impacted by construction activities. This would represent a worst-case scenario. However, no impacts to educational facilities would occur. Potential reductions in acquisition on this block may occur based on further engineering analysis during the preliminary engineering and final design stages.

Acquisition of part of the vacant parcel on the northeast corner of 1st and Alameda Streets would be needed for tunnel and portal construction under both alternatives. The Fully Underground LRT Alternative – Little Tokyo Variation 2 would also require acquisition of small vacant portions of two parcels on the south side of 1st Street between Hewitt and Garey Streets. None of these acquisitions would affect or impede access to any educational facilities. Both alternatives would require property acquisition for pedestrian entrances to stations on Flower Street north of 5th Street, southwest of the intersection of 2nd and Hope Streets, and on 2nd Street between Broadway and Spring Street.

Neither of the Fully Underground LRT Alternatives would result in direct or indirect acquisition-related impacts to educational facilities. Therefore, construction and operation would not have significant direct or indirect impacts related to acquisitions or easements on educational facilities.

There would be no adverse impacts to Section 4(f) educational resources (schools open to the public for recreation) because there would be no direct or indirect impact on educational facilities. No cumulative impacts would occur under either alternative because no significant direct or indirect adverse impacts would occur.

Table 5-9. Educational Facilities Within 0.25 Miles of the Proposed Fully Underground LRT Alternative – Little Tokyo Variation 1 and Fully Underground LRT Alternative – Little Tokyo Variation 2

Map No¹	Name	Location	Proximity to Alignment (miles)	¼ mile	Land Acquisition	Loss of street parking	vehicle	Barrier to Pedestrian Access
Day C	ares and Presch	ools						
1	Nishi Hongwanji Child Development Center	815 E 1 st Street	0.20	Yes	No	No	No	No

Table 5-9. Educational Facilities Within 0.25 Miles of the Proposed Fully Underground LRT Alternative – Little Tokyo Variation 1 and Fully Underground LRT Alternative – Little Tokyo Variation 2

Map No ¹	Name	Location	Proximity to Alignment (miles)	Within ¼ mile of station	Land Acquisition	Loss of street parking	Affect vehicle access	Barrier to Pedestrian Access
2	Lumbini Child Development Center	505 E 3 rd Street	0.08	Yes	No	No	No	No
3	Cal Tot Child Care Center	300 S Spring Street	0.13	Yes	No	No	No	No
4	H. Pregerson Child Care Center	255 E Temple Street	0.20	No	No	No	No	No
5	Grace Lino Child Care Center	231 E 3 rd Street	0.11	Yes	No	No	No	No
6	Bright Horizons	550 S Hope Street	0.09	Yes	No	No	No	No
7	Tiny DOTs – Early Education Center	100 S Main Street	0.00	Yes	No	No	No	No
8	Joy Picus Child Development Center	200 N Main Street	0.11	Yes	No	No	No	No
Public	High Schools							
1	California Academy for Liberal Studies Early College	700 Wilshire Boulevard	0.07	Yes	No	No	No	No

Table 5-9. Educational Facilities Within 0.25 Miles of the Proposed Fully Underground LRT Alternative – Little Tokyo Variation 1 and Fully Underground LRT Alternative – Little Tokyo Variation 2

Map No ¹	Name	Location	Proximity to Alignment (miles)	Within ¼ mile of station	Land Acquisition	Loss of street parking	Affect vehicle access	Barrier to Pedestrian Access
	High School							
2	Oscar de la Hoya Animo Leadership Charter High School	350 S Figueroa Street, Suite 100	0.07	Yes	No	No	No	No
Colleg	ges and Trade Sc	hools						
1	The Colburn School of Performing Arts	200 S Grand Avenue	0.02	Yes	No	No	No	No
2	The Colburn School of Conservatory Music	225 S Olive Street	0.05	Yes	No	No	No	No
3	Chicago School of Professional Psychology	617 W 7 th Street, Suite 404	0.12	Yes	No	No	No	No
4	Bukkyo University	442 E 3 rd Street	0.12	Yes	No	No	No	No
5	Golden Gate University	725 S Figueroa Street, Suite 1550	0.08	Yes	No	No	No	No

Table 5-9. Educational Facilities Within 0.25 Miles of the Proposed Fully Underground LRT Alternative – Little Tokyo Variation 1 and Fully Underground LRT Alternative – Little Tokyo Variation 2

Map No ¹	Name	Location	Proximity to Alignment (miles)	Within ¼ mile of station	Land Acquisition	Loss of street parking	Affect vehicle access	Barrier to Pedestrian Access
6	Fashion Institute of Design & Merchandising (FIDM)	919 S Grand Avenue	0.19	Yes	No	No	No	No
7	USC (Annenberg School for Communication ; Institute for Justice and Journalism; Western Knight Center for Specialized Journalism)	300 S Grand Avenue, Suite 3950	0.02	Yes	No	No	No	No
8	USC (Marshall School of Business; Institute for Communication Technology Management; Sports Business Institute)	444 S Flower Street, Suite 1000	0.08	Yes	No	No	No	No
9	Southern California Institute of Architecture	960 E 3rd Street	0.20	No	No	No	No	No

Table 5-9. Educational Facilities Within 0.25 Miles of the Proposed Fully Underground LRT Alternative – Little Tokyo Variation 1 and Fully Underground LRT Alternative – Little Tokyo Variation 2

Map No ¹	Name		Proximity to Alignment (miles)	¼ mile	Land Acquisition	Loss of street parking	vehicle	Barrier to Pedestrian Access
10	UCLA Extension at Figueroa Courtyard	261 S Figueroa Street	0.16	Yes	No	No	No	No

Source: CDM 2009

5.3.5.2 Access

The Fully Underground LRT Alternative – Little Tokyo Variations 1 and 2 alignments would not affect surface traffic or pedestrian circulation except at the intersection of 1st and Hewitt Streets. Here, the LRT alignment would prevent automobile and pedestrian traffic from crossing 1st Street. An alternative crossing would remain one block east at Vignes Street.

Vehicular circulation patterns along downtown streets adjacent to most of the alignment would continue to operate as it does currently. Future roadway levels of service for this alternative would be the same as the No Build and TSM alternatives.

Fully Underground LRT Alternative – Little Tokyo Variations 1 and 2 would not result in significant direct or indirect adverse impacts to educational facility access. Therefore, construction and operation of the two alternatives would not have significant adverse impacts.

There would be no adverse impacts to a Section 4(f) resource (schools open to the public for recreation) because there would be no direct or indirect impacts on educational facilities.

No cumulative impacts would occur under the Fully Underground LRT Alternative – Little Tokyo Variations 1 and 2 because there would be no significant direct or indirect adverse impacts.

¹ Map numbers correspond to Figures 4-12

² Temporary construction-related effects

5.3.5.3 Parking

The alignment for, Fully Underground LRT Alternative – Little Tokyo Variations 1 and 2 is entirely underground. Both alternatives would result in the loss of seven on-street public parking spaces along Flower Street. Therefore, there would not be a significant adverse effect on educational facilities from on-street parking loss. Neither alternative would result in significant direct or indirect adverse impacts to on-street parking for educational facilities. Therefore, construction and operation of the alternatives would not have adverse or significant impacts.

There would be no adverse impacts to Section 4(f) resources (schools open to the public for recreation) under either alternative because there would be no direct or indirect impacts on educational facilities. No cumulative impacts would occur under either alternative because there would be no significant direct or indirect adverse impacts.

6.0 POTENTIAL MITIGATION MEASURES

No adverse construction or operational impacts to parklands and other community facilities have been identified, and the project would comply with applicable regulations. Therefore, no mitigation measures would be required. However, permanent replacement bus loading spaces should be identified near the Japanese American National Museum for the At-Grade Emphasis LRT Alternative and the Underground Emphasis LRT Alternative. Temporary replacement spaces should be identified for the Fully Underground LRT Alternatives during construction. Additional information on potential parking impacts and potential mitigation measures are detailed in the Transportation Technical Memorandum.

7.0 CONCLUSIONS

7.1 Parklands and Recreational Resources

NEPA does not have specific thresholds related to potential impacts on parklands and community facilities. However, Section 4(f) of the U.S. Department of Transportation Act of 1966 requires protection of some parklands and community facilities, as specified in the regulation. The standards of significance for impacts to Section 4(f) resources are discussed in this memorandum. Based on the L.A. CEQA Thresholds Guide, Section 3.2 lists significance thresholds for impacts to parklands and recreational resources.

7.1.1 No Build Alternative

7.1.1.1 NEPA Findings

The No Build Alternative would not to result in an adverse impact on parklands and recreational resources.

7.1.1.2 CEQA Determinations

The No Build Alternative would maintain existing transit service through the year 2035. No new transit infrastructure would be built aside from projects currently under construction or identified in Metro's 2009 Long Range Transportation Plan. Therefore, the No Build Alternative would not affect parklands and recreational resources in the project area.

The No Build Alternative would not result in significant adverse physical impacts. Potential impacts could occur if there was a need to provide new or physically altered parks. However, the No Build Alternative would not increase the use of existing neighborhood and regional parks or other recreational facilities to the extent that substantial physical deterioration of the facility would occur or be accelerated. The No Build Alternative would not require construction or expansion of parklands and recreational resources that might have a physical impact on the environment. The No Build Alternative would not have the beneficial impact of increasing non-auto access to recreational facilities throughout the region, including to and from downtown.

7.1.2 TSM Alternative

7.1.2.1 Section 4(f) and NEPA Findings

The TSM Alternative would be operated within existing public right-of-way (i.e., streets) and would not have a significant adverse impact on parklands, recreational resources, or Section 4(f) resources.

7.1.2.2 CEQA Determinations

The TSM Alternative would include provisions of the No Build Alternative and would add two shuttle bus routes to provide a transit link between 7th Street/Metro Center and Union Stations. This alternative would not result in significant physical impacts that might otherwise occur if there were a need to provide new or physically altered parks.

The TSM Alternative would not increase use of existing neighborhood and regional parks or other recreational facilities to the extent that substantial physical deterioration of the facility would occur or be accelerated. The TSM Alternative does not affect parklands and recreational resources or require construction or expansion of parklands and recreational resources.

7.1.3 At-Grade Emphasis LRT Alternative

7.1.3.1 Section 4(f) and NEPA Findings

The At-Grade Emphasis LRT Alternative would not result in direct impacts to parkland or recreational facilities. During construction there would be potential indirect and temporary impacts to vehicle and pedestrian access at the Maguire Gardens (a public facility) and City Hall South Lawn Park (a designated park). However, the impacts would be temporary and would not significantly affect the amenities or access associated with either site. Therefore, there would be no adverse impacts to Section 4(f) resources.

7.1.3.2 CEQA Determinations

The proposed At-Grade Emphasis LRT Alternative would have the beneficial effect of situating public transit adjacent to parklands and recreational resources and thereby potentially increasing the public's ability to visit them. As shown in Table 4-1, five parks are within 0.25 miles of the proposed alignment.

Although the proposed At-Grade Emphasis LRT Alternative would potentially make these parklands more accessible, this would not create a demand on parklands to the extent that they would need to be expanded or have new facilities constructed. Therefore, the At-Grade Emphasis LRT Alternative would not result in significant physical impacts that might occur if there were a need for new or physically altered parks.

The At-Grade Emphasis LRT Alternative would not increase use of existing neighborhood and regional parks or other recreational facilities to the extent that substantial physical deterioration of the facility would occur or be accelerated. The At-Grade Emphasis LRT Alternative does not affect parklands or recreational resources, or require construction or expansion of parklands or recreational resources that might otherwise have a physical impact on the environment.

In conclusion, no significant impact to parklands or recreational resources would occur from construction and operation of the At-Grade Emphasis LRT Alternative.

7.1.4 Underground Emphasis LRT Alternative

7.1.4.1 Section 4(f) and NEPA Findings

The Underground Emphasis LRT Alternative would not result in direct or indirect impacts (i.e., acquisition or easement) to any parkland or recreational resource. Therefore, no significant adverse impact would occur. Additionally, because there would be no significant adverse impacts, there would be no adverse impact to Section 4(f) resources.

7.1.4.2 CEQA Determinations

The proposed Underground Emphasis LRT Alternative would have the beneficial effect of situating public transit adjacent to parklands and recreational resources and thereby potentially increasing accessibility to these resources. As shown in Table 4-1, four parks are within 0.25 miles of the proposed alignment.

The proposed Underground Emphasis LRT Alternative would potentially make these parklands more accessible, but not to an extent that parklands would need to be expanded or new facilities constructed. Therefore, this alternative would not result in significant physical impacts that might otherwise occur if there were a need for new or physically altered parks.

The Underground Emphasis LRT Alternative would not increase use of existing neighborhood and regional parks or other recreational facilities to the extent that substantial physical deterioration of the facility would occur or be accelerated. The Underground Emphasis LRT Alternative does not affect parklands or recreational resources, or require the construction or expansion of parklands or recreational resources, that might otherwise have a physical impact on the environment.

In conclusion, no significant impact to parklands or recreational resources would occur from construction and operation of the Underground Emphasis LRT Alternative.

7.1.4.3 Design Options

The two station design options would not result in significant adverse physical impacts that might occur if there were a need for new or physically altered parks. These options would not increase use of existing neighborhood and regional parks or other recreational facilities to the extent that substantial physical deterioration of the facility would occur or be accelerated. Neither option would affect parklands and recreational resources or require construction or expansion of parklands and recreational resources that might otherwise have a physical impact on the environment.

In conclusion, no significant impact to parklands or recreational resources would occur from either Underground Emphasis LRT Alternative design option.

7.1.5 Fully Underground LRT Alternative – Little Tokyo Variation 1 and Fully Underground LRT Alternative – Little Tokyo Variation 2

7.1.5.1 Section 4(f) and NEPA Findings

Fully Underground LRT Alternative – Little Tokyo Variations 1 and 2 would not result in direct or indirect impacts (i.e., acquisition or easement) to any parkland or recreational resource. Therefore, because there would be no significant adverse impacts with these alternatives, there would be no adverse impact to Section 4(f) resources.

7.1.5.2 CEQA Determinations

The two alternatives would have the beneficial effect of situating public transit adjacent to parklands and recreational resources, thereby potentially increasing the public's ability to visit them. As shown in Table 4-1, four parks are within 0.25 miles of the proposed alignment.

Although the proposed alternatives would potentially make these parklands more accessible, they would not create a demand to the extent that parklands would need to be expanded or new facilities constructed. Therefore, neither of the Fully Underground LRT Alternative – Little Tokyo variations would result in significant physical impacts that might otherwise occur if there were a need for new or physically altered parks.

Neither alternative would increase the use of existing neighborhood and regional parks or other recreational facilities to the extent that substantial physical deterioration of the facility would occur or be accelerated. Neither alternative would affect parklands and recreational resources or require construction or expansion of parklands and recreational resources that might otherwise have a physical impact on the environment.

In conclusion, no significant impact to parklands and recreational resources would occur from construction and operation of either Fully Underground LRT Alternative – Little Tokyo variations.

7.2 Public Services and Religious Facilities

NEPA does not have specific thresholds related to potential impacts on public services and religious facilities. Significance thresholds from the *L.A. CEQA Thresholds Guide* that address impacts to public facilities are identified in Section 3.

7.2.1 No Build Alternative

7.2.1.1 NEPA Findings

The No Build Alternative would not result in significant adverse impacts on public services and religious facilities.

7.2.1.2 CEQA Determinations

The No Build Alternative would maintain existing transit service through the year 2035. No new infrastructure would be built, aside from projects currently under construction or identified in Metro's 2009 Long Range Transportation Plan. Therefore, the No Build Alternative would not affect public services and religious facilities in the project area. In addition, the No Build Alternative would not result in significant physical impacts.

Potential impacts could occur if new or physically altered governmental facilities were required to maintain acceptable service ratios, response times, or other performance objectives for police protection, fire protection, and other public services. The No Build Alternative would not physically affect an adopted emergency response plan or evacuation plan, nor would it expose people or structures to a significant risk of loss, injury, or death.

7.2.2 TSM Alternative

7.2.2.1 NEPA Findings

The TSM Alternative would be operated within existing public right-of-way (i.e., streets) and would not have significant adverse impacts on public services or religious facilities.

7.2.2.2 CEQA Determinations

The TSM Alternative would include the provisions of the No Build Alternative and would add two shuttle bus routes to provide a transit link between 7th Street/Metro Center and Union Stations. The TSM Alternative would not result in significant physical impacts that might otherwise occur if new or physically altered governmental facilities were required to maintain acceptable service ratios, response times, or other performance objectives for police protection, fire protection, and other public services.

The TSM Alternative would not physically affect an adopted emergency response plan or evacuation plan, nor would it expose people or structures to a significant risk of loss, injury, or death. The TSM Alternative would also not significantly impact religious facilities in the project area.

7.2.3 At-Grade Emphasis LRT Alternative

7.2.3.1 NEPA Findings

Several public service or religious facilities could experience potential impacts during construction of the At-Grade Emphasis LRT Alternative. However, the impacts would be temporary and not significant.

7.2.3.2 CEQA Determinations

As shown in Table 4-1, the At-Grade Emphasis LRT Alternative would not displace existing public services or religious facilities, including police and fire services or other public facilities,

nor would it hinder access to these facilities. This alternative would provide increased access to existing public service and religious facilities, but not to the extent that would require new or expanded services or facilities, or interfere with response times of police and fire service providers.

The At-Grade Emphasis LRT Alternative could potentially affect emergency vehicle routes in the vicinity of Temple and Alameda Streets, particularly trucks coming from LAFD Station #4. However, Metro would coordinate with LAFD to minimize or avoid impacts to emergency vehicle response times. This alternative would not expose people or structures to any significant risk of loss, injury, or death.

The At-Grade Emphasis LRT Alternative would not result in a need for new or expanded public services or hinder implementation of an emergency response plan. Therefore, the potential impact on public service facilities would be less than significant.

7.2.4 Underground Emphasis LRT Alternative

7.2.4.1 NEPA Findings

Although most of construction and operation of the Underground Emphasis LRT Alternative would be underground, several public service facilities could experience potential impacts during construction. These impacts, however, would be temporary and not significant.

7.2.4.2 CEQA Determinations

As shown in Table 4-1, the Underground Emphasis LRT Alternative would not displace existing public services or religious facilities, including police or fire services or other public facilities, nor would it hinder access to these facilities. The Underground Emphasis LRT Alternative would provide increased access to existing public service and religious facilities, but would not generate a need for new or expanded services or facilities or interfere with response times of police and fire service providers.

The Underground Emphasis LRT Alternative would not affect adopted emergency response plans or emergency evacuation plans, nor would it expose people or structures to a significant risk of loss, injury, or death. This alternative may improve response times for emergency vehicles traveling on Alameda Street through the intersection with 1st Street because traffic would be grade separated.

The Underground Emphasis LRT Alternative would not require new or expanded public services or hinder implementation of an emergency response plan. Therefore, the potential impact on public service facilities would be less than significant.

7.2.4.3 Design Options

The two Underground Emphasis LRT Alternative station design options would not displace or hinder access to existing public services or religious facilities, including police or fire services or other public facilities. In addition, these options would not affect adopted emergency response plans or emergency evacuation plans, nor would they expose people or structures to a significant risk of loss, injury, or death.

The two Underground Emphasis LRT Alternative options would not require new or expanded public services or hinder implementation of an emergency response plan. Therefore, potential impacts on public service facilities would be less than significant.

7.2.5 Fully Underground LRT Alternative – Little Tokyo Variation 1 and Fully Underground LRT Alternative – Little Tokyo Variation 2

7.2.5.1 NEPA Findings

Although most construction and operation of the Fully Underground LRT Alternative – Little Tokyo Variations 1 and 2 would be underground, several public service facilities could experience potential impacts during construction. However, the impacts would be temporary and not significant.

7.2.5.2 CEQA Determinations

As shown in Table 4-1, neither of the Fully Underground LRT alternatives would displace existing public services or religious facilities, including police or fire services or other public facilities, nor would they hinder access to these facilities. The two alternatives would provide increased access to existing public service and religious facilities, but not to the extent that would require new or expanded services or facilities or interfere with response times of police and fire service providers.

Neither Fully Underground LRT Alternative – Little Tokyo Variations 1 or 2 would affect adopted emergency response plans or emergency evacuation plans, nor would they expose people or structures to a significant risk of loss, injury, or death. No effects on emergency vehicle response times are anticipated.

Neither alternative would require new or expanded public services or hinder implementation of an emergency response plan. Therefore, potential impacts on public service facilities would be less than significant.

7.3 Educational Facilities

NEPA does not have specific thresholds related to potential impacts on education facilities with the exception of those that meet the requirements of Section 4(f) resources. Significance

thresholds from the *L.A. CEQA Thresholds Guide* that address impacts to educational facilities are identified in Section 3.

7.3.1 No Build Alternative

7.3.1.1 NEPA Findings

The No Build Alternative would not result in significant impacts on educational facilities.

7.3.1.2 CEQA Determinations

The No Build Alternative would maintain existing transit service through the year 2035. No new infrastructure would be built aside from projects currently under construction or identified in Metro's *2009 Long Range Transportation Plan*. Therefore, the No Build Alternative would not affect educational facilities in the project area.

Other transportation projects under Metro's 2009 Long Range Transportation Plan would undergo project-specific environmental review, as appropriate. The No Build Alternative would not result in significant physical impacts to the area. Potential impacts could occur if new or physically altered educational facilities were required.

7.3.2 TSM Alternative

7.3.2.1 Section 4(f) and NEPA Findings

The TSM Alternative would be operated within existing public right-of-way (i.e., streets) and would not have a significant impact on educational facilities or Section 4(f) resources (i.e., schools used for public recreation).

7.3.2.2 CEQA Determinations

The TSM Alternative would include the provisions of the No Build Alternative and would add two shuttle bus routes to provide a transit link between 7th Street/Metro Center and Union Stations. The TSM Alternative would not result in significant physical impacts that might otherwise occur if new or physically altered educational facilities were required.

7.3.3 At-Grade Emphasis LRT Alternative

7.3.3.1 Section 4(f) and NEPA Findings

A limited number of public facilities could experience potential impacts during construction. However, the impacts would be temporary and not significant.

7.3.3.2 CEQA Determinations

As shown in Table 4-1, the At-Grade Emphasis LRT Alternative would not displace existing educational facilities, nor would it hinder access to these facilities. This alternative would provide increased access to existing education facilities, but not to an extent that new or

expanded education facilities would be required. Potential impacts of the At-Grade Emphasis LRT Alternative on public service facilities would be less than significant because this alternative would not require new or expanded education facilities.

7.3.4 Underground Emphasis LRT Alternative

7.3.4.1 Section 4(f) and NEPA Findings

Most of construction and operation of the Underground Emphasis LRT Alternative would be underground, so potential impacts during construction would be temporary and not significant.

7.3.4.2 CEQA Determinations

As shown in Table 4-1, the Underground Emphasis LRT Alternative would not displace existing educational facilities, nor would it hinder access to these facilities. This alternative would provide increased access to the existing educational facilities, but would not require new or expanded educational facilities. Potential impacts of the Underground Emphasis LRT Alternative on educational facilities would be less than significant because this alternative would not require new or expanded educational facilities.

7.3.4.3 Design Options

The two Underground Emphasis LRT Alternative station design options would not displace or hinder access to and from existing educational facilities. Potential impacts on educational facilities under these two options would be less than significant because they would not require new or expanded educational facilities.

7.3.5 Fully Underground LRT Alternative – Little Tokyo Variation 1 and Fully Underground LRT Alternative – Little Tokyo Variation 2

7.3.5.1 Section 4(f) and NEPA Findings

Most of the construction and operation of Fully Underground LRT Alternative – Little Tokyo Variations 1 and 2 would be underground, and therefore no educational facilities would be affected.

7.3.5.2 CEQA Determinations

As shown in Table 4-1, neither Fully Underground LRT Alternative would displace or hinder access to existing educational facilities. Both alternatives would provide increased access to the existing educational facilities, but not to an extent that would require new or expanded educational facilities. Potential impacts on educational facilities under these two alternatives would be less than significant because they would not require new or expanded educational facilities.



8.0 REFERENCES CITED

City of Los Angeles. 1980. City of Los Angeles Public Recreation Plan.

City of Los Angeles. 2006. L.A. CEQA Thresholds Guide.

City of Los Angeles. 2009. Central City Community Plan.

City of Los Angeles. 2009. Central City North Community Plan.

City of Los Angeles. 2009. City of Los Angeles General Plan.

County of Los Angeles, 2007. www.lacounty.gov. Accessed May 2009.

County of Los Angeles. 2009. Los Angeles County General Plan.

Los Angeles Fire Department. August 2008. www.lafd.org. Accessed May 2009.

Los Angeles County Metropolitan Transportation Authority (Metro). 2009. 2009 Long Range Transportation Plan.

Los Angeles Police Department. 2007. *Statistical Digest 2007*, Information Technology Division, Management Report Unit. www.lapdonline.org. Accessed June 2009.

Los Angeles Unified School District. 2008. www.lausd.net. Accessed May 2009.