Sacred Lands File & Native American Contacts List Request

NATIVE AMERICAN HERITAGE COMMISSION 915 Capitol Mall, RM 364 Sacramento, CA 95814 (916) 653-4082 (916) 657-5390 – Fax nahc@pacbell.net

Information Below is Required for a Sacred Lands File Search

Project: Metro Westside Extension

County Los Angeles

USGS Quadrangle

Name <u>Hollywood</u>

Township <u>3S</u> Range <u>14W</u> Section(s) <u>No Section</u>

USGS Quadrangle

Name **Beverly Hills**

Township <u>3S</u> Range <u>14W</u> Section(s) <u>No Section</u>

Company/Firm/Agency: <u>URS Corporation</u>

Contact Person: Laurie Solis

Street Address: _915 Wilshire Blvd., Suite 700,

City: Los Angeles, Zip: 90017

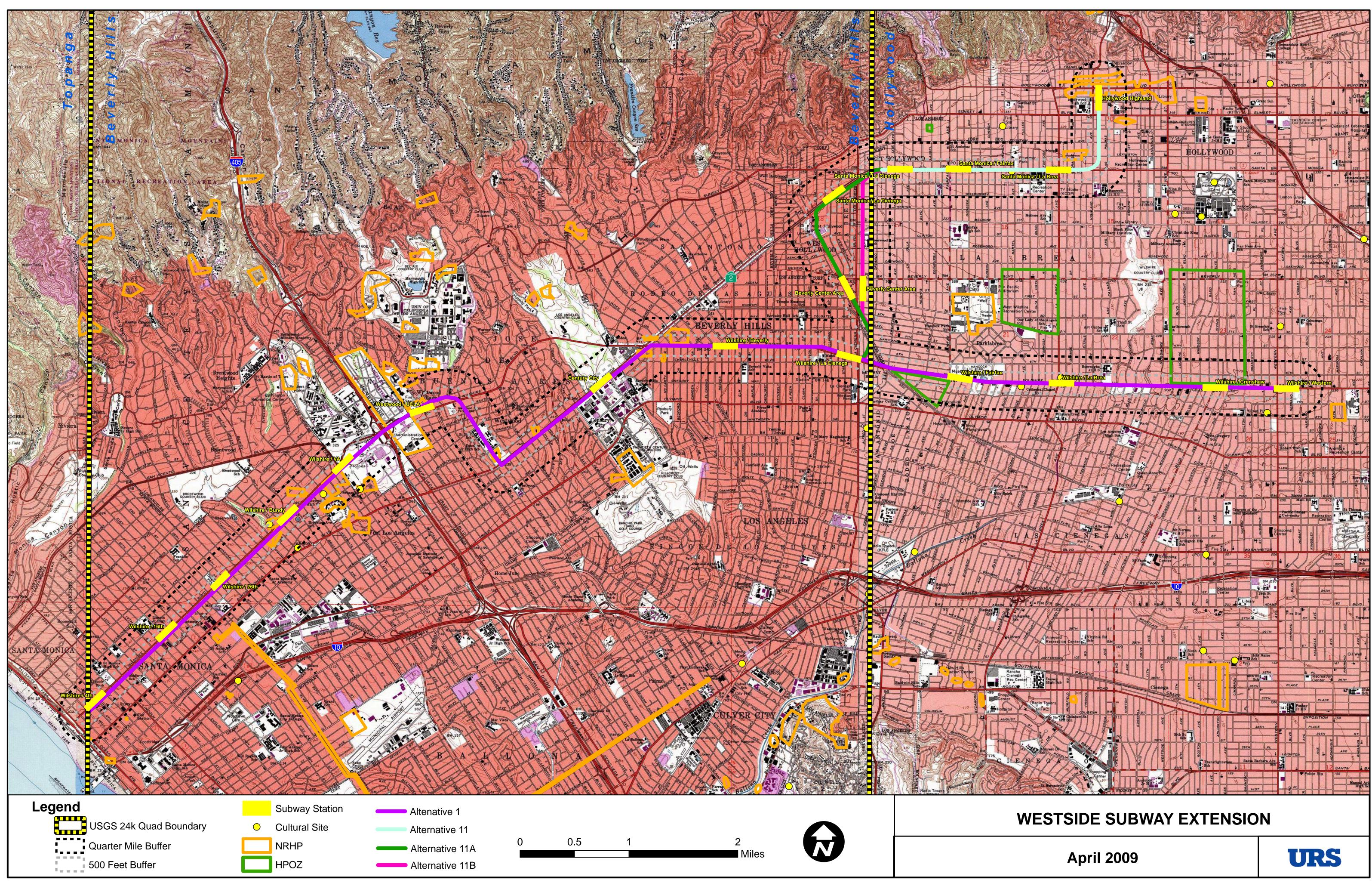
Phone: <u>213-996-2200 ext 2370</u>

Fax: <u>213-996-2290</u>

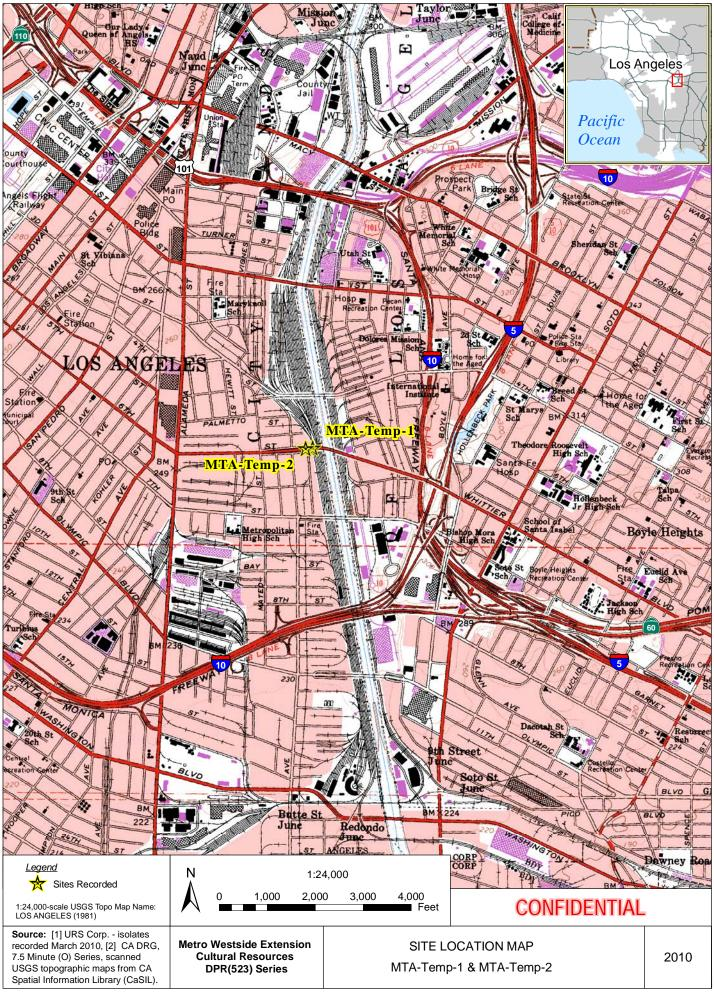
Email: Laurie_Solis@urscorp.com

Project Description: The Metro Westside Extension Project proposes to construct a subway extending from Wilshire/Western along Wilshire Blvd to Santa Monica. In addition, an alternative alignment will extend from the Wilshire/Western line into Hollywood.

	and the second se				
6898	(Domestic Mail (D MAI Dnly: No I	Ln: RE <i>nsurance</i> (Coverage Pro	vided)
	Sherty Hours	a ya yaƙi	A	IIC	(jina)
00			IAL	. U.S	Sona Banag
m m	Postage	\$	\$0.44	0057	000000
JL	Certified Fee		\$2.80	05	
1000	Return Receipt Fee (Endorsement Required)		\$2.386	OSTAL STROSTING	urke V
70	Restricted Delivery Fee (Endorsement Required)		\$0.50	- 2005 r	200
0 N	Total Postage & Fees	\$	\$3.54 D	07/07/20h	\$
Ð	Sent To	And the second	Left from the second		
	Telic	a Sk	Ser 1 Se	LES CA US	1
	Street, Apt. No.;				
r	OF PO Box No. 501	Santa	Monica	Blud F.	500
	1 JN N3310 710, A		to up do no do cor do do po cor de se se se		
			, CA	90401	
	PS Form 3800. August 20	06	herad	See Reverse for I	nstructione



Appendix B Department of Parks and Recreation Forms 523 Series Identified Archaeological Sites



State of California — The Resources Agency DEPARTMENT OF PARKS AND RECREATION Primary # Trinomial

ARCHAEOLOGICAL SITE RECORD

Page 2 of 4

*Resource Name or #: MTA-Temp-1

*A1. Dimensions: a. Length: $15m. N/S \times b.$ Width: 7.5m. E/W

 Method of Measurement: I Paced
 □ Taped
 □ Visual estimate
 □ Other:

 Method of Determination (Check any that apply.): I Artifacts
 □ Features
 □ Soil
 □ Vegetation
 □ Topography

 □ Cut bank
 □ Animal burrow
 □ Excavation
 ⊠ Property boundary
 □ Other (Explain):

Reliability of Determination: \Box High \blacksquare Medium \Box Low Explain:

Limitations (Check any that apply):
Restricted access
Paved/built over
Site limits incompletely defined
Other (Explain): Bioturbation, erosion, mocern debris

*A3. Human Remains:
Present
Absent
Possible
Unknown (Explain):

***A4. Features:** The site is a 15-20 meter patch of dirt underneath the 6th Street Bridge. The site is located east of Santa Fe Ave. and west of the railroad tracks.

*A5. Cultural Constituents:

HPRD- mostly comprised of historic period brick with some historic glass. There are approximately 15 artifacts. There are approximately 13 pieces of brick and 2 glass fragments, one of which is a base.

*A6. Were Specimens Collected? ⊠ No □ Yes (If yes, attach Artifact Record or catalog and identify where specimens are curated.) *A7. Site Condition: □ Good □ Fair ⊠ Poor (Describe disturbances.):

*A8. Nearest Water: Los Angeles River, located 250 feet east of the site

***A9. Elevation:** 437 ft. above sea level

- A10. Environmental Setting: The site is located in an urban environment. The site is located about 250 feet west of the Los Angeles River and is on flat terrain.
- A11. Historical Information: Historic materials located adjacent to the Factory north of the site, underneath the 6th Street Viaduct, and immediately west of the Railroad Tracks.
- *A12. Age: □ Prehistoric □ Protohistoric □ 1542-1769 □ 1769-1848 □ 1848-1880 □ 1880-1914 🗵 1914-1945 □ Post 1945 □ Undetermined Describe position in regional prehistoric chronology or factual historic dates if known:
- A13. Interpretations:

A14. Remarks:

A15. References: Westside Subway Extension, Cultural Resources Technical Report

A16. Photographs: View north of the site, accession # 100_100_1908

Original Media/Negatives Kept at: URS Los Angeles *A17. Form Prepared by: L. Solis, M.A., N. Orsi, B.A. Affiliation and Address: URS Los Angeles 915 Wilshire Blvd., Suite 700 Los Angeles, CA 90017

Date: 3/17/10

DPR 523C (1/95)

*Required information

State of California — The Resources Agency DEPARTMENT OF PARKS AND RECREATION PRIMARY RECORD		Primary # HRI #			
		Trinomial NRHP Status Code			
	Other Listings				
	Review Code	Reviewer	Date		
Page 1 of 4	*Resource Name or	r #: MTA-Temp-1			
P1. Other Identifier:					
*P2. Location: 🗷 Not for Publication 🛛 Unrestricted *a. County: Los Angeles					
*b. USGS 7.5' Quad: Los Angeles Date: 3/17/10 T 15; R 13W					
c. Address: 606 Mesquit Sd. UTM: Zone: 11;e. Other Locational Data:	37671111.50 mE/	City: Los Angeles 386536.65 mN (G.P.S.)	Zip: 90021		

***P3a. Description:** The site is a 15-20 meter by 7.5 meter patch of dirt underneath the 6th Street Bridge. The site is located east of Santa Fe Ave. and west of the railroad tracks. The location of the site is in an urban environment.

*P3b. Resource Attributes: AH16 *P4. Resources Present: DBuild

***P4. Resources Present:** □Building □Structure □Object ⊠Site □District □Element of District □Other (Isolates, etc.) P5b. Description of Photo: View



P5b. Description of Photo: View north, 3/17/10, accession # 100_1908

*P6. Date Constructed/Age and Sources: ⊠Historic □Prehistoric □Both

***P7. Owner and Address:** Los Angeles County MTA One Gateway Plaza Los Angeles, CA 90012-2952

***P8. Recorded by:** L. Solis, M.A., N. Orsi, B.A. URS Corporation 915 Wilshire Blvd. Suite 700 Los Angeles, CA 90017

***P9. Date Recorded:** 3/17/10 ***P10. Survey Type:** Phase 1 Archaeolgical Survey

***P11. Report Citation:** Westside Subway Extension, Cultural Resources Technical Report

*Attachments: □NONE Isocation Map Isocation Map Isocation Map Isocation Sheet Isocation, Structure, and Object Record Isocation Record Isocation

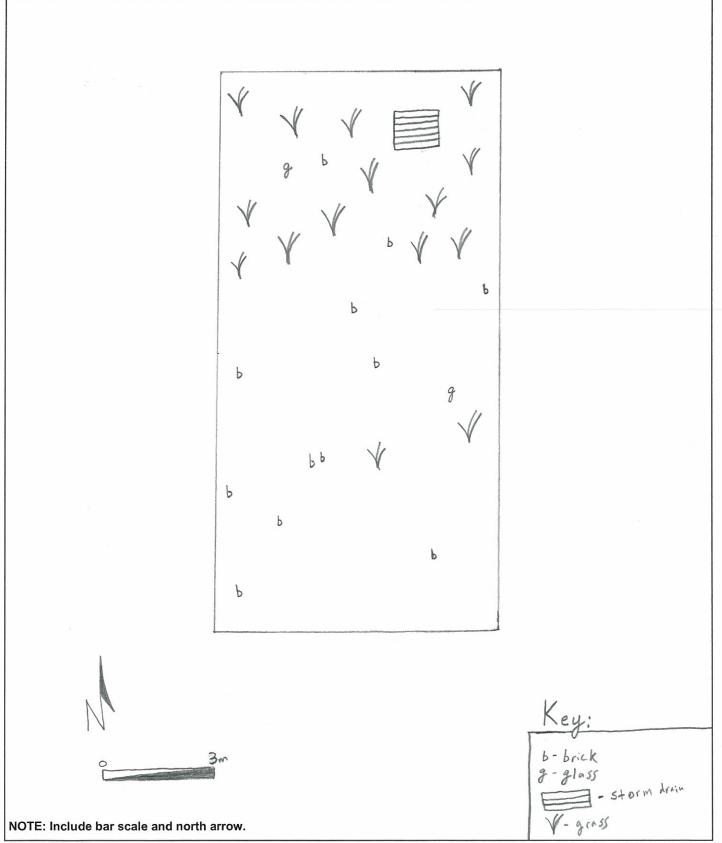
State of California - The Reso	ources Agency	Primary #	
DEPARTMENT OF PARKS AN		HRI#	
SKETCH MAP		Trinomial	
Dogo 2 of II	*Decourse Nome or # 1	ATA Tama 4	


Page 3 of 4

*Resource Name or # MTA-Temp-1

*Drawn By: N. Orsi

*Date: 3/17/2010





State of California — The Resources Agency DEPARTMENT OF PARKS AND RECREATION PRIMARY RECORD		Primary # HRI #	
		Trinomial NRHP Status Code	
	Other Listings Review Code	Reviewer	Date
Page 1 of 3	*Resource Name or	r #: MTA-Temp-2	
*b. USGS 7.5' Quad: c. Address: 606 Mesq d. UTM: Zone: 11;	uit St.	*a. County: Los Angeles Date: 3/17/10 T 1S; R 13W City: Los Angeles 386490.49 mN (G.P.S.)	Zip: 90012

***P3a. Description:** Original street exposed near foundation of the 6th Street bridge.

*P3b. Resource Attributes: AH7

*P4. Resources Present: Building Structure Object Site District Element of District Other (Isolates, etc.) P5b. Description of Photo:



P5b. Description of Photo: Planview, 3/17/10, accession # 100_1916

*P6. Date Constructed/Age and Sources: ⊠Historic □Prehistoric □Both

***P7. Owner and Address:** Los Angeles County MTA One Gateway Plaza Los Angeles, CA 90012-2952

***P8. Recorded by:** L. Solis, M.A., N. Orsi, B.A. URS Corporation 915 Wilshire Blvd. Suite 700 Los Angeles, CA 90017

***P9. Date Recorded:** 3/17/10 ***P10. Survey Type:** Phase 1 Archaeological Survey

*P11. Report Citation: Westside Subway Extension, Cultural Resources Technical Report

*Attachments: □NONE Iscation Map □Sketch Map □Continuation Sheet □Building, Structure, and Object Record Iscation Record □District Record □Linear Feature Record □Milling Station Record □Rock Art Record □Artifact Record □Photograph Record □ Other (List):
 DPR 523A (1/95)

State of California — The Resources Agency DEPARTMENT OF PARKS AND RECREATION Primary # Trinomial

ARCHAEOLOGICAL SITE RECORD

Page 2 of 3

*Resource Name or #: MTA-Temp-2

*A1. Dimensions: a. Length: 3.5 feet x b. Width: 2.5 feet

Method of Measurement: □ Paced □ Taped ⊠ Visual estimate □ Other: Method of Determination (Check any that apply.): □ Artifacts □ Features □ Soil □ Vegetation □ Topography □ Cut bank □ Animal burrow □ Excavation □ Property boundary ⊠ Other (Explain): Exposed portion of original road

Reliability of Determination: I High I Medium I Low Explain:

Limitations (Check any that apply):
Restricted access
Paved/built over
Site limits incompletely defined
Other (Explain):

- *A3. Human Remains:
 Present
 Absent
 Possible
 Unknown (Explain):

***A4. Features**:Original road exposed near the foundation of the 6th Street Viaduct.

*A5. Cultural Constituents:

*A6. Were Specimens Collected? 🗵 No 🛛 Yes (If yes, attach Artifact Record or catalog and identify where specimens are curated.)

- *A7. Site Condition: Good 🗵 Fair Door (Describe disturbances.):
- *A8. Nearest Water: Site is located 270 feet west of the Los Angeles River

*A9. Elevation:

- A10. Environmental Setting (Describe culturally relevant variables such as vegetation, fauna, soils, geology, landform, slope, aspect, exposure, etc.): The site is located in an urban environment. The site is located about 270 feet west of the Los Angeles River and is on flat terrain.
- A11. Historical Information: Historic materials located south of the Factory north just north, underneath the 6th Street Bridge Viaduct (built in 1932), and west of the Railroad Tracks. There is a rectangular area just east of the exposed street that has scattered historic brickand glass.

*A12. Age: □ Prehistoric □ Protohistoric □ 1542-1769 □ 1769-1848 □ 1848-1880 □ 1880-1914 🗵 1914-1945 □ Post 1945 □ Undetermined Describe position in regional prehistoric chronology or factual historic dates if known:

A13. Interpretations (Discuss data potential, function[s], ethnic affiliation, and other interpretations):

A14. Remarks:

- A15. References: Westside Subway Extension, Cultural Resources Technical Report
- A16. Photographs: Planview of MTA-Temp-2, 3/17/10, accession # 100_1916

Original Media/Negatives Kept at: URS Los Angeles *A17. Form Prepared by: L. Solis, M.A., N. Orsi, B.A. Affiliation and Address: