Item # 30

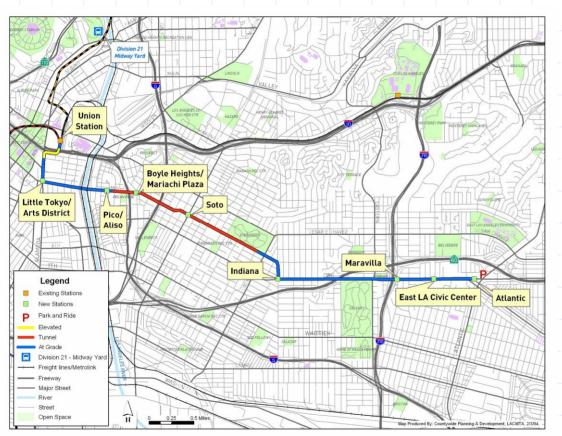
Chief Capital Management Officer Report

June 19, 2008



1

Metro Gold Line Eastside Extension Project Update June 2008



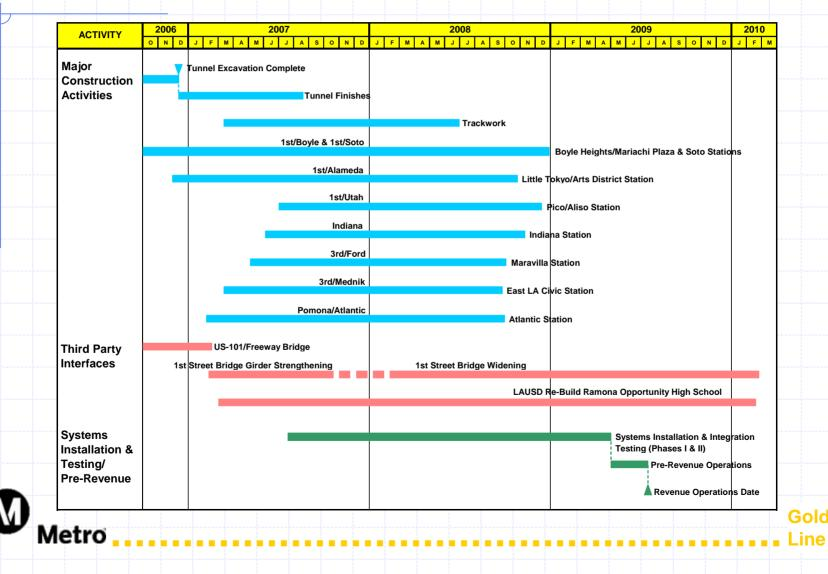
Metro

- 6 Mile Alignment
- 1.7 Miles of Tunnel
- 8 Stations (6 At-Grade and 2 Underground)
- Park & Ride Facility at Pomona/Atlantic
- Direct Connection to the Pasadena Metro Gold Line at Union Station
- \$898.8 million
- Opens in 2009

Gold

Line

Metro Gold Line Eastside Extension Overview of Major Construction Activities



3

Metro Gold Line Eastside Extension Recent Major Accomplishments June 2008

- The Project is over 82% complete and is on-time and within budget.
- Installation of the tracks is approximately 93% complete and the track and guideway construction along 3rd Street is nearly completed.
- Installation of the Overhead Catenary System power poles and wires is 85% complete.
- Construction of the two underground stations is 60% complete.
- Underground construction of the West Portal, 1st/Boyle Station, 1st/Soto Station and the East Portal has progressed to the point at which the temporary concrete street deck panels are being removed in phases from West-to-East; followed by street restoration that will be completed at the last location by mid-summer.
- Phases 1 (West Portal) and 2 (1st/Boyle) have been completed and Phase 3 (1st/Soto) began on June 6, 2008.



Metro Gold Line Eastside Extension Street Closures Schedule For Temporary Street Decking Removal

Location	Start	Finish	March 2008					April 2008			May 2008			June 2008				July 2008				August 2008				September 2008							
			3/2	3/9	3/16	3/23	3/30	4/6	4/13	4/20	4/27	5/4	5/11	5/18	5/25	6/1	6/8	6/15	6/22	6/29	7/6	7/13	7/20	7/27	8/3	8/10	8/17	8/24	8/31	9/7	9/14	9/21	9/2
1st/Gle	ss																																
Full Closure	03/28/08	04/07/08								Cor	npl	ete	d A	pril	6, 2	200	8										2						
artial Closures - Weekend only	03/29/08	04/20/08																															
1st/Boy	/le																																
Full Closure	04/11/08	05/05/08											С	omj	olet	ed	Ma	y 4,	20	08													
artial Closures - Weekend only	04/25/08	06/08/08																															
1st/Sol	to																																
Full Closure	05/09/08	06/02/08																				Be	gan	on	Ju	ne	6, 2	008					
artial Closures - Weekend only	06/13/08	08/10/08														7																	
1st/Lore	ena			31	o a	CC	omr	noc	date	e th	e H	olle	enb	Pha eck																			
Full Closure	06/06/08	06/30/08		Police Station construction street closure. The full street closure began											Po	stp	one	d															
artial Closures - Weekend	09/4 5/09	09/21/08		on June 6 th and will last 4						4 w	eel	s.																					

Ν

Metro Gold Line Eastside Extension Deck Removal/Street Restoration Phase 3 – 1st/Soto



Concrete deck panels and steel deck beam removal over the 1st/Soto underground station.



New colored sidewalks were installed before street demolition and deck removal to maintain pedestrian access.

Phase 3 (1st/Soto) Deck Removal/Street Restoration began on June 6, 2008 and is scheduled to be completed by July 3, 2008. Phase 1 (1st/Gless) & Phase 2 (1st/Boyle) were completed on-time on April 6, 2008 and May 4, 2008 respectively.



Metro

6

Metro Gold Line Eastside Extension 1st/Soto Station Underground Construction



Trackwork installation at westbound tunnel interface at 1st/Soto underground station.

Steel reinforcement installation for concrete structures at the train platform level.



Metro Gold Line Eastside Extension At-Grade Construction Along 1st Street Lorena Street to Indiana Street



Construction of the tracks and guideway continues along 1st Street between Lorena Street and Indiana Street. The 1st/Indiana intersection was completed and re-opened with new colored sidewalks and stamped colored crosswalks on May 16, 2008.



Metro Gold Line Eastside Extension At-Grade Construction 3rd Street and Indiana Street



Construction of the Indiana Station and site work along the east side of Indiana Street progresses with track installation at the northeast corner of 3rd and Indiana. Street restoration at the 3rd Street and Indiana Street intersection was completed during the first week of May 2008. However, LADOT approval is required to tie the striping plan into the City's 4th Street Bridge detour work that is occurring to the west.



Metro Gold Line Eastside Extension At-Grade Construction Along 3rd Street



3rd/Ford - Maravilla Station

3rd/Mednik - East Los Angeles Civic Center Station

Construction of the trackwork guideway and installation of the overhead catenary power poles is nearing completion and station canopies are being erected along 3rd Street.



Metro Gold Line Eastside Extension Pomona/Atlantic Station





View of Pomona/Atlantic Station to the east
towards Atlantic Boulevard.Systems installation work progresses at the
Pomona/Atlantic Station.



Gold Line

11

Metro Gold Line Eastside Extension Pomona/Atlantic Station Parking

- On September 27, 2007, the Board approved funding for Engineering and Environmental Services for the design of a parking structure at the Pomona/Atlantic site.
- The design will include a multi-level parking structure with a minimum of 200 Transit-Dedicated parking spaces and provisions to allow for the future conversion for up to 7,500 square feet at the ground level for potential commercial space.
- The parking structure will be designed to the current zoning, building height and traffic restrictions and is subject to approval by the County of Los Angeles Department of Public Works.
- A design-build solicitation package will be advertised in July 2008 and Board approval for additional funding will be requested after the receipt of bids and acceptance of the lowest bidder. Construction NTP is scheduled for November 2008
- The parking structure will not be completed until after the forecasted July 2009 Revenue Operations Date (ROD) for the Metro Gold Line Eastside Extension Project. Based on our current schedule, the parking structure will open up five months after the July 2009 ROD.



Metro Gold Line Eastside Extension Pomona/Atlantic Site



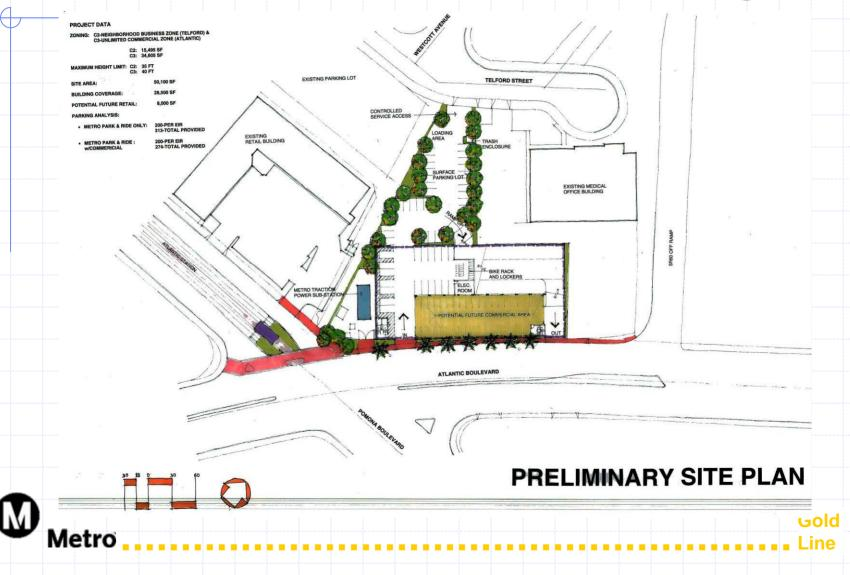
M

13

Gold

Line

Metro Gold Line Eastside Extension Pomona/Atlantic Station Parking



Metro Gold Line Eastside Extension Pomona/Atlantic Station Parking



PRELIMINARY ELEVATION



15

Gold

Line

Metro Gold Line Eastside Extension



Metro

End of Presentation



I-405 Sepulveda Pass Widening Project Project Update June 2008

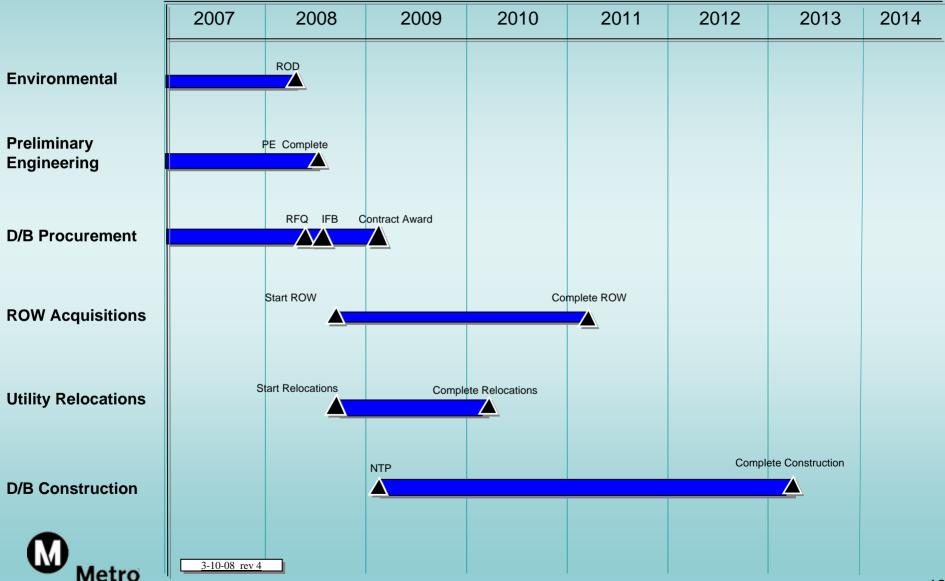






I-405 Sepulveda Pass Project Summary Schedule

Calendar Year





I-405 Sepulveda Pass Project Recent Accomplishments

- Caltrans issued Record of Decision (ROD) in April 2008
- Cooperative Agreement with Caltrans signed in May 2008
- Issued industry review documents in May 2008 and conducted industry review meeting on June 10, 2008





I-405 Sepulveda Pass Project Areas of Concern

- ✓ Estimated Project Budget may exceed funding
- Completion of freeway agreements between Caltrans and City and County of Los Angeles
- ✓ Significant utility issues (i.e., MWD water line)
- ✓ FHWA/Caltrans design approval process may cause schedule delays
- Contractor's concerns about Caltrans/LACMTA processes could result in fewer bids
- ✓ Lawsuits could delay project





Exposition Light Rail Transit Project



Monthly Project Status Update June 19, 2008



PHASE 1



Design

Design approximately 87% complete

Construction

Construction approximately 9% complete

Construction Packages

Negotiated 11 of the 19 construction packages

Third Party Agreements

Executed 5 of the 8 third party agreements



CPUC Grade Crossing Applications

- June 6th: Authority submits testimony
- June 23rd: Public Participation Hearing on Harvard Pedestrian tunnel at Foshay Learning Center
- July 30th: UCA and NFSR submit testimony
- August 6th: LAUSD submits testimony
- Week of August 11th: Evidentiary Hearings
- October 7th: ALJ Proposed Decision
- November 6th: Possible CPUC Commission Decision

CPUC Grade Crossing Applications (cont.)

- Environmental work on the Farmdale Alternatives is proceeding.
- Farmdale crossing approval by the CPUC is required by September, 2008 in order not to delay the project.
- Grade-separated direction by the CPUC will result in significant delays to the project.



Construction Progress





Installation of VCP Sewer Line at Exposition Blvd. and Watt Way

Construction Progress



Installation of Box Girders along Exposition and Flower



Construction Progress





Concrete Deck over Girders at Exposition and Flower

Construction Progress



Soil Removal in Segment B



29

Construction Progress





Temporary Pavement in Front of USC

Construction Progress



Installation of Chain Link Fence on K-rail along Exposition Blvd, between Vermont and 7th



31

Project Budget Summary

Construction Budget

- 11 of 19 construction packages have been negotiated in an amount totaling \$222 million
- Currently under running the revised construction budget

Project Budget

- All tasks are within the revised budget
- Remaining significant risks to the budget include:
 - Contracts yet to be negotiated (including Aerial Structures, Storage and Inspection Facility)
 - Contractor claims
 - Changes to Farmdale crossing
 - Changes to Harvard Pedestrian Tunnel
 - Change Orders





PHASE 2



Phase 2 Milestones													
Activity	Scheduled Completion Date	Forecast Completion Date	Status	Comments									
Scoping Meetings & Report	Mar-07	May-07	Complete										
Screening of Alternatives	May-07	Oct-07	Complete	Delay in receiving ridership model from Metro									
Administrative Draft to FTA	Oct-07	July-08		Delay due to need to recalibrate model received from Metro									
Start Public Hearings on Draft DEIS/DEIR	Feb-08	Fall-08		FTA must sign off on Draft DEIS before document can be circulated									
Board Adoption of LPA	May-08	Nov-08											
Request to enter Preliminary Engineering (PE)	May-08	Nov-08											

