U.S. Postal Service™ U.S. Postal Service™ **CERTIFIED MAIL® RECEIPT CERTIFIED MAIL® RECEIPT** 5834 5841 Domestic Mail Only Domestic Mail Only 2002 2002 Certified Mail Fee Extra Services & Fees (check box, add fee as appropriate)

Return Receipt (hardcopy) AG 0001 0001 Return Receipt (electronic) Return Receipt (electronic) Postmark Postmark Certified Mail Restricted Delivery Certified Mail Restricted Deliver Here Here Adult Signature Required Adult Signature Required Adult Signature Restricted Delivery \$ Adult Signature Restricted Delivery \$ 3090 3090 Total Postage and Fees Total Postage and Fees 7018 7018 Dal Jan Babruel

USPS Tracking®

FAQs >

Track Another Package +

Track Packages
Anytime, Anywhere

Get the free In ormed Delivery® feature to receive automated nc tifications on your packages

Learn More

(https://reg.usps.com

/xsell?app=UspsTools&ref=ho nepageBanner&appURL=https%3A%2F%2Finformeddelivery.usps.com/box/pages/intro/start.action)

Tracking Number: 70183090000120925841

Remove X

Your item has been delivered and is available at a PO Box at 8:42 am on February 3, 2020 in COVINA, CA 91723.



February 3, 2020 at 8:42 am Delivered, PO Box COVINA, CA 91723

α	
\mathbf{c}	
\overline{c}	
ā	
c	
Ż	

Tracking History	~
Product Information	~

See Less ∧

Can't find what you're looking for?

Go to our FAQs section to find answers to your tracking questions.

FAQs

1 of 1 5/7/2020, 9:09 AM



SGVCOG Officers

President

Cynthia Sternquist

1st Vice President **Margaret Clark**

2nd Vice President Becky Shevlin

3rd Vice President **Tim Hepburn**

Members
Alhambra
Arcadia
Azusa

Baldwin Park
Bradbury

Claremont Covina Diamond Bar Duarte El Monte

Glendora Industry Irwindale

La Cañada Flintridge

La Puente
La Verne
Monrovia
Montebello
Monterey Park
Pomona
Rosemead
San Dimas
San Gabriel
San Marino
Sierra Madre
South El Monte

South Pasadena

Temple City

West Covina

Walnut

First District, LA County Unincorporated Communities Fourth District, LA County

Unincorporated Communities
Fifth District, LA County

Fifth District, LA County
Unincorporated Communities

SGV Water Districts

Friday, January 31, 2020

Andrew Salas, Chairperson

Gabrieleno Band of Mission Indians-Kizh Nation

P.O. Box 393 Covina CA, 91723

RE: AB-52 Consultation Request for the State Route (SR) 57/60 Confluence at Grand Avenue and Golf Course Project, City of Diamond Bar, Los Angeles County, California.

Chairman Salas:

The San Gabriel Valley Council of Governments (SGVCOG) is the Lead Agency for environmental review of the SR 57/60 Confluence at Grand Avenue and Golf Course Project (Project) located at 22751 Golden Springs Drive in the City of Diamond Bar, California. The Project is approximately 173 acres. The Project is bordered to the northwest by SR 57/60, to the southeast and east by Golden Springs Dr., and to the northeast by South Prospector Rd. Grand Ave. bifurcates the Golf Course. Specifically, The Project is in Sections 3, 9, 10, and 16 of Township 2 South, Range 9 West, of the USGS San Dimas, Calif. 7.5-minute quadrangle map (Attachments 1-3). This Project will comply with CEQA regulations.

The SGVCOG and the Los Angeles County Department of Parks and Recreation and Metropolitan Transportation Authority propose to renovate the Diamond Bar Golf Course (Golf Course). Grand Avenue divides the existing Golf Course into two parts. There are currently six existing holes on the western part of the course and 12 holes on the eastern part of the course. An existing golf cart tunnel beneath Grand Avenue connects the two parts (i.e., west and east).

Planned freeway improvements would permanently incorporate 9.4 acres of the Golf Course, reducing the Golf Course from 171.3 acres to 161.9 acres and require the demolition of an existing maintenance facility. The Final Environmental Impact Report (EIR)/Finding Of No Significant Impact (FONSI) for the SR-57/SR-60 Confluence at Grand Avenue Project included mitigation measures to reconfigure the Golf Course so that it continues to function as an 18-hole golf course and the user experience is not diminished.

The proposed Project would realign and reconfigure six holes in the western part of the course and three in the eastern part of the course. This includes reconstructing bunkers and tee and green complexes for all holes. Holes 1, 2, 3, 4, 8, and 9 would be

reconstructed in their entirety with new fairways, bunkers, and tee and green complexes. The proposed Project would increase the overall existing course yardage from 6,801 yards to 6,848 yards. The total course par would remain unchanged at 72.

The following features of the Golf Course would be reconfigured:

- Holes 1, 2, 3, 4, 8 and 9 will be reconstructed in their entirety with new fairways, bunkers, and tee and green complexes.
- All remaining 18 tee complexes would be renovated.
- All remaining 18 green complexes, including greenside sand bunkers, would be renovated or reconstructed.
- All fairway sand bunkers would be renovated or reconstructed.
- Approximately 2,600 linear feet of existing concrete gutters would be removed (excavation depth of six inches) and replaced with approximately 7,676 linear feet of underground, low-flow drainage pipes across fairways and driving ranges (excavation depth of three feet and installation depth of two feet).
- The existing wall-to-wall cart path system would be retained; however, the exiting concrete cart paths would be reconfigured and replaced.
- The practice putting green would be reconstructed.
- The existing Hole 9 green complex would be converted to a practice pitching green with sand bunkers.
- The practice range tee would be located approximately 50 feet farther south to create a safer relationship between the practice range and Hole 2.
- Approximately 1,400 linear feet of concrete channel surface drains that bisect various holes throughout the golf course would be replaced with a drainpipe and covered with soil and grass (excavation depth of two feet).
- Protective netting and trees would be installed as required for safety and playability at the golf course. Existing netting adjacent to SR-57/SR-60 would be removed. Approximately 130-feet tall netting would be installed along the west side of the proposed Hole 8 (existing Hole 7) to prevent golf balls from reaching the freeway. Netting would also be installed along the proposed Holes 2 and 9 and along the practice range.
- The existing maintenance facility, which is located adjacent to SR-57/60, would be demolished. A new maintenance facility would be constructed approximately 700 feet west of the existing maintenance facility. The new maintenance facility would be up to 40,000 square feet in overall size and would include a maintenance building of up to 9,000 square feet. Water, power, and sewer utilities would be installed to serve the new maintenance facility.
- The Project would require the removal of between 150 to 200 trees, including approximately one oak tree. Indigenous oak trees with a diameter of 25 inches or more in circumference would be replaced at a 2:1 ratio in the same general area where the oak trees were removed. Replacement trees would be at least 15-gallon size specimens, measuring at least one-inch in diameter, and be from seed sources collected in Los Angeles County or Ventura County.

We are contacting you because the Gabrieleno Band of Mission Indians-Kizh Nation requested to be notified and provided information, under the provisions of the California Environmental Quality Act (CEQA) (Public Resources Code section 21080.3.1 subdivisions [b], [d] and [e]), also known as AB 52, regarding projects with the jurisdiction and within the traditional territory of your Tribe. Please consider this letter and preliminary Project information as the formal notification of the proposed Project. The SGVCOG is requesting to consult with your Tribe in order to identify tribal cultural resources that may be impacted by the proposed Project.

DUKE CRM has been retained to assist the SGVCOG with a cultural resource assessment. DUKE CRM conducted a preliminary records search at the South-Central Coastal Information Center (SCCIC) in April 2019 and an updated records search in January 2020. The results of the preliminary search indicate no cultural resources have been recorded within the Project; however, four prehistoric archaeological sites are located within one mile of the Project. Three of these sites, CA-LAN-852, -853, and -854 are small lithic artifact scatters. Recorded in 1988, one site, CA-LAN-1414, is also a small artifact scatter recorded but it underwent Phase II testing and evaluation in 2003, during which most of the surface artifact scatter was not relocated. The Phase II excavation recovered a sparse subsurface scatter of lithic flakes and ground stone tool fragments. CA-LAN-1414 was found to not be a significant resource as it lacked integrity due to mixing of soils from cattle in the upper 40-50 cm of the soil profile. DUKE CRM conducted a combined intensive and reconnaissance pedestrian survey of the Project area in November 2019 and no cultural resources were observed.

A Sacred Lands File search was requested from the Native American Heritage Commission in April 2019 which was positive for Sacred Lands.

RESPONSES AND COMMENTS

The SGVCOG would appreciate receiving any comments, issues and/or concerns relating to tribal cultural resources within the Project area. All information will be kept confidential.

Please respond within 30 days, pursuant to PRC 21080.3.1(d) to consult on this Project. If you have any questions or concerns with the Project, please do not hesitant to contact the SGVCOG at the information provided below:

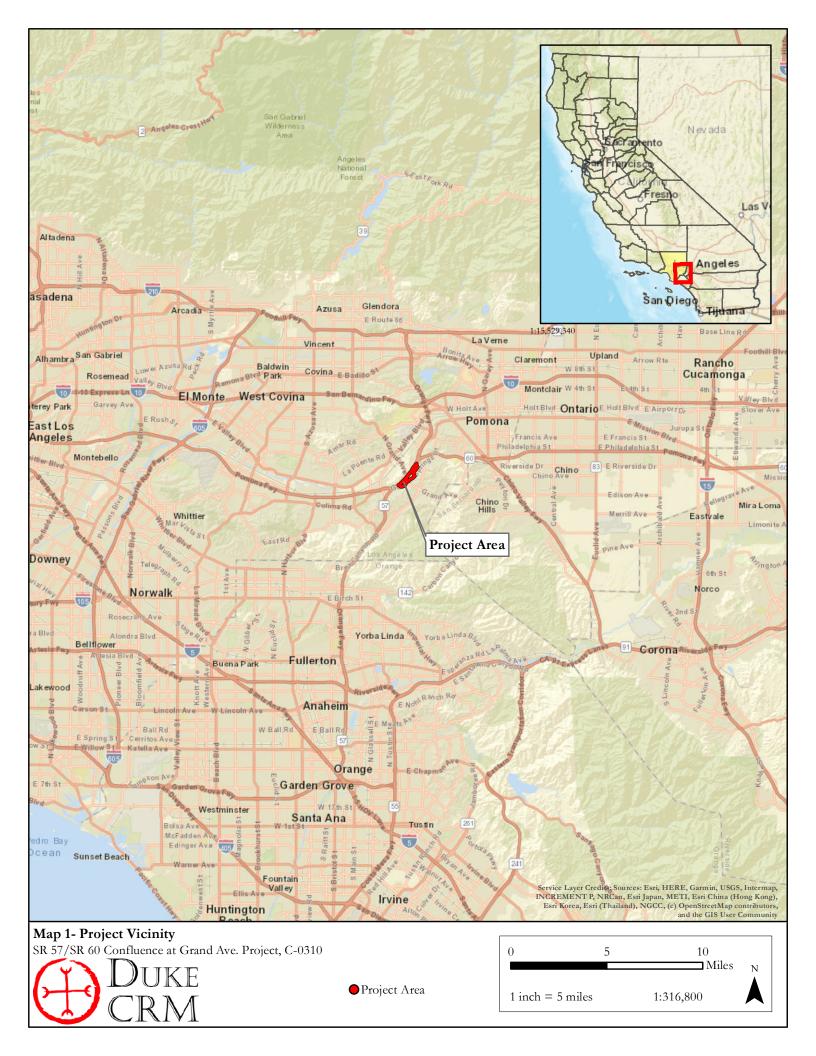
Mark Christoffels, Director of Capital Projects / Chief EngineerSan Gabriel Valley Council of Governments
1000 S. Fremont Avenue
Unit 42; Building A-10N, Suite 10-210
Alhambra, CA 91803
Phone: (626) 457-1800
mchristoffels@sgvcog.org

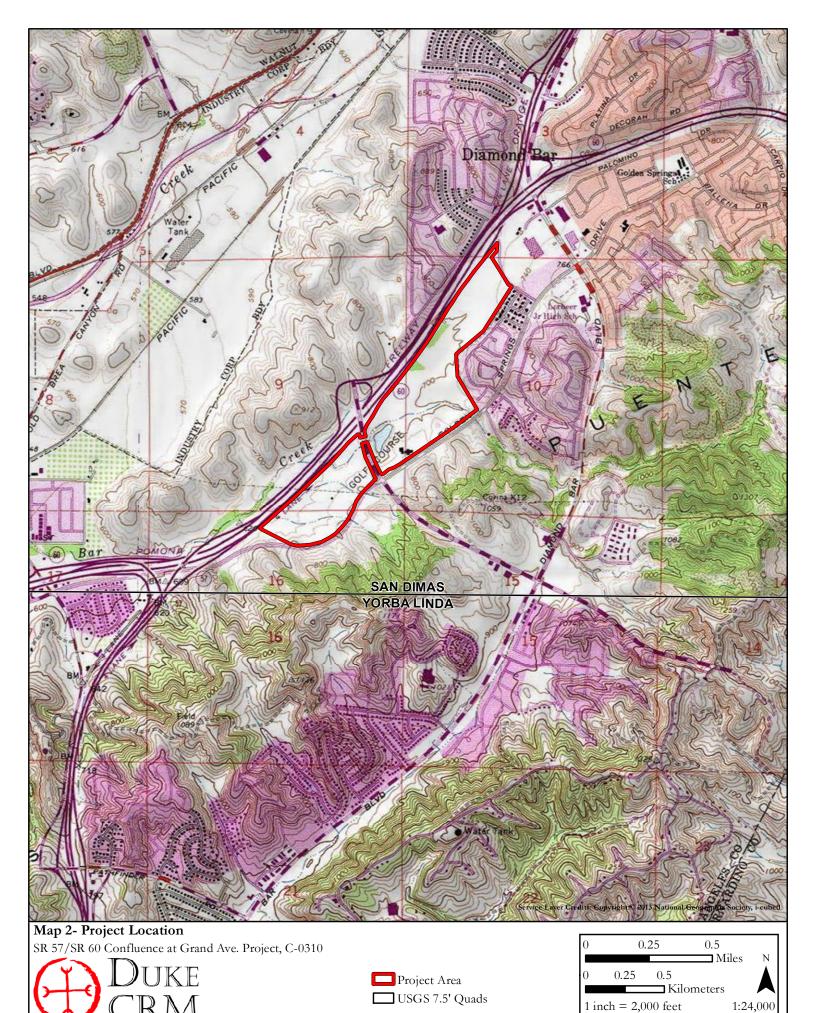
Sincerely,

Mark Christoffels, Director of Capital Projects / Chief Engineer

Attachments: Project Maps

Thank you for your attention to this matter.

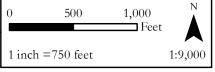












FAQs >

Track Another Package +

Track Packages
Anytime, Anywhere

Get the free In ormed Delivery® feature to receive automated no tifications on your packages

Learn More

(https://reg.usps.com

/xsell?app=UspsTools&ref=ho nepageBanner&appURL=https%3A%2F%2Finformeddelivery.usps.com/box/pages/intro/start.action)

Tracking Number: 70183090000120925834

Remove X

Your item was delivered at 9:33 am on February 6, 2020 in SAN GABRIEL, CA 91778.

Oblivered

February 6, 2020 at 9:33 am Delivered SAN GABRIEL, CA 91778

Tracking History

^

February 6, 2020, 9:33 am

Delivered

SAN GABRIEL, CA 91778

Your item was delivered at 9:33 am on February 6, 2020 in SAN GABRIEL, CA 91778.

February 5, 2020, 7:16 am

Available for Pickup

SAN GABRIEL, CA 91778

February 5, 2020, 4:15 am

Arrived at Unit

SAN GABRIEL, CA 91778

February 4, 2020, 7:44 pm

Departed USPS Regional Facility

SANTA ANA CA DISTRIBUTION CENTER

February 4, 2020

In Transit to Next Facility

1 of 2 5/7/2020, 2:04 PM

See Less ∧

Can't find what you're looking for?

Go to our FAQs section to find answers to your tracking questions.

FAQs

l :

2 of 2 5/7/2020, 2:04 PM



SGVCOG Officers

Friday, January 31, 2020

President

Cynthia Sternquist

1st Vice President Margaret Clark

2nd Vice President **Becky Shevlin** 3rd Vice President

Tim Hepburn

Members

Alhambra

Arcadia Azusa Baldwin Park Bradbury

Bradbury
Claremont
Covina
Diamond Bar
Duarte
El Monte
Glendora
Industry
Irwindale

La Cañada Flintridge

La Puente La Verne Monrovia Montebello Monterey Park Pomona Rosemead San Dimas San Gabriel San Marino Sierra Madre South El Monte South Pasadena Temple City Walnut West Covina

First District, LA County Unincorporated Communities Fourth District, LA County Unincorporated Communities Fifth District, LA County

Unincorporated Communities

SGV Water Districts

Anthony Morales, Chairperson

Gabrieleno/Tongva San Gabriel Band of Mission Indians

P.O. Box 693

San Gabriel CA, 91778

RE: AB-52 Consultation Request for the State Route (SR) 57/60 Confluence at Grand Avenue and Golf Course Project, City of Diamond Bar, Los Angeles County, California.

Chairman Morales:

The San Gabriel Valley Council of Governments (SGVCOG) is the Lead Agency for environmental review of the SR 57/60 Confluence at Grand Avenue and Golf Course Project (Project) located at 22751 Golden Springs Drive in the City of Diamond Bar, California. The Project is approximately 173 acres. The Project is bordered to the northwest by SR 57/60, to the southeast and east by Golden Springs Dr., and to the northeast by South Prospector Rd. Grand Ave. bifurcates the Golf Course. Specifically, The Project is in Sections 3, 9, 10, and 16 of Township 2 South, Range 9 West, of the USGS San Dimas, Calif. 7.5-minute quadrangle map (Attachments 1-3). This Project will comply with CEQA regulations.

The SGVCOG and the Los Angeles County Department of Parks and Recreation and Metropolitan Transportation Authority propose to renovate the Diamond Bar Golf Course (Golf Course). Grand Avenue divides the existing Golf Course into two parts. There are currently six existing holes on the western part of the course and 12 holes on the eastern part of the course. An existing golf cart tunnel beneath Grand Avenue connects the two parts (i.e., west and east).

Planned freeway improvements would permanently incorporate 9.4 acres of the Golf Course, reducing the Golf Course from 171.3 acres to 161.9 acres and require the demolition of an existing maintenance facility. The Final Environmental Impact Report (EIR)/Finding Of No Significant Impact (FONSI) for the SR-57/SR-60 Confluence at Grand Avenue Project included mitigation measures to reconfigure the Golf Course so that it continues to function as an 18-hole golf course and the user experience is not diminished.

The proposed Project would realign and reconfigure six holes in the western part of the course and three in the eastern part of the course. This includes reconstructing bunkers and tee and green complexes for all holes. Holes 1, 2, 3, 4, 8, and 9 would be

would be reconstructed in their entirety with new fairways, bunkers, and tee and green complexes. The proposed Project would increase the overall existing course yardage from 6,801 yards to 6,848 yards. The total course par would remain unchanged at 72.

The following features of the Golf Course would be reconfigured:

- Holes 1, 2, 3, 4, 8 and 9 will be reconstructed in their entirety with new fairways, bunkers, and tee and green complexes.
- All remaining 18 tee complexes would be renovated.
- All remaining 18 green complexes, including greenside sand bunkers, would be renovated or reconstructed.
- All fairway sand bunkers would be renovated or reconstructed.
- Approximately 2,600 linear feet of existing concrete gutters would be removed (excavation depth of six inches) and replaced with approximately 7,676 linear feet of underground, low-flow drainage pipes across fairways and driving ranges (excavation depth of three feet and installation depth of two feet).
- The existing wall-to-wall cart path system would be retained; however, the exiting concrete cart paths would be reconfigured and replaced.
- The practice putting green would be reconstructed.
- The existing Hole 9 green complex would be converted to a practice pitching green with sand bunkers.
- The practice range tee would be located approximately 50 feet farther south to create a safer relationship between the practice range and Hole 2.
- Approximately 1,400 linear feet of concrete channel surface drains that bisect various holes throughout the golf course would be replaced with a drainpipe and covered with soil and grass (excavation depth of two feet).
- Protective netting and trees would be installed as required for safety and playability at the golf course. Existing netting adjacent to SR-57/SR-60 would be removed. Approximately 130-feet tall netting would be installed along the west side of the proposed Hole 8 (existing Hole 7) to prevent golf balls from reaching the freeway. Netting would also be installed along the proposed Holes 2 and 9 and along the practice range.
- The existing maintenance facility, which is located adjacent to SR-57/60, would be demolished. A new maintenance facility would be constructed approximately 700 feet west of the existing maintenance facility. The new maintenance facility would be up to 40,000 square feet in overall size and would include a maintenance building of up to 9,000 square feet. Water, power, and sewer utilities would be installed to serve the new maintenance facility.
- The Project would require the removal of between 150 to 200 trees, including approximately one oak tree. Indigenous oak trees with a diameter of 25 inches or more in circumference would be replaced at a 2:1 ratio in the same general area where the oak trees were removed. Replacement trees would be at least 15-gallon size specimens, measuring at least one-inch in diameter, and be from seed sources collected in Los Angeles County or Ventura County.

We are contacting you because the Gabrieleno/Tongva San Gabriel Band of Mission Indians requested to be notified and provided information, under the provisions of the California Environmental Quality Act (CEQA) (Public Resources Code section 21080.3.1 subdivisions [b], [d] and [e]), also known as AB 52, regarding projects with the jurisdiction and within the traditional territory of your Tribe. Please consider this letter and preliminary Project information as the formal notification of the proposed Project. The SGVCOG is requesting to consult with your Tribe in order to identify tribal cultural resources that may be impacted by the proposed Project.

DUKE CRM has been retained to assist the SGVCOG with a cultural resource assessment. DUKE CRM conducted a preliminary records search at the South-Central Coastal Information Center (SCCIC) in April 2019 and an updated records search in January 2020. The results of the preliminary search indicate no cultural resources have been recorded within the Project; however, four prehistoric archaeological sites are located within one mile of the Project. Three of these sites, CA-LAN-852, -853, and -854 are small lithic artifact scatters. Recorded in 1988, one site, CA-LAN-1414, is also a small artifact scatter recorded but it underwent Phase II testing and evaluation in 2003, during which most of the surface artifact scatter was not relocated. The Phase II excavation recovered a sparse subsurface scatter of lithic flakes and ground stone tool fragments. CA-LAN-1414 was found to not be a significant resource as it lacked integrity due to mixing of soils from cattle in the upper 40-50 cm of the soil profile. DUKE CRM conducted a combined intensive and reconnaissance pedestrian survey of the Project area in November 2019 and no cultural resources were observed.

A Sacred Lands File search was requested from the Native American Heritage Commission in April 2019 which was positive for Sacred Lands.

RESPONSES AND COMMENTS

The SGVCOG would appreciate receiving any comments, issues and/or concerns relating to tribal cultural resources within the Project area. All information will be kept confidential.

Please respond within 30 days, pursuant to PRC 21080.3.1(d) to consult on this Project. If you have any questions or concerns with the Project, please do not hesitant to contact the SGVCOG at the information provided below:


Mark Christoffels, Director of Capital Projects / Chief EngineerSan Gabriel Valley Council of Governments
1000 S. Fremont Avenue
Unit 42; Building A-10N, Suite 10-210
Alhambra, CA 91803
Phone: (626) 457-1800
mchristoffels@sgvcog.org


Sincerely,

Mark Christoffels, Director of Capital Projects / Chief Engineer

Attachments: Project Maps

Thank you for your attention to this matter.














Nick Hearth

From: Megan Wilson

Sent: Monday, February 24, 2020 2:36 PM admin@gabrielenoindians.org

Cc: Nick Hearth

Subject: AB-52 Consultation Reguest (Follow up) for the State Route (SR) 57/60 Confluence at

Grand Avenue and Golf Course Project, City of Diamond Bar, Los Angeles County,

California

Attachments: AB52 SR57_60 Renovation and Golf Course Project_SALAS_EMAIL.pdf

Follow Up Flag: Flag for follow up

Flag Status: Flagged

Good afternoon,

Please see the digital version of an AB52 request for consultation, regarding the State Route (SR) 57/60 Confluence at Grand Avenue and Golf Course Project. The attached letter was originally sent out via Certified Mail on January 31, 2020. You may respond to this email, or directly to the lead agency contact. Their information is provided below:

Mark Christoffels, Director of Capital Projects / Chief EngineerSan Gabriel Valley Council of Governments 1000 S. Fremont Avenue Unit 42; Building A-10N, Suite 10-210 Alhambra, CA 91803 Phone: (626) 457-1800 mchristoffels@sgvcog.org

Thank you for your attention to this matter,

Megan Wilson, M.A., RPA Archaeologist/GIS Analyst meganwilson@dukecrm.com

DUKE CULTURAL RESOURCES MANAGEMENT

DUKE CRM 18 Technology Dr., Ste. 103 Irvine, CA 92618 949-356-6563 www.dukecrm.com

Nick Hearth

From: Megan Wilson

Sent: Monday, February 24, 2020 2:38 PM

To: GTTribalcouncil@aol.com

Cc: Nick Hearth

Subject: AB-52 Consultation Request (Follow up) for the State Route (SR) 57/60 Confluence at

Grand Avenue and Golf Course Project, City of Diamond Bar, Los Angeles County,

California

Attachments: AB52 SR57_60 Renovation and Golf Course Project_MORALES_EMAIL.pdf

Follow Up Flag: Flag for follow up

Flag Status: Flagged

Good afternoon,

Please see the digital version of an AB52 request for consultation, regarding the State Route (SR) 57/60 Confluence at Grand Avenue and Golf Course Project. The attached letter was originally sent out via Certified Mail on January 31, 2020. You may respond to this email, or directly to the lead agency contact. Their information is provided below:

Mark Christoffels, Director of Capital Projects / Chief EngineerSan Gabriel Valley Council of Governments 1000 S. Fremont Avenue
Unit 42; Building A-10N, Suite 10-210
Alhambra, CA 91803
Phone: (626) 457-1800
mchristoffels@sgvcog.org

Thank you for your attention to this matter,

Megan Wilson, M.A., RPA Archaeologist/GIS Analyst meganwilson@dukecrm.com

DUKE CULTURAL RESOURCES MANAGEMENT

DUKE CRM 18 Technology Dr., Ste. 103 Irvine, CA 92618 949-356-6563 www.dukecrm.com

Nick Hearth

From: Maria Levario <maria@gpaconsulting-us.com>

Sent: Thursday, May 7, 2020 9:03 AM

To: Nick Hearth; Curt Duke

Cc: George Gorman; Nicole Greenfield; Sylvia Vega FW: Diamond Bar Golf Course - Tribal Consultation **Subject:**

Good morning Nick,

Please see below for the response Mark Christoffels received from Andrew Salas yesterday. In light of the fact that he indicates that he did not receive the letter and the COVID 19 Update – what do you recommend? It appears that they do want consultation – should SGVCOG expect a formal letter request or is his email enough?

Thanks, Maria

MARIA LEVARIO

Senior Associate Environmental Planner | maria@gpaconsulting-us.com | (310) 792-2690 GPA CONSULTING | www.gpaconsulting-us.com









From: Mark Christoffels <mchristoffels@sgvcog.org>

Sent: Thursday, May 7, 2020 8:07 AM

To: Maria Levario <maria@gpaconsulting-us.com>; JD Ballas <JDBallas@wke-inc.com>

Subject: FW: Diamond Bar Golf Course - Tribal Consultation

FYI, I reminded him we sent the letter certified. Assuming you have a receipt as proof he got it? Nevertheless it appears they were given more time. I asked him for a phone contact so Maria can follow up with a verbal conversation

From: Andrew Salas [mailto:gabrielenoindians@yahoo.com]

Sent: Wednesday, May 6, 2020 10:21 PM

To: Mark Christoffels < mchristoffels@sgvcog.org >

Cc: Kara Grant <kara@grant-law.net>; Matt Teutimez.Kizh Gabrieleno <Matt.Teutimez@gmail.com>

Subject: Re: Diamond Bar Golf Course - Tribal Consultation

Hello Mr. Christoffels

Thank you for your email. To be honest this is the first I've heard about this project from you the lead agency. Knowing that this area location is sensitive to tribal cultural resources I would of engaged in consulted with you. However because i didn't receive information from you regarding the project I was unaware. Also please understand because of COVID -19 there's been a great deal of delays regarding AB52 consultation. As you can see the Governor has issued a executive order to extend tribal consultation timelines under AB52. Perhaps we can arrange a consultation between you the lead agency and our tribal government. Please let me know if you concur. Thank you for your time.

Greetings Tribal Liaisons:

Yesterday afternoon, in recognition of the fact that many tribes are currently focused on dealing with the impacts of COVID-19, Governor Newsom issued the attached Executive Order to extend tribal consultation timelines under AB 52.

The Executive Order suspends the timeframes within which a California Native American tribe must request consultation and the lead agency must begin the consultation process for a period of 60 days, effective April 22, 2020, in consideration that tribal capacity to engage in or request consultation may be limited at this time.

In addition, the order will allow certain posting, filing and notice requirements under the California Environmental Quality Act (CEQA) to be satisfied through electronic means to allow public access and involvement consistent with COVID-19 public health concerns.

Please let me know if you have any follow up questions or concerns. Feel free to forward to relevant parties.

Best,

Christina E. Snider

Tribal Advisor

Office of Governor Gavin Newsom

e: christina.snider@gov.ca.gov

o: 916.319.9219

Sent from my iPhone

On May 6, 2020, at 4:09 PM, Mark Christoffels < mchristoffels@sgvcog.org wrote:

Since we have not received a response on the attached, this letter is to confirm that we have satisfied the tribal consultation requirement for the environmental clearance of the golf course modification project and that there are no tribal concerns with the proposed work.

Mark Christoffels Chief Engineer San Gabriel Valley Council of Governments 4900 Rivergrade Road Irwindale, CA 91706 626-962-9292

<a href="mailto: AB52 SR57 60 Renovation and Golf Course Project_SALAS_EMAIL.PDF>