
Draft Environmental Impact Report Appendix 3.13-C: Historical Society Contact Program

C LINE (GREEN) EXTENSION TO TORRANCE





Draft Environmental Impact Report

Appendix 3.13-C: Historical Society Contact Program

January 2023





AECOM 401 West A Street Suite 1200 San Diego, CA 92101 aecom.com

November 30, 2020

Green Line Extension to Torrance Project

Los Angeles Conservancy 523 West Sixth Street, Suite 826 Los Angeles, CA 90014

Subject: Green Line Extension to Torrance Project, Los Angeles County, California

Los Angeles Conservancy:

AECOM is conducting a cultural resources analysis for the proposed Green Line Extension to Torrance Project, located in Los Angeles County, California. The Los Angeles County Metropolitan Transportation Authority (Metro) has initiated a Draft Environmental Impact Report (EIR) for the Green Line Extension to Torrance Project (Project) pursuant to the California Environmental Quality Act (CEQA). Metro is the lead agency for the Project. The Project is a proposed light rail transit (LRT) line that would extend approximately 4.5 miles from the end of the existing Metro Green Line in Redondo Beach southeast to Torrance. The proposed LRT line would connect the Metro system further into the South Bay, serving the cities of Redondo Beach, Lawndale, and Torrance. The Project Area is primarily urbanized, with a widerange of existing and planned land uses.

The Project is located within the Hollywood, Inglewood, and Torrance, California United States Geological Survey (USGS) 7.5-minute quadrangle maps (Enclosure 1, Project Map).

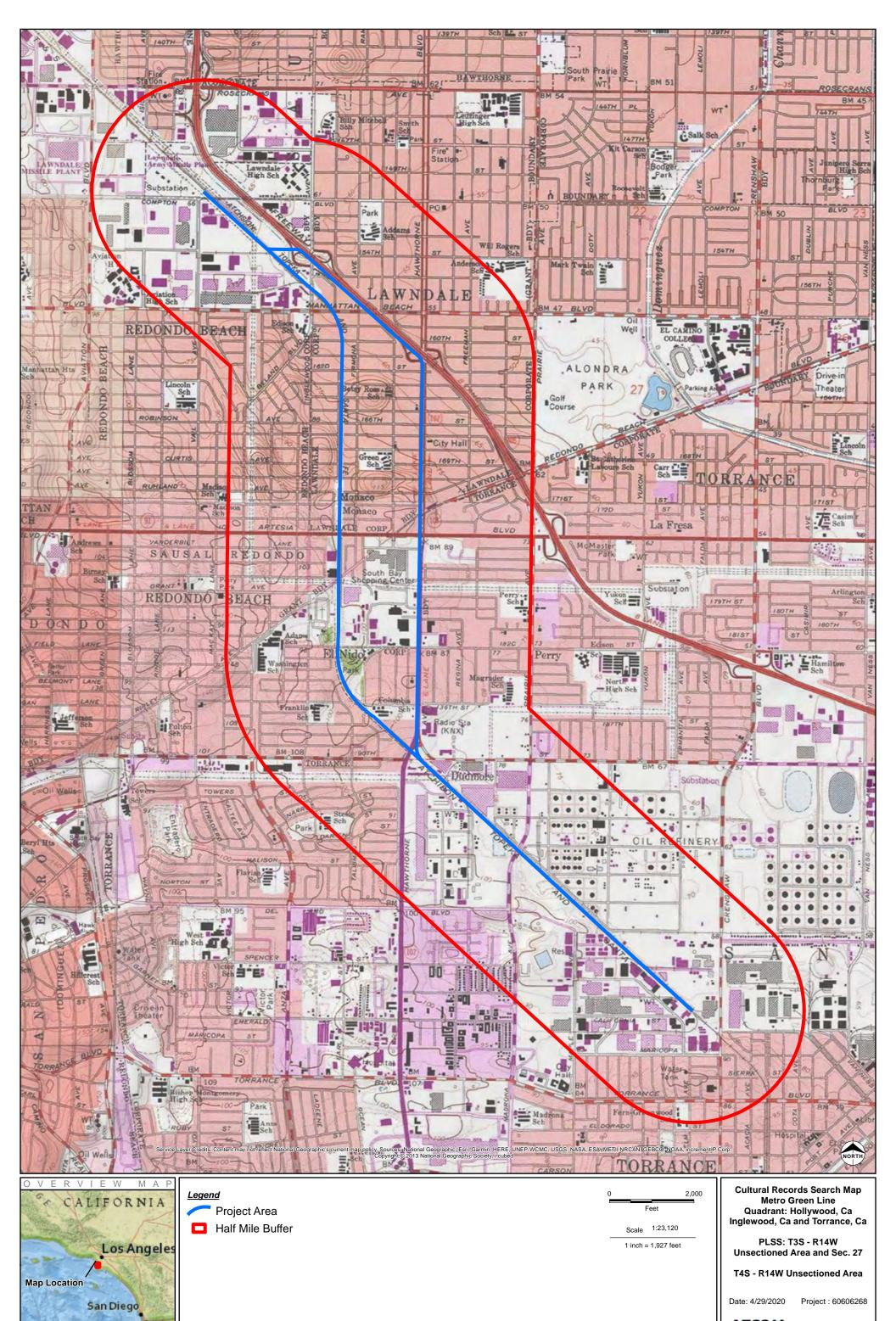
The purpose of this letter is to solicit your knowledge regarding any cultural resources of concern near the project area. Please contact us if you have any information that you would like to contribute to the cultural resources report. A project map is provided for your reference. Please return the enclosed reply form with any comments at your earliest convenience.

Sincerely,

Monica Wilson Architectural Historian

AECOM D +1-619-610-7631 M +1-951-403-4050 Monica.wilson@aecom.com

Enclosures: Project Map; Response Form



Path: C:\Users\stevensona1\Desktop\60606268 - Bay Area ART TO8\MXD\MetroGreenline_RecordsSearch_11x17.mxd | Coordinate System: NAD 1983 UTM Zone 11N | User: stevensona1

Tijua

A=COM Figure 1

CONTACT PROGRAM RESPONSE FORM Green Line Extension to Torrance Project, Los Angeles County, California

O	rganization Name:
Ple	ase check all that apply:
	Please call me to discuss the project further; my day-time phone number is ()or my evening phone number is ()
	I have further comments as provided below
	I do not have any comments
Co	mments:
C! a	
51 9	nature:
	Date



AECOM 401 West A Street Suite 1200 San Diego, CA 92101 aecom.com

November 30, 2020

Green Line Extension to Torrance Project

Redondo Beach Historical Society PO Box 978 Redondo Beach, CA 90277

Subject: Green Line Extension to Torrance Project, Los Angeles County, California

Redondo Beach Historical Society:

AECOM is conducting a cultural resources analysis for the proposed Green Line Extension to Torrance Project, located in Los Angeles County, California. The Los Angeles County Metropolitan Transportation Authority (Metro) has initiated a Draft Environmental Impact Report (EIR) for the Green Line Extension to Torrance Project (Project) pursuant to the California Environmental Quality Act (CEQA). Metro is the lead agency for the Project. The Project is a proposed light rail transit (LRT) line that would extend approximately 4.5 miles from the end of the existing Metro Green Line in Redondo Beach southeast to Torrance. The proposed LRT line would connect the Metro system further into the South Bay, serving the cities of Redondo Beach, Lawndale, and Torrance. The Project Area is primarily urbanized, with a widerange of existing and planned land uses.

The Project is located within the Hollywood, Inglewood, and Torrance, California United States Geological Survey (USGS) 7.5-minute quadrangle maps (Enclosure 1, Project Map).


The purpose of this letter is to solicit your knowledge regarding any cultural resources of concern near the project area. Please contact us if you have any information that you would like to contribute to the cultural resources report. A project map is provided for your reference. Please return the enclosed reply form with any comments at your earliest convenience.

Sincerely,

Monica Wilson Architectural Historian

AECOM D +1-619-610-7631 M +1-951-403-4050 Monica.wilson@aecom.com

Enclosures: Project Map; Response Form



Path: C:\Users\stevensona1\Desktop\60606268 - Bay Area ART TO8\MXD\MetroGreenline_RecordsSearch_11x17.mxd | Coordinate System: NAD 1983 UTM Zone 11N | User: stevensona1

Tijua

A=COM Figure 1

CONTACT PROGRAM RESPONSE FORM Green Line Extension to Torrance Project, Los Angeles County, California

O	rganization Name:
Ple	ase check all that apply:
	Please call me to discuss the project further; my day-time phone number is ()or my evening phone number is ()
	I have further comments as provided below
	I do not have any comments
Co	mments:
C! a	
51 9	nature:
	Date



AECOM 401 West A Street Suite 1200 San Diego, CA 92101 aecom.com

November 30, 2020

Green Line Extension to Torrance Project

Torrance Historical Society 1345 Post Ave Torrance, CA 90501

Subject: Green Line Extension to Torrance Project, Los Angeles County, California

Torrance Historical Society:

AECOM is conducting a cultural resources analysis for the proposed Green Line Extension to Torrance Project, located in Los Angeles County, California. The Los Angeles County Metropolitan Transportation Authority (Metro) has initiated a Draft Environmental Impact Report (EIR) for the Green Line Extension to Torrance Project (Project) pursuant to the California Environmental Quality Act (CEQA). Metro is the lead agency for the Project. The Project is a proposed light rail transit (LRT) line that would extend approximately 4.5 miles from the end of the existing Metro Green Line in Redondo Beach southeast to Torrance. The proposed LRT line would connect the Metro system further into the South Bay, serving the cities of Redondo Beach, Lawndale, and Torrance. The Project Area is primarily urbanized, with a widerange of existing and planned land uses.

The Project is located within the Hollywood, Inglewood, and Torrance, California United States Geological Survey (USGS) 7.5-minute quadrangle maps (Enclosure 1, Project Map).


The purpose of this letter is to solicit your knowledge regarding any cultural resources of concern near the project area. Please contact us if you have any information that you would like to contribute to the cultural resources report. A project map is provided for your reference. Please return the enclosed reply form with any comments at your earliest convenience.

Sincerely,

Monica Wilson Architectural Historian

AECOM D +1-619-610-7631 M +1-951-403-4050 Monica.wilson@aecom.com

Enclosures: Project Map; Response Form



Path: C:\Users\stevensona1\Desktop\60606268 - Bay Area ART TO8\MXD\MetroGreenline_RecordsSearch_11x17.mxd | Coordinate System: NAD 1983 UTM Zone 11N | User: stevensona1

Tijua

A=COM Figure 1

CONTACT PROGRAM RESPONSE FORM Green Line Extension to Torrance Project, Los Angeles County, California

O	rganization Name:
Ple	ase check all that apply:
	Please call me to discuss the project further; my day-time phone number is ()or my evening phone number is ()
	I have further comments as provided below
	I do not have any comments
Co	mments:
C! a	
51 9	nature:
	Date