Link Union Station

DRAFT – Phase I Environmental Site Assessment *October 2016*







Appendix A Tables





(THIS PAGE INTENTIONALLY LEFT BLANK)





Table A1.	. Poten	tial Sites of Concern	to the Proje	ct Area						
HDR Map Number ¹	EDR Map Code ²	Site Name	Address	Regulatory Listings ³	Contaminants of Concern	EnviroStor or GeoTracker Agency Information	Upgradient/ Downgradient and Location	Associated Photo (Appendix K)	Determination/ Risk Ranking	Phase II Recommendation
1.	2		138 San Fernando	ENVIROSTOR	Acid	Status: Certified O&M-Land Use Restrictions Only as of March, 1995 (19360528). Disposal pit of buried battery cases is capped on-site (Appendix J-1).	Crossgradient	No	CREC/Low Risk	No
			Road			Disposal pit of buried battery cases is capped on-site (Appendix J-1).	The site is located east of LA River		Due to concrete river barrier	
2.	3		1831 Pasadena	CA LUST (2)	TPHs	Status: Case closed as of March, 2002 (T0603793073). LUST leak was reported in July, 1999. Case was closed in February, 2010 (Appendix D).	Crossgradient	No	HREC/ Low Risk	No
			Avenue			july, 1999. Case was closed in rebruary, 2010 (Appendix D).	The site is located east of LA River		Due to concrete river barrier	
3.	4		1796 Spring Street	CA HIST CORTESE, CA LUST	TPHs	Status: Case closed as of January, 2010 (T0603700788). Removal of three gasoline, one diesel, and one waste oil LUSTs in 1987 and 1991. Monitoring occurred	Crossgradient	No	HREC/Low Risk	No
			Street			between 2002 and 2009 (Appendix J-3).	The site is located east of LA River		Due to concrete river barrier	
4.	4		216 Avenue 18	US BROWNFIELDS	Undetermined	No additional data was available on GeoTracker or EnviroStor.		No	REC/Low Risk	No
							Site is located east of LA River		Due to concrete river barrier	
5.	5		1746 Spring Street	CA HIST UST, CA BOND EXP. PLAN,		Status: Pollution characterization (19290289).	Upgradient	Photo 3	CREC/Moderate Risk	No
			Street	CA HIST CORTESE,	cis-1,2-DCE and vinyl	Certified O&M-Land Use Restrictions Only as of June, 2014.	Located 1,200 feet north of Segment 5		Land Use	
				CA LUST, ENVIROSTOR	chloride	A total of 462.55 tons of lead contaminated soil and 630 cubic yards of total petroleum hydrocarbons (TPHs) contaminated soils were removed. The groundwater monitoring program implemented at the Site has collected groundwater contaminant data over a 20 year period. The results have documented a continual source of contaminants of concern (COCs) migrating on-site from an upgradient source(s). All of the principal volatile organic compounds (VOCs) at the site have historically been detected in the up-gradient monitoring wells. Currently, cis-1,2-DCE and vinyl chloride are the primary COCs migrating on-site at concentrations above numerical cleanup goals from an unidentified off-site source (Appendix J-5).			Restrictions	
6.		Railroad/S. CA		CA HIST CORTESE , CA LUST	TPHs	Status: Case closed as of December, 1997 (T0603700512). LUST leak reported November, 1990 (Appendix D).	Upgradient The site is located 1,800 feet	No	HREC/Low Risk Due to distance	No
		Transportation					west of Segment 5			
7.	8	Domenich Basso, Inc.		CA LUST	TPHs	Status: Case closed as of November, 2001 (T0603790010). LUST in March,	Upgradient	No	HREC/Low Risk	No
			Broadway			1991 and January, 2001 (Appendix D)	The site is located 2,500 feet northwest of Segment 5		Due to distance	





HDR Map Number ¹	EDR Map Code ²	Site Name	Address	Regulatory Listings³	Contaminants of Concern	EnviroStor or GeoTracker Agency Information	Upgradient/ Downgradient and Location	Associated Photo (Appendix K)	Determination/	Phase II Recommendation
8.		·	1620 Spring Street	CA HIST CORTESE, CA LUST	TPHs	Status: Case closed as of January, 1997 (T0603700500). LUST reported August, 1990 (Appendix D).	Upgradient The site is located 1,000 feet northwest of Segment 5	No	HREC/Low Risk Due to distance	No
9.		Truflex Rubber / Sage Property	1667 Main Street	SEMS-ARCHIVE, CA HIST CORTESE, ENVIROSTOR	TPHs	Status: Case closed as of April, 2002 (SL204DC2386). Cleanup program site. Leak was reported January, 1965, and a NFA Letter was issued April, 2002 (Appendix D).	Upgradient The site is located 1,500 feet north of Segment 5	No	HREC/Low Risk Due to distance	No
10.		Los Angeles Naval	Stadium	CA HIST UST, CA LUST CA CORTESE, CA HIST CORTESE	TPHs	Status: Case closed as of May, 1998 (T0603700529). Cleanup program site for non-petroleum hydrocarbon leak. Status: Inactive, needs evaluation as of July, 2005 (19970021). Former defense site. Site was to be deeded to the City of Los Angeles in July, 1997. Monitoring has occurred on-site since January, 2005 (Appendix J-10).	Upgradient The site is located 3,700 feet northwest of Segment 5	No	REC/Low Risk Due to distance	No
11.		Los Angeles Albion Riverside Park Project Ross Swiss Dairies		US BROWNFIELDS, CA HIST CORTESE CA LUST (2), CA UST	TPHs	Status: Case closed as of January, 2014 (T10000003600). Anheuser-Busch Brewing was on-site in the 1910s. LUST site for diesel and gasoline tanks, removed in 2012 with excavation of 9,537 tons of soil between January, 2011 and October, 2013. Status: Case Closed as of November, 1996 (T0603700787). Diesel LUST reported March, 1992 (Appendix J-11).	Upgradient The site is located east of LA River	No	HREC/Low Risk Due to LA River barrier	No
12.		Valspar Corporation/Smiland Paint Company		CA HIST CORTESE, CA LUST	VOCs	Status: Case closed as of January, 2010 (T0603770626). Paint manufacturing occurred on-site from 1937 to 1985. Two 7,500 solvent/thinner USTs were abandoned in place at an unknown date. Soil, soil vapor, groundwater, and forensic geochemical studies were conducted. Four USTs were removed in 1985. Free product was encountered on the water table, which was determined to be naturally occurring (Appendix J-12).	The site is located east of LA	No	HREC/Low Risk Due to LA River barrier	No
13.			625 Lamar Street	CA LUST CA HIST CORTESE, CA LUST CA UST	TPHs	Status Case closed as of July, 1997 (T0603700794). Leak reported in September, 1989. Status: Case closed as of February, 2008 (T0603797339). Excavation cleanup action completed May, 2007.	Upgradient The site is located east of LA River	No	HREC/Low Risk Due to LA River barrier	No
14.	12		1754 Main Street	CA UST	Undetermined	Status: Registered UST. No additional data was available on GeoTracker or EnviroStor.	Upgradient The site is located east of LA River	No	None/Low Risk No documented releases and LA River barrier	No





Table A1.	Poten	tial Sites of Concern	to the Proje	ct Area						
HDR Map Number ¹	EDR Map Code ²	Site Name	Address	Regulatory Listings³	Contaminants of Concern	EnviroStor or GeoTracker Agency Information	Upgradient/ Downgradient and Location	Associated Photo (Appendix K)	Determination/	Phase II Recommendation
15.		Facility		CA HIST CORTESE, CA LUST , CA UST	TPHs	Status: Case closed as of September, 2005 (T0603700802). LUST leak was reported September, 1990. Excavations of contaminated soil occurred in June 1997, and monitoring continued through April, 2003 to September, 2005. The site received NFA in September 2005, and the case was closed.	Upgradient The site is located east of LA River	No	HREC/Low Risk Due to LA River barrier	No
16.	13	Western Brassworks	1440 Spring Street	CA LUST	Fuel and Metals	Status: Closed case as of December, 2009 (T0603799555). Five USTs were removed between May and June, 2003. Excavation of 7,398 tons of TPH contaminated soil was completed at that time. Groundwater monitoring indicates the groundwater is contaminated with TPH-diesel range (Dx) above applicable cleanup criteria, with a groundwater flow direction to the southeast (Appendix D).	Upgradient The site is located 1,900 feet northwest Segment 5	No	HREC/Moderate Risk Due to groundwater contamination	Yes
17.			Street	SEMS-ARCHIVE, CORRATS, 2020 COR ACTION, US FIN ASSUR, CA HIST CORTESE, CA LUST, CA UST, ENVIROSTOR ENVIROSTOR	Hydrocarbons, PCB, Arsenic, Metals, and VOCs	Status: Open-Remediation of the site began in January, 1997 and it was unclear if remediation is complete. (T0603700511). LUST for solvents or non-petroleum hydrocarbons. Status: Undergoing closure (CAD000633305). Facility has a hazardous waste storage permit to store up to sixty 55-gallon drums of hazardous material on-site. Closure plan was implemented and investigation detected up to 2,900 ppb of PCBs and 1,740 ppb of arsenic in the concrete chip and core samples, 1,320 mg/kg of total extractable petroleum hydrocarbons (TEPHs), 114 ug/kg of PCE, 70.8 ug/kg of Dichloroethylene (DCE), and 20,000 ug/kg of PCB in the soil. Several metals exceeding clean up criteria were also detected. Small amounts of VOCs were also detected in soil gas samples. Based on the soil sample results, it is likely the hazardous waste storage unit cannot meet the clean closure criteria (Appendix J-17).	Crossgradient The site is located adjacent to Segment 5	Photo 4	REC/High Risk Open case	Yes
18.				SEMS-ARCHIVE, ENVIROSTORCA UST	Groundwater Contamination of Diesel Fuel and Metals	Same listing as Western Brassworks, 1400 N. Spring Street (EDR Map Code 13).	Crossgradient The site is located 1,900 feet north Segment 5	No	HREC /Low Risk Due to distance	No
19.		U		CA HIST CORTESE, CA LUST(2)	TPHs	Status: Case closed as of September, 1996 (T0603700504). LUST discovered May, 1986 (Appendix D).	Upgradient The site is located 1,900 feet northwest of the Segment 5	No	HREC/Low Risk Due to distance	No
20.	17	•	2020 Main Street	SEMS	Undetermined	Status: No additional data was available on GeoTracker or EnviroStor (Appendix D).	Crossgradient The site is located east of LA River		None/Low Risk Due to LA River barrier	No
21.				CA HIST UST, ENVIROSTOR	Acid and petroleum	Status: Certified cleanup status as of May, 1985 (19130103). A total of 500 drums of hazardous waste were abandoned, causing spillage of acid and waste oil onto the asphalt (Appendix J-21).	Crossgradient The site is located east of LA River	No	HREC/Low Risk Due to LA River barrier	No





HDR Map Number ¹	EDR Map Code ²	Site Name	Address	Regulatory Listings³	Contaminants of Concern	EnviroStor or GeoTracker Agency Information	Upgradient/ Downgradient and Location	Associated Photo (Appendix K)	Determination/ Risk Ranking	Phase II Recommendation
22.	20	Witco/Allied Kelite	1250 Main Street	ENVIROSTOR	SVOCs, PAHs, PCBs, and Metals in the groundwater	From 1978 through 1994 the cite was utilized for the blending and	The site is located north and adjacent to Segment 5		HREC/High Risk Historical industrial land use and groundwater contamination	Yes
23.		Empire Chemical Company	715 Lamar Street	CA HIST CORTESE, CA LUST (2), ENVIROSTOR	Undetermined	Sentember 1993 (Appendix D)	Crossgradient The site is located east of LA River		HREC/Low Risk Due to LA River barrier	No
24.	21	Rail Services, Inc.	730 Lamar Street	CA FID UST, CA HIST UST, SWEEPS UST		Tune 1988 No additional data was available on CeoTracker or EnviroStor	East of the LA River The site is located east of LA River		HREC/Low Risk Due to LA River barrier	No
25.	22	Blossom Plaza	900 Broadway	ENVIROSTOR		was contaminated with VOCs, lead, and TPHs in soil gas, the vadose zone, and groundwater. Three gasoline and one waste oil LIST from a former gas	The site is located 1,600 feet northeast of Segment 5		REC/Moderate Risk Active cleanup site	Yes





Table A1	. Poten	tial Sites of Concern	to the Proje	ect Area						
HDR Map Number ¹	EDR Map Code ²	Site Name	Address	Regulatory Listings ³	Contaminants of Concern	EnviroStor or GeoTracker Agency Information	Upgradient/ Downgradient and Location	Associated Photo (Appendix K)	Determination/ Risk Ranking	Phase II Recommendation
						VOCs detected in soil vapor do not pose an acceptable risk to future occupants. The HHRE, determined that off-site and hydraulically upgradient petroleum releases were impacting the site (Appendix J-25).				
						The site is underlain with Quaternary age alluvium. Fill materials were noted at depths ranging from four to 19 feet bgs, consisting of silty sand, silty clay, and sandy silt. The alluvium varies from 20 to a maximum of 65 feet.				
						Groundwater was encountered in 2004 from 33 to 51 feet bgs with groundwater flow direction to the southeast, toward the LA River.				
26.	22	Jimmie Joe's Texaco	900 Hill Street	CA HIST CORTESE CA LUST	TPHs	Status: Open - remediation, preliminary site assessment underway (T0603700530). LUST was reported in July, 1994 (Appendix J-26).	Upgradient The site is located 1,500 feet northwest of Segment 5	No	REC/Low Risk Due to distance	No
27.	23	Builders Hardware	1846 Sichel Street	SEMS-ARCHIVE, LIENS 2, CONSENT, PRP	Undetermined	Status: No additional data was available on GeoTracker or ENVIROSTOR.	East of the LA River The site is located east of LA River	No	Undetermined/Low Risk Due to LA River barrier	No
28.	24	Fueling Station (former)	1135 Alameda Street	CA LUST	TPHs	Status: Cased closed as of February, 2016 (T10000006317). LUST case was discovered in April 1988. Two USTs were abandoned in place in 1963. An additional four USTs were removed in April 1988. Site and groundwater were sampled for TPH and benzene, toluene, ethylbenzene, and xylenes (BTEX) in June 2015. Results indicated that concentrations of contaminants in the subsurface were not above applicable cleanup goals and the case was closed (Appendix J-28). Fine grained silts and clays were encountered at a depth of 15 to 20 feet bgs. Depth to groundwater is 25 to 40 feet bgs, with a groundwater flow	Upgradient The site is located 1,200 feet west of the Segment 5	No	HREC/Low Risk Due to distance	No
20	24	District Description	024 Caria	CA CLIC	Hadatamata da assessa d	direction to the southeast.	Union d'amb	NI -	Hadahamata di	NI -
29.		Blue Line Parcel PA-018	924 Spring Street	CA SLIC	to be Diesel	Status: No additional data was available on GeoTracker or ENVIROSTOR.	Upgradient The site is located 1,200 feet	No	Undetermined/ Low Risk	No
							from Segment 5		Due to distance	





HDR Map Number ¹	EDR Map Code ²	Site Name	Address	Regulatory Listings³	Contaminants of Concern	EnviroStor or GeoTracker Agency Information	Upgradient/ Downgradient and Location	Associated Photo (Appendix K)	Determination/ Risk Ranking	Phase II Recommendation
30.			Street	CA HIST CORTESE, CA LUST ENVIROSTOR	Metals	Status: Preliminary site assessment underway (T06037400537). Status: Active Cleanup Program Site as of July 2010 (SL2047T1683). LUST was reported in January 1965. Excavation of contaminated soil occurred in December 1999. Soil and groundwater were contaminated with Site groundwater is currently being monitored. RWQCB requested additional sampling in June 2013 (Appendix J-30). No documentation was available indicating that the additional sampling had occurred or if the tanks were removed. Depth to groundwater ranged from 27.2 feet to 61.2 feet bgs. Groundwater flow direction was toward the south/southeast.		No	REC/Low Risk Due to distance	No
31.	25		Cardinal	CA HIST UST, CA Cortese, ENVIROSTOR	PAHs, PCBs, Metals in groundwater	The site is the former location of an oil refinery and tank farm from 1900s	Upgradient The site is located adjacent to Segment 5	Photo 6	REC/High Risk Historical industrial use of the property; Potential for residual soil and groundwater contamination, and land use restrictions.	Yes
32.	27	•	800 Main Street	CA LUST		Or Environtor	Crossgradient The site is located 475 feet west of Segment 5	No	HREC/ Moderate Risk Due to distance and groundwater flow direction	





Table A1	. Poten	tial Sites of Concern	to the Proje	ect Area						
HDR Map Number ¹	EDR Map Code ²	Site Name	Address	Regulatory Listings³	Contaminants of Concern	EnviroStor or GeoTracker Agency Information	Upgradient/ Downgradient and Location	Associated Photo (Appendix K)	Determination/	Phase II Recommendation
33.	27	Magnus Co. Inc.	860 Main Street	SEMS-ARCHIVE, ENVIROSTOR	None	Status: NFA was granted in January, 1984(19370356). No additional data was available on GeoTracker or EnviroStor.	Crossgradient The site is located 575 feet northwest of Segment 5	No	HREC/Low Risk Due to distance and groundwater flow direction	No
34.	27	International Bank Property	943 Main Street	CA SLIC	TPHs, PCE, and TCE	Status: Case closed as of September 1997. NFA letter concluded that low levels of TCE, PCE, ethylbenzene, and xylenes were detected in shallow soil samples below applicable cleanup criteria and no further action was required (Appendix J-34)		No	HREC/Moderate Risk Due to distance and groundwater flow direction	No
35.	27	Los Angeles Recycling	1000 Main Street	CA SWRCY	None	Permitted recycling center	Upgradient The site is located adjacent to Segment 5	No	None/Low Risk	No
36.	27	The California Endowment	1000 Alameda Street	CA LUST	Petroleum, hydrocarbons, VOCs, and chlorinated solvents in the groundwater	Status: Case closed as of September2008 (T0603790166). LUST was reported in December 2004. A 280-gallon UST was removed in December 2004. PCEs were detected in soil gas samples however no source was identified. VOCs were in groundwater, soil and soil gas. PHCs identified in groundwater (Appendix J-36).	Crossgradient The site is located 500 west of the Segment 1	No	HREC/Moderate Risk	Yes
37.	27	LA Company Parking Garage	1035 Alameda Street and 1055 N. Alameda Street	CA HIST CORTESE, CA LUST, CA UST	Undetermined	Status: Case closed as of January 1998. (T0603700513). LUST was reported in March 1995 (Appendix D). No additional data was available on GeoTracker or ENVIROSTOR.	Crossgradient The site is located 965 feet west of Segment 1	No	HREC/Low Risk Due to distance and groundwater flow direction	No
38.	27	Fansteel CA Drop Forge	1033 Alhambra Avenue			Status: Case closed (T0603700507). No additional data was available on GeoTracker or ENVIROSTOR.	Upgradient The site is located adjacent to Segment 5	Photo 7	HREC/Moderate Risk	Yes
39.	28	Elias Y Zawaheri (Shell)	766 Hill Street	CA HIST CORTESE, CA LUST, CA FID LUST	TPHs	Status: Case closed as of December 1991 (T060370050). LUST was reported in January 1989. Site is currently a parking lot. No additional data was available on GeoTracker or ENVIROSTOR.	Upgradient The site is located 2,200 feet west of Segment 5	No	HREC/Low Risk Due to distance	No





Table A1.	Poten	tial Sites of Concern	to the Proje	ct Area						
HDR Map Number ¹	EDR Map Code ²	Site Name	Address	Regulatory Listings³	Contaminants of Concern	EnviroStor or GeoTracker Agency Information	Upgradient/ Downgradient and Location	Associated Photo (Appendix K)	Determination/ Risk Ranking	Phase II Recommendation
40.		BNSF Mission Tower Site	1430 Bolero Lane	SLIC, ENF	SVOCs, PAHs, PCBs, and metals in groundwater	the Cleanup Program due to heavy hydrogarbons contamination in soil		Photo 8	HREC/High Risk Historical industrial land use. Potential for residual soil and groundwater contamination	Yes
41.	30		1000 Temple Street	ENVIROSTOR		May 1994. Excavation of contaminated soils was completed in September	The site is located 2,000 feet west of Segment 2	No	HREC/Low Risk Due to distance and groundwater flow direction	No
42.	31		774 Broadway	CA LUST	petroleum contamination	D). No cleanup status was noted on GeoTracker or ENVIROSTOR. The site is currently a parking lot	Upgradient The site is located 920 feet west of Segment 5	No	HREC/Low Risk	No
43.		Jail/Sherriff's	429 and 441 Bauchet Street	CA HIST CORTESE, LUST (2), CA UST	TDU d contamination in	April 1996. The site also has a permitted UST. No additional data was	Upgradient/Downgradient The site is located between Segment 1 and the main tracks and Segment 6	Photo 9	HREC/Moderate Risk	Yes
44.		Twin Towers Correction	450	CA UST	TPHs and Diesel		Upgradient The site is located 500 feet east of Segment 6	No	None/Low Risk No documented release	No





Table A1.	Poten	tial Sites of Concern	to the Proje	ct Area						
HDR Map Number ¹	EDR Map Code ²	Site Name	Address	Regulatory Listings³	Contaminants of Concerr	EnviroStor or GeoTracker Agency Information	Upgradient/ Downgradient and Location	Associated Photo (Appendix K)	Determination/	Phase II Recommendation
45.	33	Van Der Horst Corporation	496 Bauchet Street	SEMS, LIENS 2	Residual TPH-d contamination in groundwater	October 1996 associated with the former Aliso Street MGP. The site has deed restrictions. Sector E occupies approximately 9 acres in downtown	Upgradient The site is located 500 feet south of Segment 5 and adjacent to Segment 6	No	REC/High Risk	Yes
46.	33	Bauchet Partners / So. CA Gas Company		SEMS-ARCHIVE, PRP, ENVIROSTOR	PCE, TCE and dicyclo-pentadiene in groundwater	October 1996 for the Former Aliso Street MGP. Soil at the site is contaminated with PCE, TCE and dicyclo-pentadiene. A Removal Action Completion Report was completed and approved in 2007. The Certification	Upgradient The site is located 500 feet south of Segment 5 and adjacent to Segment 6	No	REC/Moderate Risk	Yes
47.	34	LATC Intermodal Facility	750 Lamar Street	ENVIROSTOR, VCP	Lead, TPHs and VOC,	lead, TPH-Gx, and VOCs completed in 2014. Cleanup include the removal	The site is located east of LA River	Yes	REC/Low Risk Due to LA River barrier	No
48.	35	U.S. Postal Service Terminal Annex	900 Alameda Street	CA LUST	Potential residual petroleum hydrocarbons, VOCs, and chlorinated solvents in groundwater	Status: Case closed as of November 1999 (T0603700527). LUST (diesel) was reported in January 1994. No additional data was available on GeoTracker or ENVIROSTOR.	Upgradient The site is located adjacent to Segment 1	No	HREC/High Risk	Yes
49.	35	Chevron Station	901 Alameda Street	CA LUST, CA UST	Potential groundwater contamination	removed in 1983, and piping was replaced in 1994. Sampling of soil and	Upgradient The site is located 700 feet northeast of the Segment 1	No	HREC/Moderate Risk Residual petroleum hydrocarbons, groundwater contamination	Yes
50.	35	First Central Bank	686 Spring Street	CA UST	TPHs		Upgradient The site is located 900 feet west of Segment 5	No	None/Low Risk No documented release and distance	No





Table A1.	Poten	tial Sites of Concern	to the Proje	ct Area						
HDR Map Number ¹	EDR Map Code ²	Site Name	Address	Regulatory Listings³	Contaminants of Concern	EnviroStor or GeoTracker Agency Information	Upgradient/ Downgradient and Location	Associated Photo (Appendix K)	Determination/ Risk Ranking	Phase II Recommendation
51.	36	Mogul Corp. Western	_		VOCs, PCBs, Pesticides,	Status: No further action as of September 1995. Subsurface investigation	Downgradient	No	HREC/Low Risk	No
				HIST CORTESE, ENVIROSTOR	and Metals	was completed because of previous chemical manufacturing at the site. Shallow soil borings were installed to 15 feet and sampled at five feet intervals. Detected VOCs, PCBs, pesticides, and heavy metals were below regulatory detection limits (Appendix D). Silty sand (0-20') and Silty clay (20'-35', and the groundwater flow direction was unknown.	The site is located adjacent to the Segment 1 and the main tracks		Due to shallow contamination, no impact to groundwater and downgradient	
52.	36	,	414 Bauchet Street	EDR HIST CLEANER	VOCs	Status: No additional data was available on GeoTracker or ENVIROSTOR.	Downgradient	No	,	No
			Street	CLLAINLE			The site is located downgradient from Segment 1 and the main tracks		Site is located downgradient	
53.	37	Veterans Affairs	351 Temple	CA HIST CORTESE ,	None	Status: Case closed as of July, 1997 (T0603700522). LUST reported	Downgradient	No	HREC/Low Risk	No
			Street	CA LUST		discovered in June 1984. No additional data was available on GeoTracker or ENVIROSTOR.	The site is located south of Segments 2 and 3		Site is located downgradient	
54.				CA FID UST	None	Status: No additional data was available on GeoTracker or ENVIROSTOR.	Project Area	No	None/Low Risk	No
		•	Commercial Street				The site is located south of the Segments 1 and 2			
55.				CA HIST CORTESE	TPHs, VOCs, SVOCs,	Status: Open – inactive case as of January 2016 (SLT43720718). Cleanup	Project Area	Photo 11	REC/High Risk	Yes
			Commercial Street		PAHs, PCBs, and Metals	Program Site, in which seven USTs (waste oil, fuel oil, and barley) were removed in 1988 with no regulatory oversight. Previous location of the Maier Brewing Company (Appendix D). A portion of 501 and 531 E. Commercial Street are used by US-101 ramp. The remainder of the site is vacant. Groundwater depth ranges from 32 feet to 40 feet bgs, with a groundwater flow direction to the south/southeast.	The site is located south of the Segment 2 and adjacent to Segment 3		Historical industrial land uses, Open Cleanup Program Site	
56.	37			None Listed	•	Status: No additional data was available on GeoTracker or ENVIROSTOR	Project Area	Photo 12	HREC/High Risk	Yes
			Commercial Street		the Kleinfelder ISA as located within the Aliso MGP area.	for the current lot.	The site is located adjacent to Segment 2 and Segment 3		Historical land uses	
57.		• •		CA LUST, CA SLIC	Potential TPH, VOCs,	Status: Open – inactive as of February 2015 (T0603700523). LUST reported	Project Area	Photo 13	REC/High Risk	Yes
		LLC/Caltrans District 7)	Commercial Street		SVOCs, PAHs, PCBs, metals in soil and groundwater	in April 1993. Cleanup Program Site for "other solvents or non-petroleum hydrocarbons". Portions of the site are part of the US-101 ramp realignment (Appendix D). The site is currently being used for Metro construction storage. No additional data was available on GeoTracker or ENVIROSTOR.	The site is located adjacent to Segment 2 and Segment 3		Due to historical land uses and open-inactive LUST case	





Table A1	. Poten	tial Sites of Concern	to the Proje	ct Area						
HDR Map Number ¹	EDR Map Code ²	Site Name	Address	Regulatory Listings³	Contaminants of Concern	EnviroStor or GeoTracker Agency Information	Upgradient/ Downgradient and Location	Associated Photo (Appendix K)	Determination/	Phase II Recommendation
58.	37	Friedman Bag Company, Inc.	801 Commercial Street & 706 Ducommom Street	· ·	Previously identified in the Kleinfelder ISA as located within the Aliso MGP area.	Status: Case closed as of August 2002 (T0603700535). LUST reported in May 1987 and the site was granted NFA in August 2002 (Appendix J-58).	801 E. Commercial Street is within the Project Area The site is located east of Segment 2	No	HREC/Moderate Risk Based on historical land use and potential for residual soil and groundwater contamination.	Yes
59.		A&H Greenfield Sheet Metal / Viertel's Police Impound Garage	830 Commercial Street/540 Center Street	SEMS-ARCHIVE	Potential TPH, VOCs, SVOCs, PAHs, PCB, metals, and other MGP chemicals in the soil and groundwater associated with the former Aliso MGP	Status: No additional data was available on GeoTracker or ENVIROSTOR. Previously identified in the Kleinfelder ISA as located within the Aliso MGP area.	Project Area Land Use Restrictions	Photo 14	HREC/High Risk Based on residual metals in the soil and the former Aliso MGP	Yes
60.		LA County MTA c/o Environmental Services Department	840 Commercial Street	None Listed	Potential TPH, VOCs, SVOCs, PAHs, PCBs, metals in soil and groundwater	Status: No listings for the LA County MTA. Previous site of the former Aliso Street MGP. No additional data was available on GeoTracker or ENVIROSTOR.	Project Area	No	HREC/High Risk Based historical land use and potential for residual soil and groundwater contamination.	Yes
61.	37	Mobil #11 & #18		CA HIST CORTESE , CA LUST (2), CA UST	Active gas station potential for petroleum hydrocarbon releases	Status: Case closed as of July 1996 (T0603700519) and September 2005 (T0603700520). LUST was discovered in June 1999. Soil excavation occurred July 2003 and groundwater monitoring occurred between October 2004 and July 2005 (Appendix D). Site also has a currently permitted UST. Depth to groundwater was between 34 to 36 feet bgs.	The site is located adjacent	No	HREC/High Risk TPHs in soil and groundwater	Yes
62.	37	Metropolitan Detention Center	535 Alameda Street	CA UST	TPHs	Status: Permitted UST	Crossgradient The site is located west of Segment land 2	No	None/Low Risk No documented releases	No





Table A1.	Poten	itial Sites of Concern	to the Proje	ct Area						
HDR Map Number ¹	EDR Map Code ²	Site Name	Address	Regulatory Listings³	Contaminants of Concerr	EnviroStor or GeoTracker Agency Information	Upgradient/ Downgradient and Location	Associated Photo (Appendix K)	Determination/ Risk Ranking	Phase II Recommendation
63.	37	Los Angeles County Metro Transportation Authority Manley Oil	Street	CA DEED, ENVIROSTORCA VCP(2) ENVIROSTOR	PCE soil vapor from the former Aliso MGP site	Status: Voluntary Cleanup – Land Use Restrictions as of December 2007 for former Aliso Street MGP, Sector C, Block N. Status: Certified O&M-Land Use Restrictions as of December 2007 (60000170). Part of the Former Aliso Street MGP site used for crude oil collection and storage. In 2006, Southern California Gas Company (Sempra Energy) completed removal action activities specified in the Removal Action Workplan (October 2006). As of spring 2007, the site remains impacted by PCE in soil vapor (Appendix J-63)	The site is located adjacent to Segment 3	Photo 15	CREC/High Risk Land use restrictions	Yes
64.	37	National Cold Storage Company		CA VCP, ENVIROSTOR	PCE soil vapor from the former Aliso MGP site	Status: No listings for the National Cold Storage Company. However, the site is listed as a on the Voluntary Cleanup site with Land Use Restrictions associated with the former Aliso Street MGP. A gas vent is located on-site.	Upgradient The site is located adjacent to Segment 3	Photo 16	CREC/High Risk Land use restrictions	Yes
65.	37	Brutoco Engineering & Construction	500 Ramirez Street	WDS	Undetermined	Status: Construction staging area. No additional data was available on GeoTracker or ENVIROSTOR.	Upgradient The site is located north of Segment 3	Photo 17	None/Low Risk Limited potential for petroleum releases	No
66.	37	Former Aliso Sector - Denny Site	530 Ramirez Street	ENVIROSTOR	Land use restrictions association with the former Aliso MGP site.	Status: Certified/Operation & Maintenance as of February 2000 (60001379). The site is part of the former Aliso Street MGP. Contaminated soil has been documented at a depth of 26 feet bgs. COCs remaining on-site include carcinogenic PAHs (cPAHs) with a benzo(a)pyrene equivalent, concentration ranging from non-detect to of 255.68 mg/kg, at 22 feet bgs. Naphthalene concentrations in soils range from non-detect to 11,600 mg/kg also at 22 feet bgs.	Upgradient The site is located north and adjacent to Segment 2 and 3, and west of Segment 6	Photo 18	CREC/High Risk Land use restrictions and groundwater contamination	Yes
						SoCal Gas is continuing to monitor the groundwater at the Property as part of the entire former Aliso Street MGP Site Groundwater Operable Unit. As of May 2015, one monitoring well was located on the Property. DTSC has prepared a Land Use Covenant which is currently under legal review (Appendix J-66).				
67.	37	So. CAL Gas/Former Aliso / LA PD Central Garage	Street	CA HIST CORTESE CA LUST, CA UST, ENVIROSTOR		removed in October 2000. Since October 2009, Groundwater monitoring has occurred. The City of Los Angeles Engineering Group referred site matters to the SRWQCB for further action in August 2011. PCE and TCE was detected in groundwater above applicable cleanup criteria (Appendix J-67).	Upgradient The site is located north of Segment 2 and 3, and adjacent to Segment 6	Photo 19	REC/High Risk Open Case	Yes
						Site is underlain with 100 feet of unconsolidated alluvial gravels, sands, and cobbles. Groundwater occurs at a depth of between 25 to 35 feet bgs with a groundwater flow direction toward the LA River.				





Table A1	. Poten	itial Sites of Concern	to the Proje	ct Area						
HDR Map Number ¹	EDR Map Code ²	Site Name	Address	Regulatory Listings³	Contaminants of Concerr	EnviroStor or GeoTracker Agency Information	Upgradient/ Downgradient and Location	Associated Photo (Appendix K)	Determination/	Phase II Recommendation
68.	37, 60	Parker Center	151 Judge John Former Aliso Street		Undetermined	Status: Case closed as of January 2013 (T0603700531). LUST was reported in July 1990. Four USTs of unknown contents were removed in 1999, and groundwater monitoring occurred from 2000 to 2002. During construction of an underground parking structure a previously unknown UST was encountered in 2009l. The UST was removed in December 2009 and a total of 1,098 tons of contaminated soil were excavated in April 2010. Groundwater monitoring occurred from semi-annually from October 2010 to July 2012 (Appendix J-68). The site is underlain up to 40 feet of unconsolidated alluvial gravels, sands, and silts. Groundwater on-site averaged 27 feet bgs, with a groundwater flow direction to the northwest.	Downgradient The site is located 1,400 feet southwest of Segment 2	No	HREC/Low Risk Due to distance	No
69.	37	Central District HQ	410 Ducommun Street	CA UST	TPHs	Status: Permitted UST	Downgradient The site is located south Segment 2	No	None/Low Risk No documented releases	No
70.		Unocal, Conoco Phillips Center Street Terminal / S & P Company	501 Center Street / 706 Commercial Street	CA FID UST		Status: Open – inactive as of January 1997 (SL376402463). Cleanup Program Site with a petroleum leak reported in January 1965. No additional data was available on GeoTracker or ENVIROSTOR.	Project Area Located within Segment 3	No	REC/High Risk Open inactive case	Yes
71.		LA to Pasadena Metro Blue Line Construction Author (SL204EG2409)	None listed	CA SLIC	Diesel and petroleum, and potential soil vapor	Status: Case closed as of March 2012. Historically, the site was used as wood and coal yard, an oil warehouse, dwellings, and small businesses. Groundwater in the southwestern portion of the site has been impacted by diesel and petroleum hydrocarbons from off-site sources. In XXX, 238 tons of contaminated soil was excavated and disposed of off-site as hazardous waste (Appendix K-71).	Project Area	No	HREC/High Risk Accumulation of diesel and petroleum, and potential soil vapor	Yes
72.	40	LAC MTA, Division 10	742 Mission Road	CA LUST	None	Status: Case closed and pollution characterization (T0603700840).	Crossgradient The site is located east of LA River	No	HREC/Low Risk Due to LA River barrier	No
73.	41	So. CA Gas / Former Aliso MGP	600 Cesar Chavez Street	CA Cortese	TPH, VOCs, SVOCs, PAH, PCB, metals, and MGP chemical in soil and groundwater	Status: Open – inactive as of January 2015. (SLT4L9651903). The site is part of the former Aliso Street MGP site.	Downgradient The site is located east of Segment 1 and upgradient from Segment 6	No	REC/High Risk Open-inactive case status	Yes





Table A1	Poten	tial Sites of Concern	to the Proje	ct Area						
HDR Map Number ¹	EDR Map Code ²	Site Name	Address	Regulatory Listings³	Contaminants of Concern	EnviroStor or GeoTracker Agency Information	Upgradient/ Downgradient and Location	Associated Photo (Appendix K)	Determination/ Risk Ranking	Phase II Recommendation
74.	41	Mendoza Service, Inc.			TPHs in the soil and groundwater	Status: Closed case as of September 2000. LUST was reported in December 1996. The Los Angeles Fire Department was contacted to obtain agency documentation; however, no response was received at the time of this report.	Upgradient The site is located adjacent to Segment 6	No	HREC/Moderate Risk Due to timeframe of the reported leak and closure	Yes
75.		Metro Division 30/LACMTA	900 Lyon Street		Petroleum releases in the soil and groundwater	currently has a permitted UST. A LUST was reported in November 1998. The UST was removed in August 2007 and one 4 000 gallon waste oil UST.	Crossgradient The site is located adjacent to Segment 6	No	REC/High Risk Open Status	Yes
76.	43	Union Station	800 Alameda Street		Petroleum hydrocarbon-impacted soil was re-used on the property, and potential for soil vapor	to 4,000 mg/kg was reused on-site under a 1990 RWQCB approval letter. (Appendix J-76)	•	Photo 20 through 23	HREC/High Risk Soil vapor potential	Yes
77.	44	76 Products Station	200 Hill Street	CA HIST CORTESE	TPHs		Upgradient The site is located 2,500 feet west of Segment	No	Undetermined/ Low Risk Due to distance	No
78.	45	Construction Debris	539 Mission Road	None Listed	Undetermined		Crossgradient The site is located east of LA River	Photo 23	None/Low Risk Due to LA River barrier	No
79.	45	Texaco	568 Mission Road	HIST UST	TPHs	Status: No data was available on GeoTracker or ENVIROSTOR. Site was previously a gas service station. Seven USTs were located on-site; however, it is undetermined if the USTs are still present.	, and the second	Photo 24	HREC/Low Risk Due to LA River barrier	No
80.		EDDO Gasoline LTD (Mission Road River District) / Hank's Service Station		US BROWNFIELDS	TPHs	No additional data was available on GeoTracker or ENVIROSTOR.	_	No	REC/Low Risk Due to LA River barrier	No





Table A1	. Poten	ntial Sites of Concern	to the Proje	ct Area						
HDR Map Number ¹	EDR Map Code ²	Site Name	Address	Regulatory Listings³	Contaminants of Concern	EnviroStor or GeoTracker Agency Information	Upgradient/ Downgradient and Location	Associated Photo (Appendix K)	Determination/ Risk Ranking	Phase II Recommendation
81.	45	Union Pacific	611 Mission	CA LUST	Undetermined	Status: Case closed as of September 2004 (T0603792900). LUST was	Crossgradient	No	HREC/Low Risk	No
		Railroad	Road			discovered in January 1992, and reported in December 1999. Excavation of contaminated soil occurred in September 2001, and sampling was completed in September 2004. The site was granted NFA in September 2004. No data other was available on GeoTracker or ENVIROSTOR.	The site is located east of LA River		Due to LA River barrier	
82.	46	LA County Hall of	500 Temple	CA HIST CORTESE,	Undetermined	Status: Case closed as of September 1990 (T0603700533). LUST was	Crossgradient	No	HREC/Low Risk	No
		Administration	Street	CA LUST		reported in November 1987. No additional data was available on GeoTracker or ENVIROSTOR.	The site is located 3,000 feet west of Segment 1		Due to distance	
83.	46	76 Products Station #1099	200 Hill Street	CA HIST CORTESE	TPHs	Status: No additional data was available on GeoTracker or ENVIROSTOR.	Crossgradient The site is located 3,300 feet	No	Undetermined/Low Risk	No
							west of Segment 2		Due to distance	
84.		Southern CA Regional		ENVIROSTOR		Status: Voluntary Cleanup as of January 2013 (60001137). In XXX, 8,532	Project Area	Photo 25	CREC/High Risk	Yes
	32	Rail Authority Track Extension Santa Fe/Macy Street	Macy Street/	CA DEED, CA VCP, ENVIROSTOR	VOCS, SVOCs, PAHs, PCBs, and metals in groundwater	cubic yards of contaminated soil containing TPH and metals (chromium, lead, arsenic & mercury) were excavated and disposed of off-site. Contamination above target screening levels still remain in the soils, therefore a deed restriction was required by DTSC. Land Use restrictions were implemented in August 2009. Status: Certified Operations and Maintenance – Land Use Restrictions only as of August 2009. The Proponent owned the site from approximately 1897 to 1992. During that time, the Proponent leased portions of the site to a variety of commercial/industrial businesses. The southern portion of the site is currently used as a vehicle storage lot by the Los Angeles Police Department. The site is part of the former Aliso Street MGP. (Appendix J-84).			Land Use Restrictions	
85.	49	Solaglas	415 Mission Road	CA HIST CORTESE	Undetermined	Status: Closed case as of November 2008 (T0603700852). LUST was reported in August 1987 and it received closure in November 2008. No data was available on GeoTracker or ENVIROSTOR.	Crossgradient The site is located east of LA River	No	HREC/Low Risk Due to LA River barrier	No
86.	51	Adelante Eastside	100	US BROWNFIELDS	Undetermined	Status: No additional data was available on GeoTracker or ENVIROSTOR.	Crossgradient	No	REC/Low Risk	No
			Broadway				The site is located 2,600 feet west of Segment 2		Due to distance	
87.	51			CA HIST CORESE,	TPHs	Status: Case closed as of March 1989 (T0603700505). LUST was reported	Downgradient	No	HREC/Low Risk	No
		Corporation	Street	CA LUST		in April 1988. No data was available on GeoTracker or ENVIROSTOR.	The site is located 2,500 southeast of Segment 2		Due to distance	





Table A1	. Poten	tial Sites of Concern	to the Proje	ct Area						
HDR Map Number ¹	EDR Map Code ²	Site Name	Address	Regulatory Listings³	Contaminants of Concern	EnviroStor or GeoTracker Agency Information	Upgradient/ Downgradient and Location	Associated Photo (Appendix K)	Determination/	Phase II Recommendation
88.		· ·	433 Temple	CA UST	TPHs	Status: Permitted UST	Crossgradient	No	None/Low Risk	No
		Water and Power	Street				The site is located 1,900 feet west of Segment 4		Due to distance	
89.	59	Los Angeles Times		CA HIST CORTESE,	Undetermined	Status: Case closed as of July 1996 (T0603700521). LUST was reported in	Crossgradient	No	HREC/Low Risk	No
			Street	CA LUST		October 1992. The site has since been redeveloped. No data was available on GeoTracker or ENVIROSTOR.	The site is located 3,600 feet west of Segment 4		Due to distance	
90.	60	Union Bank of CA		CA LUST	TPHs	Status: Case closed as of December 2011 (T0603733281). LUST was	Crossgradient	No	HREC/Low Risk	No
			Pedro Street			reported in October 2005. The site received NFA in December 2011 (Appendix J-90).	The site is located 3,400 feet west of Segment 4		Due to distance	
91.	62	Mangrove Estate		CA HIST CORTESE,	Undetermined	Status: Case closed as of January 1997 (T0603700517). LUST (gasoline)	Crossgradient	No	HREC/Low Risk	В
			Street	CA LUST		was reported in September 1992. No additional data was available on GeoTracker.	The site is located 1,700 feet west of Segment 4		Due to distance	
92.	63	Chun's Exxon Service		CA HIST UST	TPHs	Status: No data was available on GeoTracker or ENVIROSTOR.	Crossgradient	No	Undetermined/ Low	No
		(former)	Ave.				The site is located 500 feet west of the Segment 4		Risk	
93.		· · · · · · · · · · · · · · · · · · ·	,	CA HIST CORTESE	TPHs and VOCs	Status: The site previously contained four USTs (petroleum and solvent).	Crossgradient	No	Undetermined/ Low	No
		CA Hotel	Street			No data was available on GeoTracker or ENVIROSTOR.	The site is located east of LA River		Risk Due to LA River barrier	
94.	66, 80	Related/LL Block 8 L	235 San	CA LUST(2)	PCE soil vapor from the	Status: Cases closed as of February 2008 (T0603771623). LUST was	Crossgradient	No	HREC/Low Risk	No
			Pedro Street		former Aliso MGP site	reported in April 2007. No data was available on GeoTracker or ENVIROSTOR.	The site is located 3,400 feet west of Segment 4		Due to distance	
95.	71	MTA Red Line	284 Santa Fe	CA UST	TPHs	Status: Permitted UST	Crossgradient	Photo 26	Undermined/ Low	No
		Maintenance	Avenue				The site is located adjacent		Risk	
							to Segment 4		No documented releases and limited ground disturbance	
96.	72	Enterprise Sales		SEMS, FTTS, HIST	TPHs	Status: Four UST documented on this site in June 1988. No data was	Crossgradient	No	Undetermined/Low	No
			Street	FTTS, PRP		available on GeoTracker or ENVIROSTOR.	The site is located 1,000 feet		Risk	
							west of Segment 4		Due to distance and groundwater flow direction	





Table A1.	Poten EDR	tial Sites of Concern	to the Proje	ect Area				Associated Photo	Determination/	
Map Number ¹	Map Code ²	Site Name	Address	Regulatory Listings³	Contaminants of Concern	EnviroStor or GeoTracker Agency Information	Upgradient/ Downgradient and Location	(Appendix		Phase II Recommendation
97.		Ametek Inc., LA Die Casting	340 Crocker Street	ENVIROSTOR	Undetermined	Status: No data was available on GeoTracker or ENVIROSTOR.	Crossgradient The site is located 3,100 feet west of Segment 4	No	Undetermined/ Low Risk Due to distance	No
98.		Gans Ink & Supply Co.	1441 Boyd Street	FTTS, HIST FTTS	Undetermined	Status: No data was available on GeoTracker or ENVIROSTOR.	Crossgradient The site is located east of LA River	No	Undetermined/ Low Risk Due to LA River barrier	No
99.		Arco Truck Stop Super Texaco	500 Alameda Street	CA HIST CORTESE, CA LUST CA LUST	TPHs	Status: Case closed as of October 1993 (T0603700539). LUST was reported in July 1985. Five USTs and piping were removed June 1989, and two new USTs and piping were installed. Gasoline contamination was detected in soil within a 30 foot radius of the former USTs at a depth of 85 feet bgs. Vapor extraction was conducted and the case was closed (Appendix J-99). Status: Open – Site Assessment as of February, 2016 (T10000008419). LUST was reported in December, 2015. Agency coordination is ongoing (Appendix J-99).	Crossgradient The site is located 2,400 feet west of Segment 4	No	REC/Low Risk Due to distance	No
100.		Downtown Metals & Recycling	526 Alameda Street	CA SWRCY	Solid Waste	Status: Permitted recycling facility	Crossgradient The site is located 2,500 feet west of Segment 4	No	Low Risk Due to distance and limited pathway due to gradient	
101.		St. Maintenance Service Yard	1451 Sixth Street	CA LUST	TPHs	Status: Case closed as of January 2001 (T0603793035). LUST was reported in October 1999. No data was available on GeoTracker or ENVIROSTOR.	Crossgradient The site is located 600 feet west of Segment 4a	No	HREC/Low Risk Due to limited ground disturbance	No





Table A1.	. Poten	itial Sites of Concerr	to the Proje	ct Area						
HDR Map Number ¹	EDR Map Code ²	Site Name	Address	Regulatory Listings³	Contaminants of Concerr	EnviroStor or GeoTracker Agency Information	Upgradient/ Downgradient and Location	Associated Photo (Appendix K)	Determination/ Risk Ranking	Phase II Recommendation
102.		Butterfield Sun Chemical Corp.	590 Santa Fe Avenue	CA HIST UST, CA HIST CORTESE, ENVIROSTOR CA LUST	Metals, PAHs, TPHs, VOCs	cleanup site of a former paint, lacquer, and printing manufacturing facility		No	REC/High Risk Active site and distance to the Project	Yes
103.	82	Max Fischer/Sons, Inc.	1327 Palmetto Street	CA UST	TPHs	Permitted UST	Crossgradient The site is located 700 west of Segment 4	No	None/Low Risk No documented releases	No
104.	82	Substation	600 Mesquit Street	None	Metals and PCB oil	No listings of substations fires in the EDR report.	Crossgradient The site is located 200 feet west of Segment 4	Photo 27	None/Low Risk No substation fire listings	No
105.	82	At Mateo	555 Mateo Street	ENVIROSTOR	Lead, Cadmium, and TPHs	Soils investigations undertaken at the property revealed that soil is		No	REC/Low Risk Due to distance	No





Table A1.	Potent	tial Sites of Concern	to the Proje	ct Area						
HDR Map Number ¹	EDR Map Code ²	Site Name	Address	Regulatory Listings³	Contaminants of Concern	EnviroStor or GeoTracker Agency Information	Upgradient/ Downgradient and Location	Associated Photo (Appendix K)	Determination/ Risk Ranking	Phase II Recommendation
						The site is mapped as containing Quaternary alluvium at the ground surface, and fill from two to five feet bgs. Groundwater levels in the general site are noted as deeper than 100 feet bgs.				
106.	83		501 and 539 Mission Road	CA UST (2)	TPHs	Permitted UST	Crossgradient The site is located east of LA River	No	None/Low Risk Due to LA River barrier	No
107.			573 Boyle Avenue	CA LUST (2)	TPHs	Status: Case close as of September 1996 (T06037000835). LUST was reported in December 1989. No data was available on GeoTracker or ENVIROSTOR.	Crossgradient The site is located east of LA River	No	HREC/Low Risk Due to LA River barrier	No
108.	85	, and the second	580 Alameda Street	US BROWNFIELDS	Undetermined	Status: No data was available on GeoTracker or ENVIROSTOR.	Upgradient The site is located 2,700 feet west of Segment 4	No	REC//Low Risk Due to distance	No
109.		Ace Plating Company, Inc.	719 Towne Avenue	ENVIROSTOR	VOC, Metals, PCE, and soil vapor	Status: Open – site assessment as of June 2013 (T10000004814). Plating operations started in the mid-1910s in the southwestern portion of the site until 2005. Ace Plating owned and conducted plating related operations on the 11 contiguous parcels, specifically electrochemical coating of metal parts. Numerous assessments conducted at the site indicate that the soil is contaminated with VOCs and metals. The soil vapor has been sampled throughout the site with detectable concentrations of PCE at 5 feet bgs The soil vapor data is limited at depths greater than 30 feet bgs. The maximum concentrations of chromium were both collected at one foot bgs located in the alley between the Crocker Street and Towne Avenue buildings and is adjacent to the location of the former chromium tanks. The contaminated soil at the former chromium tanks have not been delineated vertically or laterally to the southeast. PCE was only detected in five sampling locations at depths greater than five feet bgs (Appendix D). Depth of groundwater is documented at 128 feet bgs with a groundwater flow direction to the southwest.	Cross or Downgradient The site is located 5,000 feet west of Segment 4	No	REC/Low Risk Due to distance	No
110.	87		633 Mission Road	CA UST	Undetermined	Permitted UST	Crossgradient The site is located east of LA River	No	None/Low Risk Due to LA River barrier	No





Table A1.	Poten	tial Sites of Concern	to the Proje	ct Area						
HDR Map Number ¹	EDR Map Code ²	Site Name	Address	Regulatory Listings³	Contaminants of Concern	EnviroStor or GeoTracker Agency Information	Upgradient/ Downgradient and Location	Associated Photo (Appendix K)	Determination/ Risk Ranking	Phase II Recommendation
111.	88	Exley Express		SEMS-ARCHIVE,	Undetermined	Status: NFRAP site, site does not qualify for the NPL. A Preliminary	Crossgradient	No	Undetermined/	No
				HIST CORTESE, ENVIROSTOR		Assessment was completed in February 1986. No data was available on GeoTracker or ENVIROSTOR.	The site is located 900 feet west of Segment 4a		Low Risk Due to distance, groundwater flow direction, and limited ground disturbance	
112.	91	•		SEMS-ARCHIVE, CA	TPHs	Status: NFRAP site, does not qualify for the NPL. Site was vacant in	Crossgradient	No	HREC/Low Risk	No
				HIST CORTESE, ENVIROSTOR		December 1982 and oil drums and auto parts were still on-site at that time. A Preliminary Assessment Report was completed in January 1989, and a NFA under CERCLA was determined. No data was available on GeoTracker or ENVIROSTOR.	The site is located 700 feet west of Segment 4a		Due to distance, groundwater flow direction, and limited ground disturbance	
113.	91		2017 and 2045 Violet Street	CA UST	TPHs	Permitted UST	Crossgradient The site is located 1,000 feet west of Segment 4a	No	None/Low Risk	No
114.	91	Dean and Associates	Avenue	CA HIST UST, CA BOND EXP. PLAN, ENVIROSTOR	Metals and PCB oil	Status: Certified State Response or NPL as of June 1987. The site was the previous location of a scrap metal facility that accepted transformers containing PCB oil, which was stored in a UST on-site. Site remediation activities were completed and certified in August 1986 (Appendix J-114).	Crossgradient The site is located 475 feet west of Segment 4a	No	HREC/Low Risk Due to distance, groundwater flow direction, and limited ground disturbance	No
115.	91	7 Bay Truck Station	930 Santa Fe Avenue	CA UST	TPHs	Permitted UST Site is an older gas station with old gas pumps.	Crossgradient The site is located 650 feet west of Segment 4a	Photo 28	Undetermined/ Low Risk Based on distance and limited ground disturbance	No
116.	91	American Produce	826 Mateo	CA UST	TPHs	Permitted UST	Crossgradient	No	None/Low Risk	No
			Street				The site is located 1,200 feet west of Segment 4a		Due to distance, groundwater flow direction, and limited ground disturbance	





Table A1	. Poten	tial Sites of Concern	to the Proje	ct Area						
HDR Map Number ¹	EDR Map Code ²	Site Name	Address	Regulatory Listings³	Contaminants of Concern	EnviroStor or GeoTracker Agency Information	Upgradient/ Downgradient and Location	Associated Photo (Appendix K)	Determination/ Risk Ranking	Phase II Recommendation
117.	91	Golden Plating, Inc.	930 Mateo Street	ENVIROSTOR	Undetermined	Status: Tiered Permit. No data was available on GeoTracker or ENVIROSTOR.	Crossgradient The site is located 1,300 feet west Segment 4a	No	Undetermined/ Low Risk Due to distance, groundwater flow direction, and limited ground disturbance	/ No
118.	91	Exxon #7-8407 (former)	1935 Seventh Street	CA HIST CORTESE, CA LUST		Status: Case closed as of January 1997 (T0603700643). LUST was reported in August 1987. No data was available on GeoTracker or ENVIROSTOR.	Crossgradient The site is located 1,300 feet west of Segment 4a	No	HREC/Low Risk Due to distance, groundwater flow direction, and limited ground disturbance	No
119.	91	Friction Materials	2029 Seventh Street	CA UST	Undetermined	Permitted UST	Crossgradient The site is located 800 feet west of Segment 4a	No	None/Low Risk No documented releases, and limited ground disturbance	No
120.		Fred Kort Norm Solomon & Gary	2060 Seventh Street 2140 Seventh Street	CA UST (2) CA UST	Undetermined	Permitted UST Permitted UST	Crossgradient The site is located 850 feet west of Segment 4a	No	None/Low Risk No documented releases	No
121.		Western Electrochemical Company (WECCO)	2348 Eighth Street	ENVIROSTOR		Status: NFA as of November 2013 (60001827). From 1942 to 1948. perchlorate was produced. The site also occupied a metal enameling and chromodizing company (1953-1970). According to the Soil and Groundwater Site Investigation Report, perchlorate was detected from 31 micrograms per kilogram (ug/kg) at one foot bgs to 200 ug/kg at 80 feet bgs in the soil. The former AAD Distribution and Dry Cleaning Services, Inc. is a state orphan site located 1.5 miles downgradient from the WECCO site. The Phase I conducted for this site identified the WECCO site as the source of perchlorate in upgradient groundwater wells at concentrations up to 4,400 micrograms per liter (Appendix J-121). Soil lithology consisted of interbedded silt, sandy silt, clay, and silty sand, sands and gravels to a depth of 135 feet bgs. Groundwater was encountered at 128 feet bgs.		No	HREC/Low Risk Due to distance	No





Table A1.	Poten	tial Sites of Concern	to the Proje	ct Area						
HDR Map Number ¹	EDR Map Code ²	Site Name	Address	Regulatory Listings³	Contaminants of Concern	EnviroStor or GeoTracker Agency Information	Upgradient/ Downgradient and Location	Associated Photo (Appendix K)	Determination/	Phase II Recommendation
122.	92	Greyhound Lines, Inc.	1614	CA LUST	TPHs	Status: Open - eligible for closure as of May, 2016 (T0603770957). LUST	Crossgradient	No	REC/Low Risk	No
			Seventh Street			was reported in April 1990. Six USTs and associated piping were removed and three new tanks were installed in 1994. Excavation of contaminated soil was completed to a depth of 15 feet and 767 tons of soil was disposed of off-site (Appendix J-122). Depth to groundwater was noted as 95 feet bgs.	The site is located 2,400 feet west of Segment 4a		Due to distance	
123.	92	Farmers Produce/So	725	ENVIROSTOR	Lampblack, PAH, and	Status: DTSC approved CEQA documents in March 2003. Previously	Crossgradient	No	HREC/Low Risk	No
		CA Gas/LA-Alameda MGP	Channing Street		ВТЕХ	identified COC in soil include lampblack, PAH, and BTEX. The site is part of the former Aliso Street MGP site (Appendix J-123). The CEQA document proposed the removal of 615 cubic yards of contaminated soil.	The site is located 2,400 feet west Segment 4a		Due to distance	
124.	94	Santa Fe/W.A. Grant		ENVIROSTOR, CA	Lead		Crossgradient	No	Undetermined/Low	No
			Seventh Street	HIST UST		a 2,000 gasoline tank in June, 1988. No data was available on GeoTracker or ENVIROSTOR.	The site is located east of LA		Risk	
			Street			OF EINVIROSTOR.	River		Due to LA River barrier	
125.	95, 98	Consolidated Facility		CA LUST	TPHs and Kerosene	Status: Case closed as of January 2015 (T0603720097). Four USTs (three	U	No	HREC/Low Risk	No
			Seventh Street 786 Mission Road	CA UST		diesel and one kerosene) were removed in August 1993. A total of 141 tons of soil were excavated and disposed of off-site.	The site is located east of LA River		Due to LA River barrier	
126.			2300	CA LUST	PCE	· · · · · · · · · · · · · · · · · · ·	Crossgradient	No	HREC/Low Risk	No
		,	Seventh Street			March 2004. Soil sampling was conducted in September 2006, which confirmed the presence of PCE in soil. A soil vapor extraction (SVE) system was installed in XXX for site remediation and was operated until XXX. Subsequent soil samples indicated no detectable concentrations of PCE (Appendix J-126).	The site is located east of LA River		Due to LA River barrier	
127.		Ü		CA LUST	TPHs and PCE	Status: Open-site assessment as of July 2015 (T10000007089). Two oil	Crossgradient	No	REC/Low Risk	No
			Seventh Street			USTs, one used oil former transition sump, and associated piping were removed in April 2014. TPH and PCE were detected in soils. A Phase II ESA to delineate the extent of the release was recommended in 2014, which is still pending (Appendix J-127). Depth to groundwater is estimated to be 120 feet bgs in this general area.	The site is located east of LA River		Due to LA River barrier	
128.			840 Mission Road	CA SWF/LF (2)	Solid Waste	Recycling facility	Crossgradient	No	None/Low Risk	No
		Recycling	NOdu				The site is located east of LA River		Due to LA River barrier	





Table A1.	Poten	tial Sites of Concern	to the Proje	ct Area						
HDR Map Number ¹	EDR Map Code ²	Site Name	Address	Regulatory Listings³	Contaminants of Concern	EnviroStor or GeoTracker Agency Information	Upgradient/ Downgradient and Location	Associated Photo (Appendix K)	Determination/	Phase II Recommendation
129.		Angelica Textile Service	1225 Rio Vista Avenue	CA LUST	Undetermined	Status: Case closed as of April 2007 (T0603718930). LUST was reported July in 2006. No additional data was available on GeoTracker or ENVIROSTOR.	Crossgradient The site is located east of LA River	No	HREC/Low Risk Due to LA River barrier	No
130.	104	Mobil #11-LID	1166 Soto Street	CA HIST CORTESE, CA LUST	TPHs	Status: Case closed as of March 1995 (T0603700663). LUST was reported in May 1986. No additional data was available on GeoTracker or ENVIROSTOR.	Crossgradient The site is located east of LA River	No	HREC/Low Risk Due to LA River barrier	No
131.		· ·	Street	CA SWF/LF (2), CA HIST CORTESE, CA LUST CA LUST	Undetermined	Status: Case closed as of February 1995 (T0603700648). LUST was reported in December 1990. The site is currently a recycling facility. No additional data was available on GeoTracker or ENVIROSTOR.	Crossgradient The site is located 250 feet west of Segment 4a	Photo 29	HREC/Low Risk Due to distance, groundwater flow direction, and limited ground disturbance	No
132.	108	Water Chemists, Inc.	1275 Boyle Avenue	CA HIST CORTESE, CA LUST	Undetermined	Status: Case closed as of March 2008 (T0603700670). LUST was reported in April 1986. No additional data was available on GeoTracker or ENVIROSTOR.	Crossgradient The site is located east of LA River	No	HREC/Low Risk Due to LA River barrier	No
133.		Shell Service Boutros Shell		CA HIST CORTESE, CA LUST CA UST	TPHs	Status: Case closed as of September 2015 (T100000005293). The piping and dispensers were upgraded in June 1998. A site assessment was completed January 2013. Groundwater monitoring occurred between April 201 and July 2015. The SWRQB recommended the site for closure in March, 2015 (Appendix J-133). Fine to coarse-grained sad with varying amounts fine and coarse gravel and occasional thin layers of sandy silt or silt. Groundwater was encountered at 120 feet bgs.	Crossgradient The site is located 1,000 feet west of Segment 4a	Photo 30	HREC/Low Risk Due to distance	No
134.		Los Angeles Fire Station	1601 Santa Fe Avenue	CA UST	TPHs	Status: Permitted UST	Crossgradient The site is located 1,300 fee west of Segment 4a	No	None/Low Risk No documented releases and distance	No





Table A1.	. Poten	tial Sites of Concern	to the Proje	ct Area						
HDR Map Number ¹	EDR Map Code ²	Site Name	Address	Regulatory Listings³	Contaminants of Concerr	EnviroStor or GeoTracker Agency Information	Upgradient/ Downgradient and Location	Associated Photo (Appendix K)	Determination/ Risk Ranking	Phase II Recommendation
135.	114	Southern California	2424 Olympic			Status: Active as of October 2013 (19490179). Land use restrictions.	Crossgradient	No	REC/Low Risk	No
	So Bas Loc	So Cal Gas/Olympic	Blvd.		Metals	The Southern California Gas (SCG), Olympic Base Site was once a gas manufacturing plant where oil was converted into gas for lighting, heating, and cooking. Residues from the gasification process, mainly consisting of "lamp black," were discovered at the site. A Consent Order was signed in December 1986, which addressed the work needed to complete the Remedial Investigation/Feasibility Study (RI/FS) process. The RI/FS was approved by the DTSC on September 17, 1987. The RI/FS found that soil from about 2 to 12 feet bgs was contaminated. The contaminants were not readily vaporized, nor do they enter aqueous phase solution. Groundwater aquifers beneath the site are unsaturated to a depth of 90 feet. Air monitoring at the site did not indicate that the contaminants are emitting vapors to the air. SCG then submitted a Feasibility Study (FS) report in May 1988. DHS reviewed the FS report and requested a full Health Risk Assessment (HRA) based on appropriate biological receptors and exposure pathways on October 20, 1988. The HRA was approved by the Department on June 4, 1990. An asphalt cap on the site, groundwater monitoring, and a deed restriction were proposed. The deed restriction, protected the integrity of the cap by limiting land use and excavation of the waste. The Department directed the responsible party to prepare a Remedial Design and Implementation plan. The plan included engineering specifications for the asphalt cap, permits, and a schedule for completion of the cap. The cap will be repaired as necessary; necessary; it is expected to require replacement every ten years. This operation and maintenance program will last for 20 years (Appendix J-135).			Due to LA river barrier	
136.	114, 116	Asphalt Plant # 1	2484 Olympic Blvd.	CA HIST CORTESE, CA LUST, CA UST	TPHs	Status: Case closed as of February 2010 (T0603700854). LUST was reported in September 1989. One gasoline and two diesel USTs were removed in 2000, and 21.59 tons of contaminated soil were excavated. Groundwater monitoring occurred from December 2000 to March 2007. The site has been remediated, and residual contamination levels are within the appropriate risk levels. Vapor intrusion benzene concentration levels are below the interim vapor intrusion guidance (0.18 mg/kg benzene at five feet bgs) (Appendix J-136). Silty sand and sand to a maximum depth of 160 feet bgs. No groundwater was encountered.	Crossgradient The site is located adjacent to Segment 4a	Photo 31	HREC/Moderate Risk	No
137.	115, 105	LA Waste Recycling	2181 E. 10 th Street	CA SWRCY	Solid Waste	Permitted recycling facility	Crossgradient	No	None/Low Risk	No
							The site is located 2,300 feet west of Segment 4a		Due to distance	





Table A1.	able A1. Potential Sites of Concern to the Project Area									
HDR Map Number ¹	EDR Map Code ²	Site Name	Address	Regulatory Listings³	Contaminants of Concern	EnviroStor or GeoTracker Agency Information	Upgradient/ Downgradient and Location	Associated Photo (Appendix K)	Determination/ Risk Ranking	Phase II Recommendation
138.	N/A	Auto Dismantling	2425 Enterprise Street	None listed		Status: An auto dismantling business beneath the I-10 freeway was noted the during the site reconnaissance. No information was available on GeoTracker or ENVIROSTOR.	Crossgradient The site is located adjacent Segment 4a that has potential for metals	No	REC/Moderate Risk	Yes
139.		Western Lead and Metal	2182 11th Street	SEMS, CA Cortese		Status: Certified/Operation & Maintenance – Land Use Restrictions as of December 2007 (19390044). The site was occupied by several different companies which operated a lead smelter from 1946 to 1965. After 1965, the site was used for die-cast manufacturing operations. Since 1991, several site assessments have been conducted. These assessments involved soil sampling and analyses for metals including lead, antimony, and arsenic. In 1996, the property was paved with three inches of asphalt. In addition, DTSC collected several surface soil samples in the areas surrounding the Property. Extremely high levels of lead (up to 574,000 ppm), antimony (up to 14,000 ppm), and arsenic (up to 920 ppm) were detected in the narrow strip along the southern and western boundaries. High concentrations of lead, copper, and zinc were detected along the railroad ROW; and elevated levels of lead (up to 1,450 ppm) were detected on a residential property. A Consent Order (Imminent and Substantial Endangerment) was entered into with Quemetco Inc., and Union Pacific Railroad Company. As required by the Order, Quemetco completed an Emergency Removal Action in 1977 at Areas 3 and 4 which are located at the perimeter of the property and the residential property. Union Pacific also conducted an Emergency Removal Action at Areas 1 and 2 (railroad ROW). The Remedial Investigation determined the extent of metal contamination. Excavation of contaminated soil and construction of a 4-inch asphalt cap c was proposed. The Responsible Parties (RPs) prepared the Remedial Action Completion Report, which summarized the removal activities. Currently, as part of the Operation and Maintenance, the RPs evaluate the asphalt cap annually (Appendix J-139).	The site is located 2,800 feet west of Segment 4a	No	CREC/Low Risk	No
140.	118	Sears	2650 Olympic Blvd.	CA LUST	TPHs	Status: Case closed as of April 1991 (T0603739167). LUST was reported in November 1990. No additional information was available on GeoTracker or ENVIROSTOR.	Crossgradient Located east of LA river	No	HREC/Low Risk Due to LA River barrier	No
141.		National Aerosol Products	2193 14 th Street	SEMS	Toluene, and Naptha	Status: Inactive case which online sources indicates the need for evaluation as of January 2006 (19220018). The facility was built in 1947. Three USTs (one methylene chloride, one toluene, and one naptha) were removed (no date given) (Appendix D). A preliminary Endangerment Assessment Report as completed March 2001; however, it was not available on ENVIROSTOR.	The site is located 2,400 feet southwest of Segment 4a	No	REC/ Low Risk Due to distance	No





Table A1.	ble A1. Potential Sites of Concern to the Project Area									
HDR Map Number ¹	EDR Map Code ²	Site Name	Address	Regulatory Listings³	Contaminants of Concern	EnviroStor or GeoTracker Agency Information	Upgradient/ Downgradient and Location	Associated Photo (Appendix K)	Determination/ Risk Ranking	Phase II Recommendation
142.				SEMS	Metals	Status: Inactive Case – action required as of March 2010 (19330382). The	Crossgradient	No	REC/ Low Risk	No
		Smelting and Refining Site	11 th Street			site is no longer operational. A Preliminary Assessment Investigation was completed in 2001, which indicated elevated levels of lead (Appendix J-142). Soil consists of fine to medium-grained sand with occasional silt layers to depths of five to 10 feet bgs. Groundwater flow direction is reported to be to the southwest.	The site is located 2,300 feet southwest of Segment 4a		Due to distance	
143.	120	X-Treme Recycling #4		CA SWRCY	Solid Waste	Permitted recycling center.	Crossgradient	No	None/Low Risk	No
			Olympic Blvd.						Due to LA River barrier	
144.	121			CA LUST	TPHs	Status: Case closed as of November 2014 (T0603753581). LUST was	Crossgradient	No	HREC/Low Risk	No
			Street			reported in October 2002. Five USTs and associated piping was removed in 2009 and 450 tons of oil and gravel were removed. A Phase II ESA was completed in March 2009 and all COCs were below regulatory levels (Appendix J-144). Soil consists of fine to medium sand, silty sand, and clayey silt to a total depth of 41.5 feet bgs. No groundwater was encountered in the subsurface			Due to LA River barrier	
145.	122,	Crown Coach Site	2429	US BROWNFIELDS	VOCs, TCE, and PCE	Status: Active as a voluntary cleanup site, March, 1998 (19400008). This	Crossgradient	No	REC/Moderate Risk	Yes
	127		Washington Blvd.			site is the former location of the Coach Site. In 1992 40,000 tons of soil was removed, and an additional 6000 tons of soil was removed in 1998. Investigation and remedial actions occurred in 1998. In 2013 a soil vapor baseline assessment, groundwater assessment, and soil vapor extraction was completed. The site was found to contain VOCs, PCE, and TCE in the soil and soil vaporThe site has been redeveloped; however, a soil vapor probe network and SVE system on the northeast corner of the site, with an anticipated operation until December, 2017 (Appendix J-145).	The site is located adjacent to Segment 4a		Active case	
146.				SEMS-ARCHIVE	None	Status: Case closed (T0603774420). No additional information listed on	Downgradient	No	HREC/Low Risk	No
		A-Abbey Metals	Street 1931 Mateo Street	CA LUST		GeoTracker or ENVIROSTOR.	The site is located 2,100 feet southwest of Segment 4a		Due to distance	
147.	124	, ,		CA SWRCY	Metals	Status: Inactive – Action required as of May 2006 (60000313). This site is	Downgradient	No	REC/Low Risk	No
			Street			listed as part of a Discovery Project to determine if metal recycling facilities pose a threat to human health & the environment. A site screening was performed and further action is noted.	The site is located 2,700 feet southwest of Segment 4a		Due to distance	





Table A1	able A1. Potential Sites of Concern to the Project Area									
HDR Map Number ¹	EDR Map Code ²	Site Name	Address	Regulatory Listings ³	Contaminants of Concern	EnviroStor or GeoTracker Agency Information	Upgradient/ Downgradient and Location	Associated Photo (Appendix K)	Determination/	Phase II Recommendation
148.	126	Safe Planet Recycling		CA SWRCY	Solid Waste	Permitted recycling facility.	Downgradient	No	None/Low Risk	No
			Street				The site is located 2,600 feet southwest of Segment 4a		Due to distance	
149.	127	Vacant Lot	2455 Washington Blvd	CA LUST	VOCs, TCE, and PCE	Status: Open – site assessment as of December 2014 (T10000006072). LUST cleanup site. Same information listed as the Crown Coach Site (Appendix J-145).	Downgradient The site is located 700 feet south of Segment 4a	No	REC/Low Risk Due to distance, groundwater flow	No
						The site is underlain by interbedded layers of gravel, sand, silt, and clay. Deposits underlying the site are; Alluvium, Lakewood Formation, and San Pedro Formation.			direction, and limited ground disturbance	
						Groundwater was encountered at a depth of 330 feet bgs				
150.		Central Repair Yard Amtrack Redondo Junction Facility	Washington Blvd.	CA SWF/LF, CA HIST CORTESE, CA LUST CA HIST UST, CA		Status: Case closed as of July 1996 (T0603700644). LUST was reported in June 1991. No additional documentation was available on GeoTracker or ENVIROSTOR. Status: Active since January 2003 (19400012). DTSC entered into a	Downgradient The site is located 1,100 feet south of Segment 4a	Photo 32	REC/Low Risk Due to distance	No
			Washington Blvd.	Cortese		Voluntary Cleanup Agreement with the National Railroad Passenger Corporation. The purpose of this Agreement is to provide the terms and conditions to conduct a soil gas investigation of the site under the oversight of DTSC. A Human Health Risk Assessment was completed in July 2010. DTSC recommended the preparation of a workplan for a soil vapor risk assessment. COCs include TPH, PAHS, and VOCs (Appendix J-150).				
151.	127	ACTA	2026 Santa Fe Avenue	CA LUST	Undetermined	Status: Case closed as of April 2002 (T0603760880). LUST case reported December 1998.	Downgradient The site is located 1,800 feet southwest of Segment 4a	No	HREC/Low Risk Due to distance	No
152.	129	Industrial Service Oil			PCE, TCE, and TPH	Status: Case active as of January 2008 (80001737). The site was formerly an	Downgradient	No	REC/Low Risk	No
		Company		COR ACTION, US FIN ASSUR		oil and anti-freeze treatment and storage facility and PCE, TCE and TPH-motor oil were detected in soil and soil vapor. The facility has been in negotiation with DTSC to continue the corrective action project and begin the RCRA Facility Investigation portion of the project. Sampling of the site is needed to identify and characterize contaminants that may have been released at the facility. A Groundwater Migration Control Plan was submitted in December, 2010, which stated that water contamination was considered unlikely due to the depth to groundwater. Groundwater flow direction near the site is to the south.	The site is located east of LA River barrier		Due to LA River barrier	





Т	able A1. Potential Sites of Concern to the Project Area										
1	HDR Map Iumber¹	EDR Map Code ²	Site Name	Address	Regulatory Listings³	Contaminants of Concern	EnviroStor or GeoTracker Agency Information	Upgradient/ Downgradient and Location	Associated Photo (Appendix K)	Determination/ Risk Ranking	Phase II Recommendation
	153.	134		2715 Washington Blvd.	CA LUST	TPHs	was reported in August 2002. No additional documentation was available on GeoTracker	Downgradient The site is located east of LA River	No	HREC/Low Risk Due to LA River barrier	No
	154.	137	· · · · · · · · · · · · · · · · · · ·	2448 25 th Street	US FIN ASSUR	Metals	as a metal recycler with two melting furnaces on-site. DTSC cited the	Downgradient The site is located 3,400 feet southwest of Segment 4a	No	REC/Low Risk Due to distance	No
	155.	137	Kellogg Oil Company	2465 25 th Street	ENVIROSTOR	TPHs		Downgradient The site is located 3,300 feet southwest of Segment 4a	No	Undetermined/ Low Risk Due to distance	No

Notes

Sites listed in bold print are considered by ASTM to be a Recognized Environmental Concern (REC), Historic REC (HREC), or Controlled REC.

- 1 This map code was assigned to the site for the purposes of the report and is not included in the EDR report map coding.
- ² Corresponds to location of site as indicated in the EDR Report (Appendix C).
- ³ Complete acronym list is included in the EDR report (Appendix C).





(THIS PAGE INTENTIONALLY LEFT BLANK)



Table A2. Sanborn	® Fire Insurance Maps Summary			
Years	Segment 1	Segment 2 and 3	Segment 4	Segment 5 and 6
1888	this general area. The Los Angeles Oil Burning and Supply		Several sheds were located east of Center Street, between Sainsevain Street (Commercial Street) and Lazard Street (Ducommun Street). Atchison, Topeka, and Santa Fe (AT&SF) railroad tracks were located west of the Los Angeles River. An office, stable, and construction shed were located north of First Street. Adjoining properties to the west included residences and commercial properties along Sainsevain Street (Commercial Street), and lodging structures to the north.	Sanborn® coverage was limited to small, isolated sections along this Segment. The Los Angeles River paralleled this Segment. The Los Angeles Oil Burning and Supply Company was located in the western portion. C.W. Duffy's Asphalt Refining Works and Asphalt Oil Refining Company were located immediately east of the LOAB facility. Both companies contained crude oil and refined oil ASTs, with a 20-foot tall crude oil AST. Railroad tracks were located along Alhambra Avenue. The Mission Tower and the railroad ROW. An orchard was located north of Macy Street (current Cesar Chavez Avenue); a platform and AT&SF railroad tracks were
				located south of Macy Street; and a plumbing supply warehouse was located east of Keller Street. A lodge, residences, and a candy store were located south of Former Aliso Street, north of Commercial Street. Adjoining properties to the west include: Stearns Manufacturing Iron and Woodwork and Machine Shop, Willamette Steam Mills Lumbering Company Lumber Yard, J.D. Hooker and Company Riveted Sheet Iron Water Pipe Works, and residences. Adjoining properties to the east include: the California Star Winery, residences, and orchards.
1894	om the southern portion. Chinese Quarters and residences were	Residences, a saloon, a grocery store, the Bethlehem Church, and lodging structures were located to the north and south of Commercial Street (formerly Sainsevain Street), between Vignes and Center Streets. Residences and the Maier and Zobelein Brewery were located to the west. Small commercial properties, the Southern California Macaroni Factory, residences, and the Los Angeles Lightning Company were located to the north. The Los Angeles Lightning Company consisted of five large "gasometer" ASTs, an oil AST, a 15,000-gallon water AST, a purifying house, lime house, condenser, and industrial machinery. Stables, dwellings and lodging structures were located across Center Street, adjacent to the eastern portion Segment 3. Residences were located south of Ducommun Street.	Sparsely spaced residences were located east of Center Street, between Commercial and Ducommun Streets. The W.P. Fuller Company Oil warehouse and oil tanks were located to the north. The Crescent Coal Company Wood and Coal Yard were located within the railroad ROW between Turner and First Streets. Adjoining properties to the west include the Los Angeles Mineral Mill (east end of Jackson Street) with associated crude oil ASTs, Crescent Oil Company, Citizens Ice Company Works with associated oil ASTs, Diamond Coal Company Coal Yard, and the James Hill and Sons Company Pickle Works. Residences, and the Busch and Hannon Wagons and Agricultural Implements company were located to the north. The Los Angeles River paralleled this Segment. Azusa Ice and Cold Storage, and Smith Paving Company Yard and Works were located within the railroad ROW.	Railroad tracks were located along Alhambra Avenue throughout the northern portion of Segment 5. The Morris and Jones Wood Yard was located on the southeast corner at the intersection of Alhambra Avenue and Date Street. The C.W. Duffy's Asphalt Refining Works and Asphalt Oil Refining Company were both gone by this time. Cudahy Packing Company (Cudahy) was located northwest of the Macy Street and the Los Angeles River intersection. The Cudahy facility consisted of numerous sheds, warehouses, and processing facilities for pork products. Several crude oil ASTs were also located on the property. South of Macy Street, an agricultural implement warehouse and furniture company warehouse were noted. A coal derrick with a tramway was located within the railroad ROW to move coal from railroad cars to the Los Angeles Lighting Company, located at the northwest corner of the intersection of Keller and Former Aliso Streets. The Los Angeles Lighting Company consisted of a 43,500-cubic-foot gas AST and a crude oil AST. Bush and Hanon Wagons and Agricultural Implements were located south of Former Aliso Street. The remaining adjoining properties were consistent with the previous year map.
1906	from Former Aliso Street (current US-101) to Macy Street (current Cesar Chavez Avenue). Pioneer Roll Paper Company, American Conduit Company, and portions of E.K. Wood Lumber Company Yard and Planning Mill were located on the central portion of Segment 1, south of Macy Street. A railroad spur (side track) was located on this portion of the Site alongside these	A railroad spur was located on Commercial Street within Segment 3. A property labeled as "Oil and Asbestos Warehouse" was located within Segment 3, north of Commercial and between Vignes and Center Streets. The Los Angeles Gas and Electric Company had additional structures at its facility, north of the Segment 3. The Macaroni and Candy Factory, a partially constructed warehouse, and residential tenements were located adjoining east of Segment 3. A Los Angeles Gas and Electric	A hydrated lime factory, furniture warehouse, lime and cement warehouse (east end of Turner Street), and the Lee Chamberlain Company with associated grinding room and coal shed, were located within the AT&SF railroad right-of-way of Segment 4. Two Los Angeles Gas and Electric Company 1,000,000-gallon gas ASTs were located adjoining west of Segment 4, between Ducommun and Jackson Streets. The Diamond Oil Company with associated coal storage shed	





Table A2. Sanborn® Fire Insurance Maps Summary								
Years	Segment 1	Segment 2 and 3	Segment 4	Segment 5 and 6				
	on the southern portion of Segment 1. Adjoining facilities included: the Barber Asphalt Company (north), which contained several large ASTs labeled as "oil tanks on ground"; Kerckhoff Cuzner Mill & Lumber Company; California Truck Company's Stable and Corral; additional industrial and residential structures (west); and the Maier & Zobelein Brewery (southeast and south beyond Former Aliso Street). A pipe tunnel was located beneath Former Aliso Street connecting two Maier Brewing Company facilities.	Company property consisting of two, one-million gallon "gas holder" ASTs and an associated compressor were located at the southeast corner of the intersection of Ducommon and Center Streets, southeast of Segment 3.	and oil ASTs were located adjoining west of Segment 4, between Jackson and Turner Streets. The National Ice Company Plant, Diamond Oil Company Yard and Western Door and Sash Company were also located adjoining west of Segment 4. The California Ornamental Brick Company with associated gas ASTs and coal storage areas was located adjoining south of Segment 4, across First Street. The remaining portions of Segment 4 and adjoining properties were generally the same as on the 1894 map.	Alhambra Avenue consisted of separate railroad tracks with railroad spurs branching off to the north and south of Alhambra Avenue. Southern Refining Company and an Amalgamated Oil Company storage yard were located on the north side of Alhambra Avenue. Both companies consisted of numerous oil ASTs. The Southern Refining Company property also maintained an AST with "iron agitator." Adjoining properties were generally industrial (pipe and iron works) facilities and residential. The Los Angeles Pressed Brick Company was located adjoining south of the western portion of Segment 5, and several oil ASTs and an oil UST were located on the property.				
				The eastern portion of Segment 5 consisted of several sets of railroad tracks running adjoining to the west of the Los Angeles River. The Amalgamated Oil Company was partially located on the eastern portion of Segment 5. Facilities (from north to south) included cattle pins and the Cudahy Packing Company, north of Macy Street. The Cudahy facility consisted of numerous ASTs and a crude oil UST. R. Schoenhofen Brewing Company warehouse, James Hill & Son Pickle Company, Los Angeles Gas and Electric Company, Crane Company Warehouse, and Plumber Supply Warehouse were located between Macy and Former Aliso Streets. The Los Angeles Gas and Electric Company maintained several crude oil ASTs. The National Mill and Lumber Company occupied the property between Former Aliso and Commercial Streets. This facility consisted of lumber and coal storage yards. Adjoining properties to the eastern portion this Segment were generally the same as on the 1894 map.				
1920	The 1920 Sanborn® map showed numerous structures, but no land use detail. Railroad spurs south of Macy Street replaced the former locations of Pioneer Roll Paper Company, American Conduit Company and E.K. Wood Lumber Company Yard and Planning Mill. The configuration of the structures located south of the railroad spurs were consistent with the Chinese Quarters illustrated on the 1906 map. Also, structures were configured similar to residences shown on the 1906 map.	The 1920 Sanborn® map showed numerous structures, but no land use detail. An additional gas holder AST was located southeast of Segment 3.	The 1920 Sanborn® map showed numerous structures, but no land use detail. Multiple railroad tracks and structures between the tracks were located within the eastern portion of Segment 4. A gas holder AST was located on the property east of Center Street, between Commercial and Ducommun Streets.	The 1920 Sanborn® map has limited coverage for this Segment, with no coverage for the western portion. The eastern portion was generally the same as on the 1906 map. Several steel ASTs containing oil were located south of Macy Street and west of Keller Street. Two large gas holder ASTs were located west of Center Street. The remaining adjoining properties were consistent with the 1906 map.				
1950	Railroad ROWs and a LAUS train concourse, passenger loading platforms, and an access tunnel were noted. A Post Office mail bag loading dock and warehouse were located east of the train platforms, between Ramirez Street and Lyon Street. A tool warehouse, and a beer bottling warehouse and other associated structures of the Maier Brewing Company were located south of Former Aliso Street. Two Maier Brewing Company storage warehouses were located between Lyon and Vignes Streets. An auto repair facility with associated gas and oil operations and truck storage yard were located to the east. A United States (US) Post Office Terminal Annex, LA County Fire Station #4, railroad spurs, and Hydril Inter-American Company Oil Well Equipment	A metal oven equipment manufacturer, burlap sack manufacturer, SCG warehouse and 15,000,000 cubic-foot steel gas AST were located within this Segment. Maier Brewing Company, an old tire and scrap metal yard, and a rotary aluminum smelter were located to the west, across Vignes Street. The SCG Butadiene Division and Los Angeles County Agricultural Commission were located adjoining north this Segment across Former Aliso Street. A burlap sack warehouse and several small storage warehouses were located adjoining east, and a 6,000,000-cubic-foot SCG gas AST with industrial materials were located to the east-southeast of Segment 3. The SCG Ducommun Street Plant and a 10,000,000-cubic-foot SCG gas AST were located on the east and	The SCG yard with elevated butadiene storage ASTs have been removed.	The western portion was industrial. Hydril Corporation Oil Equipment Manufacturing, Gladding, McBean and Company, Diamond Oil Company, and Connelly Iron Sponge and Governor Company Manufactured Gas Purifying Compound were located south of Alhambra Avenue. Each facility consisted of numerous ASTs of varying size, containing oil or some sort of petroleum product. AT&SF railroad tracks and railroad spurs were located parallel the Los Angeles River, from Mission Tower south to Commercial Street. A facility consisting of a building for hydrogen gas, vegetable oil refinery building, and numerous ASTs were located adjoining a manufactured Dutch cleanser facility. Roofs for the hydrogen gas and vegetable oil refinery				





Table A2. Sanborn® Fire Insurance Maps Summary								
Years	Segment 1	Segment 2 and 3	Segment 4	Segment 5 and 6				
	Manufacturing facility were located west of the northern portion of Segment 1. A turf manufacturer, gas and oil facility, and Gladding, McBean & Company (pottery company) were located to the east, along Clara, Avila and Bauchet Streets. The pottery company contained an oil house, lab, and auto repair facility. Commercial and industrial facilities were located along Former Aliso Street. Gas and oil stations were located at 323 Former Aliso Street, and 620 Alameda Street. The SCG Butadiene Division was located to the east with three large purifier storage ASTs, oil scrubbers and other industrial processing machinery.	west sides of Center Street, respectively, to the south-southeast of Segment 3.		buildings were made of corrugated asbestos. The Cudahy Packing facility, containing numerous crude oil ASTs, a fertilizer factory, and pork and poultry processing facilities, was located north of Macy Street. A pipe warehouse and crane were located between Macy and Former Aliso Streets. A paper and cloth bailing company and beer warehouse were located between Former Aliso and Commercial Streets. The SCG Butadiene Division was located to the west from Alhambra Avenue (Mission Tower) to Former Aliso Street. The SCG Butadiene Division consisted of industrial processing equipment and numerous large (up to 19,000,000 cubic feet in capacity) natural gas holder, crude oil, and purifier ASTs.				
1953	The Santa Ana Freeway (US-101) was located south of Segment 1, at the former location of Former Aliso Street. The US Post Office located west of Segment 1 was expanded to the north. A rubber product manufacturing plant, with a paint dipping area, was located east of the northern portion of Segment 1. The remaining Site and vicinity was generally the same as the 1950 map.	The SCG warehouse located north of Commercial Street within Segment 3 was occupied by the Maier Brewing Company. The Santa Ana Freeway (US-101) was located north of Segment 3, at the former location of Former Aliso Street. The rotary aluminum smelter west of Segment 3 was gone. The remaining portions of Segment 3 and adjoining properties were generally the same as on the 1950 map.	The remaining portions of the adjoining properties are generally similar as the previous year map.	Several structures (kilns and storage structures) within the Gladding, McBean and Company facility had been modified or removed. The ASTs associated with the SCG Butadiene Division, located adjacent to Mission Tower had been removed. Additional ASTs were located on the eastern portion, north of Macy Street. The large ASTs on the SCG Butadiene Division property were gone, with the exception of a 10,000,000-cubic-foot natural gas AST located at the SCG Macy Street Plant. The remaining portions of the adjoining properties are generally similar as the previous year map.				
1954	A lumber yard was located on the eastern portion of Segment 1, just south of Macy Street. Additional residences were located east of the northern portion of Segment 1 on Avila and Bauchet Streets.	Additional buildings were located at the Maier Brewing Company located north of Commercial Street, between Vignes and Center Streets. A salvage yard and parking area were located northeast of the intersection of Vignes and Ducommun Streets within Segment 3. The SCG Butadiene Division and LA County Agricultural Commission north of Segment 3, across the freeway, were gone. A freeway onramp was located on the property that adjoined west of Segment 3, north of Commercial Street. The remaining portions of Segment 3 and adjoining properties were generally the same as the 1953 map.		The Connelly Iron Sponge and Governor Company Manufactured Gas Purifying Compound, which formerly adjoined south of the western portion of Segment 5, was gone. The remaining portions of Segment 5 and the adjoining properties were generally the same as on the 1953 map.				
1957	A post office loading dock was located east of the Segment 1 passenger loading platforms, between Ramirez and Lyon Streets. A large warehouse associated with the Maier Brewing Company, occupied a portion of the property southeast of Segment 1, between Lyon and Vignes Streets. Maier Brewing Company also occupied the property west of Vignes Street, which ended in a cul-de-sac. Additional residences were located east of the northern portion of Segment 1 on Avila and Bauchet Streets. The Gladding, McBean & Company facility was no longer occupied or operational.	No land significant land use changes were noted from the previous year.	Segment 4 and the adjoining properties were generally the same as on the 1954 map.	Two structures consisting of a hard chrome plating facility and a frozen food packaging and shipping facility, were located near adjoining south-southwest of the northwestern portion of Segment 5 (near Mission Tower). A grocery warehouse and bottle warehouse were located west of the eastern portion of Segment 5, north of the former Cudahy Packing facility, which was now mostly vacant. The remaining portions of Segment 5 and the adjoining properties were generally the same as the 1954 map.				
1960	A post office loading dock was located east of the Segment 1 passenger loading platforms, between Ramirez and Lyon Streets. A large warehouse associated with the Maier Brewing Company, occupied a portion of the property southeast of Segment 1, between Lyon and Vignes Streets. Maier Brewing Company also	Additional burlap bag manufacturing facilities were located adjoining south of Segment 3. The remaining portions of Segment 3 and adjoining properties were generally the same as the 1957 map.	No land significant land use changes were noted from the previous year.	A glass warehouse was located north of the hard chrome plating facility adjoining south of the northwestern portion of Segment 5. The manufactured Dutch cleanser facility and adjacent hydrogen gas building, vegetable oil refinery building, and associated ASTs were gone, and a paper towel warehouse and				





Years	Segment 1	Segment 2 and 3	Segment 4	Segment 5 and 6
	occupied the property west of Vignes Street, which ended in a cul-de-sac. Additional residences were located east of the northern portion of Segment 1 on Avila and Bauchet Streets. The Gladding, McBean & Company facility was no longer occupied or operational.			scrap metal storage yard were located in the same area. A ceramic warehouse, laundry and textile chemical manufacturing company, and rolled paper warehouse, were located north of the former Cudahy Packing facility. The remaining portions and the adjoining properties were generally the same as the 1957 map.
1964	A.B.C. Brewery and Brewery Bottling, was located between Lyons Street and Vignes Street. Residences were noted east of Avila	A truck storage structure with associated gas and oil equipment was located on the property at intersection of Vignes and Commercial Streets. Maier Brewing Company was located to the west, south of Commercial Street. The remaining portions and the adjoining properties were generally the same as the 1960 map.	No land significant land use changes were noted from the previous year.	The Gladding, McBean and Company and the Diamond Oil company were removed, and the Los Angeles County Central Jail was constructed. Several buildings (miscellaneous storage and vehicle repair) at the former Cudahy Packing facility, the pipe warehouse and crane located between Macy and Former Aliso Streets, and the SCG Butadiene Division development in the eastern portion were removed. The remaining portions and the adjoining properties were generally the same as the 1960 map.
1965	One of the Maier Brewing Company warehouse structures located southeast of the LAUS passenger loading platforms was removed. The Los Angeles County Central Jail was constructed, just north of Vignes Street. The remaining portions and vicinity were generally the same as on the 1960 Sanborn® map.	A burlap bag warehouse was located at the intersection of Vignes and Ducommun Streets. The remaining portions and the adjoining properties were generally the same as on the 1964 map.	The Consolidated Milling Company located between Commercial and Ducommun Streets was replaced by the Continental Chemical Products Company. The remaining portions and the adjoining properties were generally the same as on the 1964 map.	Additional structures (containing former meat processing and storage areas) at the former Cudahy Packing facility were removed. The remaining portions and the adjoining properties were generally the same as on the 1964 map.
1968		No land significant land use changes were noted from the previous year.	The Southern California Poultry Company previously located on the north and south side of Temple Street was replaced by the Poppy Food Company. The remaining portions and the adjoining properties were generally the same as on the 1965 map.	No land significant land use changes were noted from the previous year.
1970	Segment 1 and the immediate vicinity were generally the same as on the 1965 map. LAUS railroad tracks were located on Segment 1.	No land significant land use changes were noted from the previous year.	No land significant use changes were noted from the previous year.	No land significant land use changes were noted from the previous year.

Source: Kleinfelder 2014





Table A3. Summary of Historical Aerial Photographs				
Year	Segment 1	Segment 2 and 3	Segment 4	Segment 5 and 6
1923			Segment 4 was located in a developed area. Commercial, Center, Ducommun, Jackson, Temple, and Banning Streets were located within or in the vicinity of Segment 4. Numerous structures, consistent with those shown on a 1920 Sanborn® map, were located within Segment 4. A large AST was located east of Center Street, between Commercial and Ducommun Streets. Railroad tracks were located on portions of Segment 4. A large structure was located between two sets of railroad tracks south of Commercial Street, and another structure was located between Ducommun and Jackson Streets. Adjoining properties consisted of several large industrial type facilities to the north, the Los Angeles River to the east, and numerous industrial type facilities to the west. A large AST was located west of Center Street, between Ducommun and Jackson Streets, and a facility with several large ASTs was located south of Jackson Street, adjoining Segment 4. Aerial photo coverage south of Temple Street was not provided on the 1923 photograph.	Segment 5 was developed with mixed commercial/industrial and residential type structures. Railroad tracks and railroad spurs were located throughout the western portion of Segment 5, along Alhambra Avenue. Two large industrial type facilities, consistent with Gladding, McBean and Company and the Puente Oil Company, as shown on maps, were located on the western portion of Segment 5, south of Alhambra Avenue. Both facilities maintained of several ASTs. Adjoining properties near the western portion of Segment 5 were primarily industrial type properties and vacant land. Four large ASTs were located northwest of the intersection of Alhambra Avenue and the Los Angeles River, near Mission Tower; and an AST was located at the southwest corner. Railroad tracks and industrial type properties were located on the eastern portion of the Segment 5, between Macy Street and Mission Tower. Commercial type properties were located on the eastern portion of Segment 5, between Macy and Commercial Streets. Mission Tower and industrial type properties, including four ASTs, adjoining north of Segment 5. The Los Angeles River adjoined to the east. Commercial Street and industrial type properties, including several large ASTs, consistent with those associated with the SCG Butadiene Division, as shown on Sanborn® maps, were located adjoining west of the eastern portion of Segment 5, between Former Aliso and Macy Streets. Numerous industrial type facilities and vacant land were located adjoining west of this portion of Segment 5, north of Macy Street.
	Segment 1 was located in a developed area with both commercial/industrial and residential size structures. Railroad tracks and railroad spurs were located throughout the southern portion of Segment 1, north of Former Aliso Street and south of Macy Street. A large facility, consistent with structures at Gladding, McBean and Company noted on Sanborn® maps, was located on the northern portion of Segment 1. Former Aliso Street was located south of Segment 1, and Lyon and Ramirez Streets were located east of Segment 1 with commercial and residential size structures beyond. Alhambra Avenue and industrial facilities were located north of Segment 1; residential and industrial sized structures were located to the west. Three large ASTs were located east of Segment 1 and east of Vignes Street.	1923- Segment 3 was located in a developed area. Adjoining streets included Former Aliso Street (north), Vignes Street (west) and Center Street (east). Commercial Street was located through the central portion of Segment 3. Numerous commercial/industrial structures, consistent with those shown on a 1920 map, were located within and adjoining to Segment 3. Six ASTs were located north of Segment 3, across Former Aliso Street, and two large ASTs were located south-southeast of Segment 3. 1928 - A large AST was located within Segment 3 at the southwest corner of the intersection of Commercial Street and Center Street. The configuration of the structures located within the remaining portions of Segment 3 and on adjoining properties were generally the same as on the 1923 photograph.	An additional large AST was located west of Center Street, between Commercial and Ducommun Streets. Railroad tracks were located within Segment 4, south of Temple Street, and large industrial structures were located adjoining west of Segment 4 in this area. The First Street overpass, railroad tracks, storage yards, and several small structures were located adjoining south of Segment 4. The remaining portions of Segment 4 and adjoining properties were generally the same as on the 1923 photograph.	Several industrial facilities were located on the western portion of Segment 5, north of Alhambra Avenue. Several additional ASTs were located on the south side of railroad tracks near Mission Tower (northern portion of Segment 5). The four ASTs located north of the railroad tracks were gone. The remaining portions of Segment 5 and the adjoining properties were generally the same as on the 1923 photograph.
1938	Railroad tracks and LAUS railroad passenger platforms were located within Segment 1. Five passenger platforms were located from Former Aliso Street (on the south) to the Macy Street undercrossing. Railroad tracks continued north from the platforms to just past Vignes Street at the northern end of Segment 1. A structure was located east of the railroad tracks between Vignes and Bauchet Streets. The LAUS (in construction	No Changes Noted	No Changes Noted	The railroad tracks on the western portion of Segment 5 were oriented similar to the current layout. The railroad tracks on the northern portion of Segment 5 (near Mission Tower), curved southeast and continued south along the eastern portion of Segment 5. The ASTs located on the western portion of Segment 5, associated with the Puente Oil Company south of Alhambra Avenue, and railroad tracks were gone. Vacant land was located





Table A3. Sumi	Table A3. Summary of Historical Aerial Photographs				
Year	Segment 1	Segment 2 and 3	Segment 4	Segment 5 and 6	
	phase) between Former Aliso Street and Macy Street, residential structures, and industrial size properties between Macy Street and Alhambra Avenue, were located adjoining west of Segment 1. Railroad tracks (Segment 5) and a vacant property, were located adjoining north of Segment 1. Lyons and Ramirez Streets (dirt road) with industrial and residential type structures were located adjoining east of Segment 1, east of Macy Street. Numerous structures were located adjoining east of Segment 1 between Macy and Vignes Streets. A large industrial type facility, with structures consistent with the Gladding, McBean and Company shown on Sanborn® maps, was located east of Segment 1, north of Vignes Street. Former Aliso Street and commercial/industrial type were located adjoining south of Segment 1. An additional AST was located east of Segment 1, east of Vignes Street.			adjoining north of the western portion of Segment 5. At least eight ASTs were located adjoining north of the eastern portion of Segment 5, near Mission Tower. The remaining portions of Segment 5 and the adjoining properties were generally the same as on the 1928 photograph.	
1947, 1948, and 1952	LAUS and a large facility (existing US Post Office) located immediately north of Macy Street were located adjoining west of Segment 1. A large AST was located north of Macy Street, east of Segment 1. The remaining portions of Segment 1 and adjoining properties were generally the same as on the 1938 photograph.	Structures present on Segment 3 were consistent with the structures shown on the 1950 Sanborn® map. The property at the northwest corner of the intersection of Commercial and Center Streets was vacant. The remaining portions of Segment 3 and adjoining properties were generally the same as on the 1938 photograph, with the exception of minor structural configuration changes.	An industrial cooling tower, consistent with that shown at a SCG Absorption Plant on the 1950 Sanborn® map, was located on the property adjoining west of Segment 4, between Jackson and Temple Streets. The former ASTs on this same property were gone. The remaining portions of Segment 4 and adjoining properties were generally the same as on the 1938 photograph.	The railroad tracks were expanded on the western portion of Segment 5. Several new industrial facilities were located south of the railroad right-of-way, each which contained several ASTs. Three large ASTs related to the SCG Butadiene Division facility were located adjoining west of the eastern portion of the Segment 5, south of Alhambra Avenue near Mission Tower. A residential development and additional industrial type facilities were located adjoining north of the northern portion of Segment 5. The SCG Butadiene Division facility (as noted on Sanborn® maps) was expanded north from Macy Street to Mission Tower. The SCG facility consisted of numerous large ASTs. South of E. Macy Street, a group of three ASTs located adjoining west of the eastern portion of Segment 5, south of Macy Street, were replaced by two ASTs. The remaining portions of Segment 5 and the adjoining properties were generally the same as on the 1938 photograph.	
1952	No Changes Noted	No Changes Noted	No Changes Noted	Several large ASTs, including one affiliated with the SCG Butadiene Division facility, were removed from the adjoining properties near the western portion of Segment 5, south of Alhambra Avenue. A structure located south of the railroad right-of-way on the eastern portion of Segment 5, and several large ASTs affiliated with the SCG Butadiene Division facility between Macy Street and Alhambra Avenue, adjoining west of the eastern portion of Segment 5, were removed. The remaining portions of Segment 5 and the adjoining properties were generally the same as on the 1947 and 1948 photographs.	
1964 and 1965	A large building was located adjoining east of the railroad platforms. Four large ASTs east of Segment 1 and Vignes Street were gone. The Gladding, McBean and Company facility, located east of the northern portion of Segment 1, was replaced with the Los Angeles County Central Jail facility. The Santa Ana Freeway (US-101) and a large structure were located south of Segment 1. The remaining portions of Segment 1 and adjoining properties were generally the same as on the 1952 photograph.	the western portion of Segment 3. Center Street was paved and continued north through Segment 3 beneath US-101. The	Ducommun Street was gone and a smaller structure was located in the general vicinity. The facilities were modified on the properties adjoining west of Segment 4, between Jackson and Temple Streets, and between Temple and Banning Streets. The remaining portions of Segment 4 and adjoining properties were	The Gladding, McBean and Company facility, adjoining east of the western portion and south of the northern portion of Segment 5, was replaced with the Los Angeles County Central Jail facility. A parking lot was located east of the Los Angeles County Central Jail facility. The SCG Butadiene Division ASTs located south of Mission Tower were gone, and three large structures, consistent with the 1960 Sanborn® map, were located adjoining south of the tracks. The ASTs adjoining the Mission Tower area	





Year	nary of Historical Aerial Photographs Segment 1	Segment 2 and 3	Segment 4	Segment 5 and 6
Tear	Segment 1	Segment 2 and 3	Segment 4	were gone and a large structure was located to the south of Segment 5. Numerous structures associated with The Cudahy Packing and SCG Butadiene Division facilities were removed from the properties that adjoined west of the eastern portion of Segment 5. The remaining portions of Segment 5 and the adjoining properties were generally the same as on the 1952 photograph.
1976 and 1977	No Changes Noted	The large AST located on Segment 3 (east of Center Street) and the two ASTs located near Ducommun Street were gone. Large structures were located on the properties north of Commercial Street and west of Center Street, and south of Commercial Street and east of Vignes Street. The remaining portions of Segment 3 and adjoining properties were generally the same as on the 1964 photograph.	The large AST and two other ASTs located west of Center Street, both north and south of Ducommun Street, were gone. The remaining portions of Segment 4 and adjoining properties were generally the same as on the 1964 and 1965 photographs.	The Los Angeles County Central Jail facility was expanded to the north and south of the existing structure at that location. A large structure was located where the parking adjoined to the east of this facility. Structures associated with the Cudahy Packing facility, a large AST (19 million-cubic-foot capacity based on Sanborn® maps) associated with the SCG Butadiene Division facility north of Macy Street, and remaining SCG structures between Macy Street and US-101, were gone. The large SCG AST located south of US-101 were also gone. The remaining portions of Segment 5 and the adjoining properties were generally the same as on the 1964 and 1965 photographs.
1979	No Changes Noted	A parking lot was located adjoining east of Segment 3 at the southeast corner of Commercial and Center Streets. The remaining portions of Segment 3 and adjoining properties were generally the same as on the 1976 and 1977 photographs.	No Changes Noted	The property located adjoining west of the eastern portion of Segment 5, between Macy Street and US-101 (former SCG Butadiene Division facility), was in a construction phase, and several new structures were located in this area. The remaining portions of Segment 5 and the adjoining properties were generally the same as on the 1976 and 1977 photographs.
1981 and 1983	No Changes Noted	Six large ASTs were located on the property at the southwest corner of Commercial and Center Streets. A structure was located south of Segment 3 at the southwest corner of the intersection of Ducommon and Center Streets. The remaining portions of Segment 3 and adjoining properties were generally the same as on the 1979 photograph.	A parking lot was located on the northwest portion of Segment 4, between Commercial and Ducommun Streets. Six ASTs were located adjoining west of Segment 4, across Center Street. A large warehouse was located at the southwest corner of Ducommun and Center Streets. The remaining portions of Segment 4 and adjoining properties were generally the same as on the 1976 and 1977 photographs.	1981 - A large new structure was located north of US-101, just south of Macy Street and west of the eastern portion of Segment 5. The remaining portions of Segment 5 and the adjoining properties were generally the same as on the 1979 photograph. 1983- Two remaining structures associated with the Cudahy Packing facility, located north of Macy Street and adjoining west of the eastern portion of Segment 5, were gone. The remaining portions of Segment 5 and the adjoining properties were generally the same as on the 1981 photograph.
1989	A tunnel was under construction beneath the southern portion of Segment 1. Several passenger platforms were removed; two platforms and two partial platforms were located on the southern portion of Segment 1. Structures adjoining the railroad platforms were removed, and numerous smaller (possibly temporary structures) were located in this area. Cleared, vacant land and additional temporary structures were located adjoining east of Segment 1. A large structure south of Segment 1, beyond US-101, was gone and this property was vacant. The remaining portions of Segment 1 and adjoining properties were generally the same as on the 1983 photograph.		A rail tunnel (LA County Metro) was under construction along the western portion of Segment 4 from First Street to Ducommun Street, and to the southeast corner of Commercial and Center Streets. The structure located between the two sets of railroad tracks near Ducommon Street was gone, and the property was converted into a parking lot. The remaining portions of Segment 4 and adjoining properties were generally the same as on the 1981 photograph.	Structures located adjoining south of the northern portion of Segment 5, near Mission Tower, were gone. Several large structures were located on the property north of Macy Street, adjoining west of the eastern portion of Segment 5. The remaining portions of Segment 5 and the adjoining properties were generally the same as on the 1983 photograph.





Table A3. Summary of Historical Aerial Photographs				
Year	Segment 1	Segment 2 and 3	Segment 4	Segment 5 and 6
1994	The LAUS passenger platforms were in a construction phase. Four platforms were located over the area of the tunnel that was constructed beneath the platforms. Foundations of two large structures were located east of the platforms. The remaining portions of Segment 1 and adjoining properties were generally the same as on the 1989 photograph.	The trench on the adjoining property east of Segment 3 was not shown. The remaining portions of Segment 3 and adjoining properties were generally the same as on the 1989 photograph.	The rail tunnel was completed, and the property within Segment 4, between Commercial and Ducommun Streets, was developed as a parking lot on its western portion and a separate fenced storage yard on its eastern portion. The rail tunnel emerged to surface level at the eastern end of Ducommun Street, and traversed south along the western edge of Segment 4. The remaining portions of Segment 4 and adjoining properties were generally the same as on the 1989 photograph.	No Changes Noted
2002	Construction activities associated with the LAUS passenger platforms and surrounding properties was completed. Seven passenger platforms were located on Segment 1, and the existing LA County Metro and Eastern Union Station buildings, and associated landscaping and parking, were located to the east. The LA County Metro Gold Line tracks were located west of the passenger platforms. A parking lot was located south of Segment 1, beyond US-101. The remaining portions of Segment 1 and adjoining properties were generally the same as on the 1994 photograph.	the same as on the 1994 photograph.	The six ASTs located adjoining west of Segment 4 were gone. The remaining portions of Segment 4 and adjoining properties were generally the same as on the 1994 photograph.	
2005	The parking lot south of Segment 1, beyond US-101, was gone and this property was vacant. The remaining portions of Segment 1 and adjoining properties were generally the same as on the 2002 photograph.	A large structure was constructed at the southwest corner of Commercial and Center Streets. The remaining portions of Segment 3 and adjoining properties were generally the same as on the 2002 photograph.	No Changes Noted	No Changes Noted
2009, 2010, and 2012	The vacant property south of Segment 1, beyond US-101, was developed with an offramp associated with southbound US-101. The property located west-northwest of the northern portion of Segment 1, just north of LA County Metro Gold Line tracks, were gone and this property was vacant. The remaining portions of Segment 1 and adjoining properties were generally the same as on the 2005 photograph.	The freeway onramp at Vignes Street was gone and the property was combined with the adjoining property to the west. The remaining portions of Segment 3 and adjoining properties were generally the same as on the 2005 photograph.	A parking facility and several small structures were located adjoining west of Segment 4, between Ducommun and Jackson Streets. A large warehouse was located adjoining west of Segment 4, between Commercial and Ducommun Streets. The remaining portions of Segment 4 and adjoining properties were generally the same as on the 2005 photograph.	Two structures located south of the northern portion of Segment 5, near Mission Tower, were gone and a large structure was located in their place. The remaining portions of Segment 5 and the adjoining properties were generally the same as on the 1989 photograph.

Source: Kleinfelder 2014





(THIS PAGE INTENTIONALLY LEFT BLANK)



Appendix B EDR Well Report





(THIS PAGE INTENTIONALLY LEFT BLANK)

Link US Area Phase I Los Angeles, CA 90012

Inquiry Number: 4614905.5w

May 11, 2016

EDR DataMap™ Well Search Report



Thank you for your business.
Please contact EDR at 1-800-352-0050
with any questions or comments.

Disclaimer - Copyright and Trademark Notice

This Report contains certain information obtained from a variety of public and other sources reasonably available to Environmental Data Resources, Inc. It cannot be concluded from this Report that coverage information for the target and surrounding properties does not exist from other sources. NO WARRANTY EXPRESSED OR IMPLIED, IS MADE WHATSOEVER IN CONNECTION WITH THIS REPORT. ENVIRONMENTAL DATA RESOURCES, INC. SPECIFICALLY DISCLAIMS THE MAKING OF ANY SUCH WARRANTIES, INCLUDING WITHOUT LIMITATION, MERCHANTABILITY OR FITNESS FOR A PARTICULAR USE OR PURPOSE. ALL RISK IS ASSUMED BY THE USER. IN NO EVENT SHALL ENVIRONMENTAL DATA RESOURCES, INC. BE LIABLE TO ANYONE, WHETHER ARISING OUT OF ERRORS OR OMISSIONS, NEGLIGENCE, ACCIDENT OR ANY OTHER CAUSE, FOR ANY LOSS OF DAMAGE, INCLUDING, WITHOUT LIMITATION, SPECIAL, INCIDENTAL, CONSEQUENTIAL, OR EXEMPLARY DAMAGES. ANY LIABILITY ON THE PART OF ENVIRONMENTAL DATA RESOURCES, INC. IS STRICTLY LIMITED TO A REFUND OF THE AMOUNT PAID FOR THIS REPORT. Purchaser accepts this Report "AS IS". Any analyses, estimates, ratings, environmental risk levels or risk codes provided in this Report are provided for illustrative purposes only, and are not intended to provide, nor should they be interpreted as providing any facts regarding, or prediction or forecast of, any environmental risk for any property. Only a Phase I Environmental Site Assessment performed by an environmental professional can provide information regarding the environmental risk for any property. Additionally, the information provided in this Report is not to be construed as legal advice.

Copyright 2016 by Environmental Data Resources, Inc. All rights reserved. Reproduction in any media or format, in whole or in part, of any report or map of Environmental Data Resources, Inc., or its affiliates, is prohibited without prior written permission.

EDR and its logos (including Sanborn and Sanborn Map) are trademarks of Environmental Data Resources, Inc. or its affiliates. All other trademarks used herein are the property of their respective owners.

FEDERAL DATABASE WELL INFORMATION

MAP <u>ID</u>	WELL <u>ID</u>
3	USGS40000139829
3	USGS40000139831
3	USGS40000139832
3	USGS40000139827
3	USGS40000139828
3	USGS40000139830
4	USGS40000139779

STATE WATER WELL INFORMATION

MAP	WELL
<u>ID</u>	ID
NO WELLS FOUND	

MAP ID	WELL ID
1	CAOG11000200866
2	CAOG11000211747
3	CAOG11000215130
4	CAOG11000216111
5	CAOG11000216081
6	CAOG11000216112
7	CAOG11000213862
8	CAOG11000216110
9	CAOG11000213861
10	CAOG11000213784
11	CAOG11000213854
12	CAOG11000213860
13	CAOG11000216113
14	CAOG11000213836
15	CAOG11000213783
16	CAOG11000213838
17	CAOG11000213909
18	CAOG11000216114
19	CAOG11000215178
20	CAOG11000213874
21	CAOG11000213855
22	CAOG11000213837
23	CAOG11000215811
24	CAOG11000213869
25	CAOG11000215574
26	CAOG11000213846
27	CAOG11000213916
28	CAOG11000213840
29	CAOG11000213868
30	CAOG11000213859
31	CAOG11000216080
32	CAOG11000213839
33	CAOG11000213853
34	CAOG11000216218

MAP	WELL
ID	ID
35	CAOG11000213845
36	CAOG11000213873
37	CAOG11000215738
38	CAOG11000216115
39 40	CAOG11000215173 CAOG11000215573 CAOG11000213852
41	CAOG11000213864
42	CAOG11000215812
43	CAOG11000216184
44	CAOG11000215569
45	CAOG11000215572
46	CAOG11000215591
47	CAOG11000213870
48	CAOG11000215740
49	CAOG11000216181
50	CAOG11000215568
51	CAOG11000215736
52	CAOG11000215739
53	CAOG11000216180
54	CAOG11000213858
55	CAOG11000215737
56	CAOG11000216300
57	CAOG11000215644
58	CAOG11000215570
59	CAOG11000213867
60	CAOG11000215741
61	CAOG11000213879
62	CAOG11000215571
63	CAOG11000213871
64	CAOG11000215643
65	CAOG11000216244
66	CAOG11000192966
67	CAOG11000215152
68	CAOG11000213844
69 70	CAOG11000213844 CAOG11000216243 CAOG11000213851
71	CAOG11000215702
72	CAOG11000215735
73	CAOG11000216247
74	CAOG11000213843
75	CAOG11000215180
76	CAOG11000213878
77	CAOG11000216156
78	CAOG11000213877
79 80 81	CAOG11000213850 CAOG11000192967
81	CAOG11000213890
82	CAOG11000213842
83	CAOG11000215732
84 85	CAOG11000213732 CAOG11000211748 CAOG11000215645
86	CAOG11000216248
87	CAOG11000211746
88	CAOG11000213865

MAP	WELL
ID	ID
89	CAOG11000213902
90	CAOG11000215630
91	CAOG11000213884
92	CAOG11000213899
93	CAOG11000215782
94	CAOG11000213941
95	CAOG11000213919
96	CAOG11000213841
97	CAOG11000213945
98	CAOG11000216309
99	CAOG11000213831
100	CAOG11000213866
101	CAOG11000215158
102	CAOG11000215575
103	CAOG11000215646
104	CAOG11000213918
105	CAOG11000213882
106	CAOG11000213876
107	CAOG11000213863
108	CAOG11000213908
109	CAOG11000213849
110	CAOG11000215606
111	CAOG11000215681
112	CAOG11000213832
113	CAOG11000213944
114	CAOG11000213932
115	CAOG11000213889
116	CAOG11000216306
117	CAOG11000192962
118	CAOG11000215783
119	CAOG11000211745
120	CAOG11000213833
121	CAOG11000215734
122	CAOG11000213883
123	CAOG11000213856
124	CAOG11000213847
125 126 127 128 129 130	CAOG11000213875 CAOG11000200818 CAOG11000213933 CAOG11000213888 CAOG11000215159
130	CAOG11000211742
131	CAOG11000215162
132	CAOG11000215611
133	CAOG11000200828
134	CAOG11000215873
135	CAOG11000213896
136	CAOG11000215612
137 138 139 140 141	CAOG11000213830 CAOG11000200829 CAOG11000213848 CAOG11000200817 CAOG11000192963 CAOG11000215163

MAP	WELL
ID	ID
143	CAOG11000213881
144	CAOG11000215698
145	CAOG11000216044
146	CAOG11000213943
147	CAOG11000215595
148	CAOG11000192965
149	CAOG11000215150
150	CAOG11000213895
151	CAOG11000192964
152	CAOG11000213926
153	CAOG11000215749
154	CAOG11000213887
155	CAOG11000213906
156	CAOG11000216302
157	CAOG11000200819
158	CAOG11000216043
159	CAOG11000215791
160	CAOG11000213894
161	CAOG11000213927
162	CAOG11000213892
163	CAOG11000215608
164	CAOG11000213928
165	CAOG11000213907
166	CAOG11000213886
167	CAOG11000215906
168	CAOG11000215592
169	CAOG11000213829
170	CAOG11000213835
171	CAOG11000215622
172	CAOG11000215876
173	CAOG11000213948
174	CAOG11000200827
175	CAOG11000213929
176	CAOG11000213880
177	CAOG11000215875
178	CAOG11000200820
179	CAOG11000215168
180	CAOG11000213949
181	CAOG11000200821
182	CAOG11000215567
183	CAOG11000213903
184	CAOG11000213898
185	CAOG11000213930
186	CAOG11000215593
187	CAOG11000216118
188	CAOG11000215167
189	CAOG11000216120
190	CAOG11000215613
191	CAOG11000213947
192	CAOG11000215605
193	CAOG11000215614
194	CAOG11000215617
195	CAOG11000213893
196	CAOG11000213942

MAP ID	WELL ID
197	CAOG11000215594
198	CAOG11000216245
199	CAOG11000192972
200	CAOG11000213951
201	CAOG11000215609
202	CAOG11000213950
203	CAOG11000216119
204	CAOG11000215616
205	CAOG11000213897
206	CAOG11000215798
207	CAOG11000213802
208	CAOG11000200822
209	CAOG11000215597
210	CAOG11000215596
211	CAOG11000189658
212	CAOG11000211743 CAOG11000215801
213 214	CAOG11000215801 CAOG11000216102
214	CAOG11000218102 CAOG11000213936
216	CAOG11000213936 CAOG11000216101
217	CAOG11000210101 CAOG11000211744
218	CAOG11000211744 CAOG11000189700
219	CAOG11000109700
220	CAOG11000215610
221	CAOG11000213828
222	CAOG11000213020
223	CAOG11000132371
224	CAOG11000215618
225	CAOG11000213901
226	CAOG11000213931
227	CAOG11000215642
228	CAOG11000215179
229	CAOG11000215874
230	CAOG11000216124
231	CAOG11000216246
232	CAOG11000213934
233	CAOG11000215619
234	CAOG11000213804
235	CAOG11000215641
236	CAOG11000215633
237	CAOG11000213803
238	CAOG11000215647
239	CAOG11000215620
240	CAOG11000215792
241	CAOG11000216314
242	CAOG11000213900
243	CAOG11000216216
244	CAOG11000215615
245	CAOG11000215623
246	CAOG11000211739
247	CAOG11000215624
248	CAOG11000213904
249	CAOG11000213823
250	CAOG11000215639

MAP ID	WELL ID		
251 252	CAOG11000215797 CAOG11000215640		
253	CAOG11000192970		
254	CAOG11000215621		
255	CAOG11000215155		
256	CAOG11000215607		
257	CAOG11000216315		
258	CAOG11000215631		
259	CAOG11000215901		
260	CAOG11000215900		
261	CAOG11000216317		
262	CAOG11000215794		
263	CAOG11000216049		
264	CAOG11000215638		
265	CAOG11000216217		
266	CAOG11000216123		
267	CAOG11000215629		
268	CAOG11000216121		
269	CAOG11000215634		
270	CAOG11000215154		
271	CAOG11000215648		
272	CAOG11000216048		
273	CAOG11000215793		
274	CAOG11000215637 CAOG11000215636		
275 276	CAOG11000215636 CAOG11000216301		
277	CAOG11000210301		
278	CAOG11000215905 CAOG11000215628		
279	CAOG11000215020		
280	CAOG11000210122 CAOG11000213827		
281	CAOG11000215802		
282	CAOG11000216053		
283	CAOG11000215799		
284	CAOG11000213891		
285	CAOG11000216051		
286	CAOG11000215899		
287	CAOG11000213940		
288	CAOG11000215635		
289	CAOG11000213826		
290	CAOG11000216133		
291	CAOG11000216050		
292	CAOG11000215627		
293	CAOG11000215625		
294	CAOG11000216052		
295	CAOG11000215795		
296	CAOG11000216305		
297	CAOG11000215632		
298	CAOG11000216914		
299	CAOG11000215805		
300	CAOG11000216047		
301	CAOG11000216303		
302	CAOG11000215626		
303 304	CAOG11000215796 CAOG11000216135		
- - ·			

MAP ID	WELL ID		
305 306 307	CAOG11000205248 CAOG11000215588 CAOG11000215800		
308	CAOG11000216318		
309	CAOG11000216316		
310	CAOG11000215806		
311 312	CAOG11000213825 CAOG11000215790		
312	CAOG11000215790 CAOG11000216183		
314	CAOG11000215191		
315	CAOG11000215212		
316	CAOG11000216134		
317	CAOG11000215788		
318	CAOG11000216304		
319	CAOG11000215765		
320 321	CAOG11000215789 CAOG11000213801		
322	CAOG11000213801 CAOG11000213782		
323	CAOG11000215293		
324	CAOG11000215302		
325	CAOG11000215315		
326	CAOG11000194210		
327	CAOG11000194211		
328 329	CAOG11000214097 CAOG11000204478		
330	CAOG11000204478		
331	CAOG11000214313		
332	CAOG11000205228		
333	CAOG11000204699		
334	CAOG11000205186		
335	CAOG11000204511		
336 337	CAOG11000214062 CAOG11000215299		
338	CAOG11000213299 CAOG11000214107		
339	CAOG11000214107		
340	CAOG11000301684		
341	CAOG11000193154		
342	CAOG11000301685		
343	CAOG11000193164		
344 345	CAOG11000301686		
345 346	CAOG11000193058 CAOG11000193171		
347	CAOG11000193171		
348	CAOG11000100216		
349	CAOG11000205253		
350	CAOG11000214096		
351	CAOG11000193155		
352	CAOG11000193109		
353	CAOG11000204490		
354 355	CAOG11000201099 CAOG11000201101		
356	CAOG11000201101 CAOG11000201102		
357	CAOG11000201102		
358	CAOG11000204489		

STATE OIL/GAS WELL INFORMATION

MAP	WELL
ID	<u>ID</u>
359	CAOG11000205250
360	CAOG11000205061
361	CAOG11000204706
362	CAOG11000215412
363	CAOG11000214580
364	CAOG11000214036

PUBLIC WATER SUPPLY SYSTEM INFORMATION

Map ID:

PWS ID: CA1910005

PWS Name: LOS ANGELES CO WW DIST 38-LAKE L.A.

ALHAMBRA, CA 91803

PWS currently has or had major violation(s) or enforcement:

Map ID: 2

PWS ID: CA2210927

PWS Name: WHISPERING PINES RECOVERY CENTER

LOS ANGELES, CA 90053

PWS currently has or had major violation(s) or enforcement:

USGS TOPOGRAPHIC MAP(S)

34118-A2 LOS ANGELES, CA 34118-A3 HOLLYWOOD, CA

AREA RADON INFORMATION

Federal EPA Radon Zone for LOS ANGELES County: 2

Note: Zone 1 indoor average level > 4 pCi/L.

: Zone 2 indoor average level >= 2 pCi/L and <= 4 pCi/L.

: Zone 3 indoor average level < 2 pCi/L.

Federal Area Radon Information for LOS ANGELES COUNTY, CA

Number of sites tested: 63

Area	Average Activity	% <4 pCi/L	% 4-20 pCi/L	% >20 pCi/L
Living Area - 1st Floor Living Area - 2nd Floor	0.711 pCi/L Not Reported	98% Not Reported	2% Not Reported	0% Not Reported
Basement	0.933 pCi/L	100%	0%	0%

Water Well Information:

Map ID: 3

Org. Identifier: USGS-CA Site ID: USGS40000139829

Formal name: USGS California Water Science Center

Monloc Identifier: USGS-340106118134803 Monloc name: 002S013W03P004

Monloc type: Well

Monloc desc: Not Reported

Not Reported Not Reported Huc code: Drainagearea value: Drainagearea Units: Not Reported Contrib drainagearea: Not Reported Contrib drainagearea units: Not Reported 34.0184917 Latitude: Longitude: -118.2302722 Sourcemap scale: 24000 Horiz Acc measure: Horiz Acc measure units: seconds

Horiz Collection method: Global positioning system (GPS), uncorrected

Horiz coord refsys: NAD83 Vert measure val: 220 Vert measure units: feet Vertacc measure val: 5

Vert accmeasure units: feet

Vertcollection method: Interpolated from topographic map

Vert coord refsys: NGVD29 Countrycode:

Aguifername: California Coastal Basin aguifers

Formation type: Not Reported

Aquifer type: Not Reported
Construction date: 20080325

Construction date: 20080325 Welldepth: 525 Welldepth units: ft Wellholedepth: 1400

Wellholedepth units: ft

Ground-water levels, Number of Measurements: 0

Map ID: 3

Org. Identifier: USGS-CA Site ID: USGS40000139831

Formal name: USGS California Water Science Center

Monloc Identifier: USGS-340106118134805 Monloc name: 002S013W03P006

Monloc type: Well

Monloc desc: Not Reported

Huc code: Not Reported Drainagearea value: Not Reported Drainagearea Units: Not Reported Contrib drainagearea: Not Reported Contrib drainagearea units: Not Reported 34.0184917 Latitude: Longitude: -118.2302722 Sourcemap scale: 24000 Horiz Acc measure: Horiz Acc measure units: seconds

Horiz Collection method: Global positioning system (GPS), uncorrected

Horiz coord refsys: NAD83 Vert measure val: 220 Vert measure units: 5

Vert accmeasure units: feet

Vertcollection method: Interpolated from topographic map

Vert coord refsys: NGVD29 Countrycode: US

Aquifername: California Coastal Basin aquifers

Formation type: Not Reported

US

Aquifer type: Not Reported

Construction date: 20080325 Welldepth: 265
Welldepth units: ft Wellholedepth: 1400

Wellholedepth units: ft

Ground-water levels, Number of Measurements: 0

Map ID: 3

Org. Identifier: USGS-CA Site ID: USGS40000139832

Formal name: USGS California Water Science Center

Monloc Identifier: USGS-340106118134806

Monloc name: 002S013W03P007

Monloc type: Well

Monloc desc: Not Reported

Not Reported Huc code: Drainagearea value: Not Reported Not Reported Contrib drainagearea: Drainagearea Units: Not Reported Contrib drainagearea units: Not Reported Latitude: 34.0184917 -118.2302722 24000 Longitude: Sourcemap scale: Horiz Acc measure: Horiz Acc measure units: seconds

Horiz Collection method: Global positioning system (GPS), uncorrected

Horiz coord refsys: NAD83 Vert measure val: 220
Vert measure units: feet Vertacc measure val: 5

Vert accmeasure units: feet

Vertcollection method: Interpolated from topographic map

Vert coord refsys: NGVD29 Countrycode:

Aquifername: California Coastal Basin aquifers

Formation type: Not Reported Aquifer type: Not Reported

Construction date: 20080325 Welldepth: 155 Welldepth units: ft Wellholedepth: 1400

Wellholedepth units: ft

Ground-water levels, Number of Measurements: 0

Map ID: 3

Org. Identifier: USGS-CA Site ID: USGS40000139827

Formal name: USGS California Water Science Center

Monloc Identifier: USGS-340106118134801 Monloc name: 002S013W03P002

Monloc type: Well

Monloc desc: Not Reported

Not Reported Huc code: Drainagearea value: Not Reported Drainagearea Units: Not Reported Contrib drainagearea: Not Reported Contrib drainagearea units: Not Reported Latitude: 34.0184917 Longitude: -118.2302722 Sourcemap scale: 24000 Horiz Acc measure: .1 Horiz Acc measure units: seconds

Horiz Collection method: Global positioning system (GPS), uncorrected

Horiz coord refsys: NAD83 Vert measure val: 220 Vert measure units: feet Vertacc measure val: 5

Vert accmeasure units: feet

Vertcollection method: Interpolated from topographic map

Vert coord refsys: NGVD29 Countrycode: US

Aquifername: California Coastal Basin aquifers

Formation type: Not Reported

US

Aquifer type: Not Reported

Construction date: 20080325 Welldepth: 1370 Welldepth units: ft Wellholedepth: 1400

Wellholedepth units: ft

Ground-water levels, Number of Measurements: 0

Map ID: 3

Org. Identifier: USGS-CA Site ID: USGS40000139828

Formal name: USGS California Water Science Center

Monloc Identifier: USGS-340106118134802

Monloc name: 002S013W03P003

Monloc type: Well

Monloc desc: Not Reported

Not Reported Huc code: Drainagearea value: Not Reported Not Reported Contrib drainagearea: Drainagearea Units: Not Reported Contrib drainagearea units: Not Reported Latitude: 34.0184917 -118.2302722 24000 Longitude: Sourcemap scale: Horiz Acc measure: Horiz Acc measure units: seconds

Horiz Collection method: Global positioning system (GPS), uncorrected

Horiz coord refsys: NAD83 Vert measure val: 220
Vert measure units: feet Vertacc measure val: 5

Vert accmeasure units: feet

Vertcollection method: Interpolated from topographic map

Vert coord refsys: NGVD29 Countrycode: US

Aquifername: California Coastal Basin aquifers

Formation type: Not Reported Aquifer type: Not Reported

Construction date: 20080325 Welldepth: 730 Welldepth units: ft Wellholedepth: 1400

Wellholedepth units: ft

Ground-water levels, Number of Measurements: 0

Map ID: 3

Org. Identifier: USGS-CA Site ID: USGS40000139830

Formal name: USGS California Water Science Center

Monloc Identifier: USGS-340106118134804

Monloc name: 002S013W03P005

Monloc type: Well

Monloc desc: Not Reported

Not Reported Huc code: Drainagearea value: Not Reported Drainagearea Units: Not Reported Contrib drainagearea: Not Reported Contrib drainagearea units: Not Reported Latitude: 34.0184917 Longitude: -118.2302722 Sourcemap scale: 24000 Horiz Acc measure: .1 Horiz Acc measure units: seconds

Horiz Collection method: Global positioning system (GPS), uncorrected

Horiz coord refsys: NAD83 Vert measure val: 220 Vert measure units: feet Vertacc measure val: 5

Vert accmeasure units: feet

Vertcollection method: Interpolated from topographic map

Vert coord refsys: NGVD29 Countrycode: US

Aquifername: California Coastal Basin aquifers

Formation type: Not Reported

Aquifer type: Not Reported

Construction date: 20080325 Welldepth: 430 Welldepth units: ft Wellholedepth: 1400

Wellholedepth units: ft

Ground-water levels, Number of Measurements: 0

Map ID: 4

Org. Identifier: USGS-CA Site ID: USGS40000139779

Formal name: USGS California Water Science Center

Monloc Identifier: USGS-340044118131101
Monloc name: 002S013W11E004S

Monloc type: Well

Monloc desc: Not Reported

Not Reported Drainagearea value: Not Reported Huc code: Contrib drainagearea: Not Reported Not Reported Drainagearea Units: Contrib drainagearea units: Not Reported 34.0122222 Latitude: Longitude: -118.2197222 Sourcemap scale: 24000 Horiz Acc measure: Horiz Acc measure units: seconds

Horiz Collection method: Global positioning system (GPS), uncorrected

Horiz coord refsys: NAD83 Vert measure val: 203.75 Vert measure units: feet Vertacc measure val: 5

Vert accmeasure units: feet
Vertcollection method: Reported

Vert coord refsys: NGVD29 Countrycode: US

Aquifername: California Coastal Basin aquifers

Formation type: Not Reported Aquifer type: Not Reported

Construction date: 19620323 Welldepth: 1302

Welldepth units: ft Wellholedepth: Not Reported

Wellholedepth units: Not Reported

Ground-water levels, Number of Measurements: 0

Oil/Gas Well Information:

Map ID: 1 District nun: 03700510 1 Api number: Blm well: Ν Redrill can: Not Reported Dryhole: Υ Well status:

Operator name: Chevron U.S.A. Inc.

County name: Los Angeles Fieldname: Any Field Any Area 22 Area name: Section: 13W Township: 01S Range:

Base meridian: SB Elevation: Not Reported

Locationde: Not Reported Gissourcec: hud

Comments: Not Reported

Ν

Wellnumber: So. Pacific Core Hole Leasename: 1 Epawell: Ν Hydraulica: Ν

Confidenti: Ν Spuddate: Not Reported

0 Welldeptha: Redrillfoo: 0

Abandonedd: Not Reported Completion: Not Reported

Directiona: Unknown Gissymbol: PDH Site id: CAOG11000200866

Map ID: 2 District nun: 1 03716588 Api number:

Redrill can:

Blm well: Not Reported Dryhole: Υ Well status:

Operator name: Ventura Oil Co.

Any Field County name: Los Angeles Fieldname: Any Area Section: 22 Area name: 01S Range: 13W Township:

Base meridian: SB Elevation: Not Reported Locationde: Not Reported

Gissourcec: hud Not Reported Comments:

Freight Depot Wellnumber: Leasename:

Epawell: Ν Hydraulica: Confidenti: Ν Spuddate: Not Reported

Welldeptha: 0

Redrillfoo: Abandonedd: Not Reported Completion: Not Reported

Directiona: Unknown Gissymbol: PDH CAOG11000211747 Site id:

Map ID: 3 District nun: 1 Api number: Blm well: Ν Redrill can:

Dryhole: Ν Well status:

Operator name: Trio Petroleum Inc.

County name: Los Angeles Fieldname: Any Field Any Area Area name: Section: 21 Township: 01S Range: 13W Not Reported

SB Elevation: Base meridian:

Not Reported Locationde: Gissourcec:

hud Comments: Not Reported

Leasename: Stadium Way Core Hole Wellnumber:

Epawell: Ν Hydraulica: Ν

Confidenti: Ν Spuddate: Not Reported

Welldeptha: 0 Redrillfoo:

Gissourcec:

Not Reported Completion: Not Reported Abandonedd:

Gissymbol: **POG** Directiona: Unknown

Site id: CAOG11000215130

hud

Map ID: 4 03725946 District nun: 1 Api number: Ν Redrill can: Not Reported Blm well:

Dryhole: N Well status:

Nate Bray (G. N.) Operator name: County name: Los Angeles Fieldname: Los Angeles City

Area name: Any Area Section: 22 01S 13W Township: Range:

Base meridian: Not Reported SB Elevation:

Locationde: Not Reported

Not Reported Comments:

Not Reported Wellnumber: Leasename: 2 Epawell: Ν Hydraulica: Ν

Confidenti: Ν Spuddate: Not Reported Welldeptha: 0

Redrillfoo: 0 Abandonedd: Not Reported Completion:

Not Reported AOG Directiona: Unknown Gissymbol:

Site id: CAOG11000216111

Map ID: 5 District nun: 03725916 1 Api number: Blm well: Ν Redrill can: Not Reported

Dryhole: Ν Well status: Operator name: Mericos Oil Co.

County name: Los Angeles Fieldname: Los Angeles City

Any Area Area name: Section: 22 01S Township: Range: 13W

Base meridian: Elevation: Not Reported

Not Reported Locationde: Gissourcec: hud

03723575

Not Reported

Comments: Not Reported

Leasename: Not Reported Wellnumber: 2 Epawell: Ν Hydraulica: Ν

Confidenti: Ν Spuddate: Not Reported

0 Welldeptha: Redrillfoo: 0

Not Reported Abandonedd: Completion: Not Reported

Directiona: Unknown Gissymbol: AOG

CAOG11000216081 Site id:

Map ID: 6

hud

District nun: 03725947 1 Api number: Blm well: Ν Redrill can: Not Reported

Dryhole: Well status: В Ν

Operator name: Nettleton & Kellerman

County name: Los Angeles Fieldname: Los Angeles City

Area name: Any Area Section: Township: 01S Range: 13W

Base meridian: SB Elevation: Not Reported

Locationde: Not Reported

Comments: Not Reported

Leasename: Curtis Wellnumber: Hydraulica: Epawell: Ν Ν

Confidenti: Ν Spuddate: Not Reported

Welldeptha: 0 Redrillfoo: 0

Gissourcec:

Comments:

Abandonedd: Not Reported Completion: Not Reported

Unknown AOG Directiona: Gissymbol:

CAOG11000216112 Site id:

Map ID: 7

Not Reported

District nun: 1 Api number: 03719112 Blm well: Ν Redrill can: Not Reported

Dryhole: Well status: Ν C. C. Harris Oil Co. Operator name:

County name: Los Angeles Fieldname: Los Angeles City

Area name: Any Area Section: 13W Township: 01S Range:

Base meridian: SB Elevation: Not Reported

Locationde: Not Reported

Gissourcec: hud

Not Reported Wellnumber: 24 Leasename: Epawell: Ν Hydraulica:

Confidenti: Ν Spuddate: Not Reported Welldeptha: 0

Redrillfoo: Abandonedd: Not Reported Completion: Not Reported

Directiona: Unknown Gissymbol: **POG** Site id: CAOG11000213862

Map ID: 8 District nun: 1

Blm well: Ν Dryhole: Ν

Operator name: Nate Bray (G. N.)

County name: Los Angeles Any Area Area name: Township: 01S

SB Base meridian:

Not Reported Locationde:

Gissourcec: hud

Comments: Not Reported Leasename: Not Reported

Epawell: Ν Confidenti: Ν

Welldeptha: 0 Redrillfoo:

Not Reported Abandonedd: Directiona: Unknown

Site id: CAOG11000216110 Api number: Redrill can:

Not Reported Well status:

Fieldname: Los Angeles City

03725945

Section: 22 Range: 13W

Elevation: Not Reported

Wellnumber: Hydraulica: Ν

Spuddate: Not Reported

Completion: Not Reported

Gissymbol: AOG

Map ID: 9 District nun: 1

Ν Blm well: Dryhole: N

C. C. Harris Oil Co. Operator name:

County name: Los Angeles

Area name: Any Area Section: 01S Township: Range:

Base meridian: SB

Locationde: Not Reported

Gissourcec: hud

Not Reported Comments: Not Reported Wellnumber: Leasename: Epawell: Ν Hydraulica:

Confidenti: Ν Welldeptha: 0

Redrillfoo: 0

Abandonedd: Not Reported Directiona: Unknown

Site id: CAOG11000213861 Api number: 03719111 Redrill can: Not Reported

Well status:

Fieldname: Los Angeles City

22 13W

Not Reported Elevation:

> 23 Ν

> > Not Reported

Spuddate: Not Reported

Completion: Not Reported

POG Gissymbol:

Map ID: 10 District nun: 1

Blm well: Ν Dryhole: Ν

Operator name: Kenneth & Katherine Manley

County name: Los Angeles Any Area Area name: 01S Township: Base meridian:

Not Reported Locationde:

Gissourcec: hud

03718977 Api number:

Well status:

Redrill can:

Fieldname: Los Angeles City

Section: 22 Range: 13W

Elevation: Not Reported

Not Reported Comments: Leasename:

Ed Wong Wellnumber: 3 Epawell: Ν Hydraulica: Ν

Confidenti: Ν Spuddate: Not Reported

0 Welldeptha: Redrillfoo: 0

Not Reported Abandonedd: Completion: Not Reported

Directiona: Unknown Gissymbol: POG

Site id: CAOG11000213784

Map ID: 11

District nun: 03719104 Api number: 1 Blm well: Ν Redrill can: Not Reported

Dryhole: Well status: Ν

Operator name: C. C. Harris Oil Co. County name: Los Angeles Fieldname: Los Angeles City

Area name: Any Area Section: Township: 01S Range: 13W

Base meridian: SB Elevation: Not Reported

Locationde: Not Reported Gissourcec: hud

Comments: Not Reported

15 Leasename: Not Reported Wellnumber: Hydraulica: Epawell: Ν Ν

Confidenti: Ν Spuddate: Not Reported

Welldeptha: 0 Redrillfoo: 0

Abandonedd: Not Reported Completion: Not Reported

POG Directiona: Unknown Gissymbol:

CAOG11000213854 Site id:

hud

Map ID: 12

Gissourcec:

District nun: 1 Api number: 03719110 Not Reported Blm well: Ν Redrill can:

Dryhole: Well status: Ν C. C. Harris Oil Co. Operator name:

County name: Los Angeles Fieldname: Los Angeles City

Area name: Any Area Section: Township: 01S Range: 13W

SB Elevation: Not Reported Base meridian:

Locationde: Not Reported

Not Reported Comments: Not Reported Wellnumber:

22 Leasename: Epawell: Ν Hydraulica:

Confidenti: Ν Spuddate: Not Reported Welldeptha: 0

Redrillfoo: Abandonedd: Not Reported Completion: Not Reported

Directiona: Unknown Gissymbol: **POG** Site id: CAOG11000213860

Map ID: 13 District nun: 1

Blm well: Ν

Dryhole: Ν Operator name: Nettleton & Kellerman

County name: Los Angeles

Area name: Any Area Township: 01S

SB Base meridian:

Not Reported Locationde:

Gissourcec: hud Comments:

Not Reported Leasename: Curtis

Epawell: Ν Confidenti: Ν

Welldeptha: 0 Redrillfoo:

Not Reported Abandonedd: Directiona: Unknown

Site id: CAOG11000216113 Elevation:

Api number:

Redrill can:

Well status:

Fieldname:

Section:

Range:

Wellnumber: 2 Hydraulica: Ν

Spuddate: Not Reported

03725948

22

13W

Not Reported

Los Angeles City

Not Reported

03719086

Not Reported

Completion: Not Reported

Gissymbol: AOG

Map ID: 14 District nun:

Ν Blm well: Dryhole: N

Nate Bray (G. N.) Operator name:

County name: Los Angeles

Area name: Any Area 01S Township:

Base meridian: SB

Locationde: Not Reported

Gissourcec: hud

Not Reported Comments: Not Reported Leasename: Epawell: Ν

Confidenti: Ν Welldeptha: 0

Redrillfoo: 0

Abandonedd: Not Reported Directiona: Unknown

Site id: CAOG11000213836 Api number:

Redrill can: Well status:

Fieldname:

Los Angeles City Section: 22

13W Range:

Not Reported Elevation:

Wellnumber: 11 Hydraulica: Ν

Not Reported Spuddate:

Completion: Not Reported

POG Gissymbol:

Map ID: 15 District nun: 1

Blm well: Ν Dryhole: Ν

Operator name: Kenneth & Katherine Manley

County name: Los Angeles Any Area Area name: 01S Township: Base meridian:

Not Reported Locationde:

Gissourcec: hud Api number: Redrill can:

Not Reported Well status:

Fieldname: Los Angeles City Section: 22 Range: 13W

Elevation: Not Reported

03718976

Not Reported Comments:

Leasename: Ed Wong Wellnumber: Epawell: Ν Hydraulica: Ν

Confidenti: Ν Spuddate: Not Reported

0 Welldeptha: Redrillfoo: 0

Not Reported Abandonedd: Completion: Not Reported

Directiona: Unknown Gissymbol: POG

Site id: CAOG11000213783

Map ID: 16

District nun: 03719088 1 Api number: Blm well: Ν Redrill can: Not Reported

Dryhole: Well status: Ν

Operator name: Nate Bray (G. N.) County name: Los Angeles Fieldname: Los Angeles City

Area name: Any Area Section: Township: 01S Range: 13W

Base meridian: SB Elevation: Not Reported

Locationde: Not Reported Gissourcec: hud

Comments: Not Reported

13 Leasename: Not Reported Wellnumber: Ν

Hydraulica: Epawell: Ν Confidenti: Ν Spuddate: Not Reported

Welldeptha: 0 Redrillfoo: 0

Abandonedd: Not Reported Completion: Not Reported

POG Directiona: Unknown Gissymbol:

CAOG11000213838 Site id:

Map ID: 17

District nun: 1 Api number: 03719159 Blm well: Ν Redrill can: Not Reported

Dryhole: Well status: Ν C. C. Harris Oil Co. Operator name:

County name: Los Angeles Fieldname: Los Angeles City

Area name: Any Area Section: Township: 01S Range: 13W

SB Elevation: Not Reported Base meridian:

Locationde: Not Reported Gissourcec: hud

Not Reported Comments:

Not Reported Wellnumber: Leasename: 121 Epawell: Ν Hydraulica:

Confidenti: Ν Spuddate: Not Reported Welldeptha: 0

Redrillfoo: Abandonedd: Not Reported Completion: Not Reported

Directiona: Unknown Gissymbol: **POG** Site id: CAOG11000213909

Map ID: 18 District nun: 1

Blm well: Ν

Dryhole: Bill Nye Oil Co. Operator name:

County name: Los Angeles Any Area Area name: Township: 01S

SB Base meridian:

Not Reported Locationde: Gissourcec: hud

Comments: Not Reported

Leasename: Not Reported Epawell: Ν

Confidenti: Ν Welldeptha: 0 Redrillfoo:

Not Reported Abandonedd: Directiona: Unknown

Site id: CAOG11000216114 Elevation:

Api number:

Redrill can:

Well status:

Fieldname:

Section:

Range:

Wellnumber: 5 Hydraulica: Ν

Spuddate: Not Reported

03725949

22

13W Not Reported

03723882

Not Reported

Los Angeles City

Completion: Not Reported

Gissymbol: AOG

Map ID: 19

District nun: 1 Ν Blm well: Dryhole: N

Operator name: Kenneth & Katherine Manley

County name: Los Angeles Area name: Any Area 01S Township:

Base meridian: SB

Locationde: Not Reported

Gissourcec: hud

Not Reported Comments: Ed Wong Leasename: Epawell: Ν

Confidenti: Ν Welldeptha: 0

Redrillfoo: 0 Abandonedd:

Not Reported Directiona: Unknown

Api number: Redrill can:

Not Reported Well status:

Fieldname: Los Angeles City Section: 22 13W Range:

Not Reported Elevation:

Wellnumber: 2 Hydraulica: Ν

Not Reported Spuddate:

Completion: Not Reported POG Gissymbol:

Site id: CAOG11000215178

Map ID: 20 District nun: 1

Ν Blm well: Dryhole: Ν

Operator name: C. C. Harris Oil Co.

County name: Los Angeles Any Area Area name:

01S Township: Base meridian:

Not Reported Locationde:

Gissourcec: hud

03719124 Api number: Redrill can: Not Reported

Well status:

Fieldname: Los Angeles City Section: 22 Range: 13W

Elevation: Not Reported

Comments: Not Reported

Leasename:Not ReportedWellnumber:36Epawell:NHydraulica:N

Confidenti: N Spuddate: Not Reported

Welldeptha: 0 Redrillfoo: 0

Abandonedd: Not Reported Completion: Not Reported Directiona: Unknown Gissymbol: POG

Directiona: Unknown Gissym Site id: CAOG11000213874

Map ID: 21

District nun: 1 Api number: 03719105
Blm well: N Redrill can: Not Reported

Dryhole: N Well status: P Operator name: C. C. Harris Oil Co.

County name: Los Angeles Fieldname: Los Angeles City

Area name: Any Area Section: 22
Township: 01S Range: 13W

Base meridian: SB Elevation: Not Reported

Locationde: Not Reported
Gissourcec: hud

Comments: Not Reported
Leasename: Not Reported Wellnumber: 16

Epawell: Not Reported Wellnumber: 16

Hydraulica: N

Confidenti: N Spuddate: Not Reported Welldeptha: 0

Welldeptha: 0
Redrillfoo: 0

Map ID:

Abandonedd: Not Reported Completion: Not Reported

Directiona: Unknown Gissymbol: POG Site id: CAOG11000213855

22

District nun: 1 Api number: 03719087
Blm well: N Redrill can: Not Reported

Dryhole: N Well status: P

Operator name: Nate Bray (G. N.)
County name: Los Angeles Fieldname: Los Angeles City

Area name: Any Area Section: 22
Township: 01S Range: 13W

Base meridian: SB Elevation: Not Reported

Locationde: Not Reported
Gissourcec: hud

Comments: Not Reported
Leasename: Not Reported Wellnumber: 12

Epawell: N Hydraulica: N

Confidenti: N Spuddate: Not Reported

Welldeptha: 0
Redrillfoo: 0

Abandonedd: Not Reported Completion: Not Reported Directiona: Unknown Gissymbol: POG

Directiona: Unknown Gissymbol: POG Site id: CAOG11000213837

Map ID: 23 District nun: 1

Blm well: Ν Dryhole: Ν

Geo. Geigrich

Operator name: County name: Los Angeles Any Area Area name:

Township: 01S SB Base meridian:

Not Reported Locationde:

Gissourcec: hud

Comments: Not Reported Leasename: Not Reported

Epawell: Ν Confidenti: Ν

Welldeptha: 0 Redrillfoo:

Not Reported Abandonedd: Directiona: Unknown

Site id: CAOG11000215811

Api number: Redrill can:

Well status:

Fieldname: Los Angeles City

03725646

03719119

31

Ν

Not Reported

Not Reported

Not Reported

Section: 22 Range: 13W

Elevation: Not Reported

Wellnumber: Hydraulica: Ν

Api number:

Redrill can:

Well status:

Fieldname:

Wellnumber:

Hydraulica:

Spuddate:

Spuddate: Not Reported

Completion: Not Reported

Gissymbol: AOG

Map ID: 24

District nun: Ν Blm well: Dryhole: N

C. C. Harris Oil Co. Operator name:

County name: Los Angeles

Los Angeles City Area name: Any Area Section: 22 01S 13W Township: Range: Not Reported Elevation:

Base meridian: SB

Locationde: Not Reported

Gissourcec: hud

Not Reported Comments: Not Reported Leasename: Epawell: Ν

Confidenti: Ν Welldeptha: 0

Redrillfoo: 0

Abandonedd: Not Reported Completion: Not Reported POG Directiona: Unknown Gissymbol:

Site id: CAOG11000213869

Map ID: 25

District nun: 03725408 1 Api number: Blm well: Ν Redrill can: Not Reported Dryhole: Ν Well status:

Operator name: Union Consolidated Crude Oil Co.

County name: Los Angeles Fieldname: Los Angeles City

Any Area Area name: Section: 21 01S Township: Range: 13W Elevation: Not Reported

Base meridian: Not Reported Locationde:

Gissourcec: hud

Comments: Not Reported

Leasename: Not Reported Wellnumber: Epawell: Ν Hydraulica: Ν

Confidenti: Ν Spuddate: Not Reported

0 Welldeptha: Redrillfoo: 0

Not Reported Abandonedd: Completion: Not Reported

Directiona: Unknown Gissymbol: POG

Site id: CAOG11000215574

Map ID: 26

District nun: 03719096 1 Api number: Blm well: Ν Redrill can: Not Reported

Dryhole: Well status: Ν Operator name: C. C. Harris Oil Co.

County name: Los Angeles Fieldname: Los Angeles City

Area name: Any Area Section: Township: 01S Range: 13W

Base meridian: SB Elevation: Not Reported

Locationde: Not Reported Gissourcec: hud

Comments: Not Reported

7 Leasename: Not Reported Wellnumber: Hydraulica: Epawell: Ν Ν

Confidenti: Ν Spuddate: Not Reported

Welldeptha: 0 Redrillfoo: 0

Abandonedd: Not Reported Completion: Not Reported

Unknown POG Directiona: Gissymbol:

CAOG11000213846 Site id:

Map ID: 27

Gissourcec:

District nun: 1 Api number: 03719166 Blm well: Ν Redrill can: Not Reported

Dryhole: Well status: Ν State of California Operator name:

County name: Los Angeles Fieldname: Los Angeles City

Area name: Any Area Section: 13W Township: 01S Range:

SB Elevation: Not Reported Base meridian:

Locationde: Not Reported

Not Reported Comments:

hud

Gas Well Wellnumber: Leasename: Epawell: Ν Hydraulica:

Confidenti: Ν Spuddate: Not Reported Welldeptha: 0

Redrillfoo: Abandonedd: Not Reported Completion: Not Reported

Directiona: Unknown Gissymbol: **POG** Site id: CAOG11000213916

Map ID: 28 District nun: 1

Blm well: Ν Dryhole: Ν

Operator name: Nate Bray (G. N.)

County name: Los Angeles Any Area Area name: Township: 01S

SB Base meridian:

Not Reported Locationde: Gissourcec: hud

Comments: Not Reported

Leasename: Not Reported Epawell: Ν

Confidenti: Ν Welldeptha: 0 Redrillfoo:

Not Reported Abandonedd: Directiona:

Site id: CAOG11000213840

Unknown

Map ID: 29 District nun:

Ν Blm well: Dryhole: N

C. C. Harris Oil Co. Operator name:

County name: Los Angeles

Area name: Any Area 01S Township:

Base meridian: SB

Locationde: Not Reported

Gissourcec: hud

Not Reported Comments: Not Reported Leasename: Epawell: Ν

Confidenti: Ν Welldeptha: 0

Redrillfoo: 0 Abandonedd:

Not Reported Directiona: Unknown

Site id: CAOG11000213868

Map ID: 30

District nun: 1 Blm well: Ν Dryhole: Ν

Operator name: C. C. Harris Oil Co.

County name: Los Angeles Any Area Area name: 01S Township:

Base meridian: Not Reported Locationde:

Gissourcec: hud Api number: 03719090 Redrill can: Not Reported

Well status:

Fieldname: Los Angeles City

Section: 22 Range: 13W

Elevation: Not Reported

Wellnumber: 15 Hydraulica: Ν

Spuddate:

Not Reported

Completion: Not Reported

Gissymbol: **POG**

Api number:

03719118 Redrill can: Not Reported

Well status:

Fieldname: Los Angeles City

Section: 22 13W Range:

Not Reported Elevation:

Wellnumber: 30 Hydraulica: Ν

Spuddate: Not Reported

Completion: Not Reported

POG Gissymbol:

Api number: Redrill can:

03719109 Not Reported

Well status:

Fieldname: Los Angeles City

Section: 22 Range: 13W

Elevation: Not Reported

Comments: Not Reported

Leasename:Not ReportedWellnumber:21Epawell:NHydraulica:N

Confidenti: N Spuddate: Not Reported

Welldeptha: 0 Redrillfoo: 0

Abandonedd: Not Reported Completion: Not Reported

Directiona: Unknown Gissymbol: POG

Site id: CAOG11000213859

Map ID: 31

District nun: 1 Api number: 03725915
Blm well: N Redrill can: Not Reported

Dryhole: N Well status: B

Operator name: Mericos Oil Co.

County name: Los Angeles Fieldname: Los Angeles City Area name: Section: 22

Township: 01S Range: 13W Base meridian: SB Elevation: Not Reported

Locationde: Not Reported

Gissourcec: hud
Comments: Not Reported

Leasename: Not Reported Wellnumber: 1

Epawell: N Hydraulica: N Confidenti: N Spuddate: Not Reported

Welldeptha: 0
Redrillfoo: 0

Abandonedd: Not Reported Completion: Not Reported

Directiona: Unknown Gissymbol: AOG

Site id: CAOG11000216080

hud

Map ID: 32

Gissourcec:

District nun: 1 Api number: 03719089
Blm well: N Redrill can: Not Reported

Dryhole: N Well status: P
Operator name: Nate Bray (G. N.)

County name: Los Angeles Fieldname: Los Angeles City

Area name: Any Area Section: 22
Township: 01S Range: 13W

Base meridian: SB Elevation: Not Reported

Locationde: Not Reported

Comments: Not Reported

Leasename: Not Reported Wellnumber: 14

Epawell: N Hydraulica: N

Confidenti: N Spuddate: Not Reported

Welldeptha: 0

Redrillfoo: 0
Abandonedd: Not Reported Completion: Not Reported

Directiona: Unknown Gissymbol: POG
Site id: CAOG11000213839

Api number:

Api number:

Redrill can:

Well status:

Fieldname:

Section:

Range:

Elevation:

Well status:

Map ID: 33 District nun: 1

Blm well: Ν Dryhole: Ν

Operator name: C. C. Harris Oil Co.

County name: Los Angeles Any Area Area name: Township: 01S

SB Base meridian:

Not Reported Locationde:

Gissourcec: hud

Comments: Not Reported Leasename: Not Reported Epawell: Ν

Confidenti: Ν Welldeptha: 0

Redrillfoo:

Not Reported Abandonedd: Directiona: Unknown

Site id: CAOG11000213853

Well status:

Redrill can: Not Reported

03719103

03726054

22

Ν

13W

Not Reported

Los Angeles City

Not Reported

Not Reported

Not Reported AOG

Fieldname: Los Angeles City

Section: 22 Range: 13W

Elevation: Not Reported

Wellnumber: 14 Hydraulica: Ν

Spuddate: Not Reported

Completion: Not Reported

Gissymbol: **POG**

Map ID: 34 District nun:

Ν Blm well: Dryhole: N

Rommell Oil Co. Operator name:

County name: Los Angeles

Area name: Any Area 01S Township:

Base meridian: SB

Locationde: Not Reported

Gissourcec: hud

Not Reported Comments: Not Reported Leasename:

Wellnumber: Epawell: Ν Hydraulica: Confidenti: Ν Spuddate:

Welldeptha: 0 0 Redrillfoo:

Abandonedd: Not Reported Completion: Directiona: Unknown Gissymbol:

Site id:

CAOG11000216218

Map ID: 35 District nun: 03719095 1 Api number: Blm well: Ν Redrill can: Not Reported

Dryhole: Ν Operator name: C. C. Harris Oil Co.

County name: Los Angeles Fieldname: Los Angeles City

Any Area Area name: Section: 22 01S Township: Range: 13W Base meridian: Elevation: Not Reported

Not Reported Locationde:

Gissourcec: hud

Comments: Not Reported

Leasename:Not ReportedWellnumber:6Epawell:NHydraulica:N

Confidenti: N Spuddate: Not Reported

Welldeptha: 0
Redrillfoo: 0

Abandonedd: Not Reported Completion: Not Reported

Directiona: Unknown Gissymbol: POG

Site id: CAOG11000213845

Map ID: 36

District nun: 1 Api number: 03719123
Blm well: N Redrill can: Not Reported

Dryhole: N Well status: P
Operator name: C. C. Harris Oil Co.

County name: Los Angeles Fieldname: Los Angeles City

Area name: Any Area Section: 22
Township: 01S Range: 13W

Base meridian: SB Elevation: Not Reported

Locationde: Not Reported Gissourcec: hud

Comments: Not Reported
Leasename: Not Reported Wellnumber:

Leasename:Not ReportedWellnumber:35Epawell:NHydraulica:N

Confidenti: N Spuddate: Not Reported

Welldeptha: 0
Redrillfoo: 0

Abandonedd: Not Reported Completion: Not Reported

Directiona: Unknown Gissymbol: POG

Site id: CAOG11000213873

Map ID: 37

District nun: 1 Api number: 03725572
Blm well: N Redrill can: Not Reported

Dryhole: N Well status: B Operator name: Consolidated Crude Corp.

County name: Los Angeles Fieldname: Los Angeles City

Area name: Any Area Section: 22
Township: 01S Range: 13W

Base meridian: SB Elevation: Not Reported Locationde: Not Reported

Gissourcec: hud
Comments: Not Reported

Leasename: Not Reported Wellnumber: 10
Epawell: N Hydraulica: N

Confidenti: N Spuddate: Not Reported

Welldeptha: 0
Redrillfoo: 0

Abandonedd: Not Reported Completion: Not Reported Directiona: Unknown Gissymbol: AOG

Directiona: Unknown Gissymbol: AOG Site id: CAOG11000215738

Map ID: 38

District nun:1Api number:03725950Blm well:NRedrill can:Not ReportedDryhole:NWell status:B

Operator name: Bill Nye Oil Co.

County name: Los Angeles Fieldname: Los Angeles City

Area name: Any Area Section: 21
Township: 01S Range: 13W

Base meridian: SB Elevation: Not Reported

Locationde: Not Reported

Gissourcec: hud
Comments: Not Reported

Leasename: Not Reported Wellnumber: 5
Epawell: N Hydraulica: N

Confidenti: N Spuddate: Not Reported

Welldeptha: 0
Redrillfoo: 0

Abandonedd: Not Reported Completion: Not Reported

Directiona: Unknown Gissymbol: AOG

Site id: CAOG11000216115

Map ID: 39

District nun: 1 Api number: 03725407

Blm well: N Redrill can: Not Reported

Dryhole: N Well status: P

Dryhole: N Well status: F

Operator name: Union Consolidated Crude Oil Co.

County name: Los Angeles Fieldname: Los Angeles City

Area name:Any AreaSection:21Township:01SRange:13WBase meridian:SBElevation:Not Reported

Locationde: Not Reported

Gissourcec: hud

Comments: Not Reported

Leasename:Not ReportedWellnumber:3Epawell:NHydraulica:N

Confidenti: N Spuddate: Not Reported

Welldeptha: 0 Redrillfoo: 0

Abandonedd: Not Reported Completion: Not Reported Directiona: Unknown Gissymbol: POG

Site id: CAOG11000215573

Site id. CAOG11000213373

Map ID: 40 District nun: 1

District nun: 1 Api number: 03719102

Blm well: N Redrill can: Not Reported

Dryhole: N Well status:

Operator name: C. C. Harris Oil Co.

County name: Los Angeles Fieldname: Los Angeles City

Area name: Any Area Section: 22
Township: 01S Range: 13W

Base meridian: SB Elevation: Not Reported

Locationde: Not Reported

Comments: Not Reported

Leasename: Not Reported Wellnumber: 13 Epawell: Ν Hydraulica: Ν

Confidenti: Not Reported Ν Spuddate:

0 Welldeptha: Redrillfoo: 0

Not Reported Abandonedd: Completion: Not Reported

Directiona: Unknown Gissymbol: POG Site id: CAOG11000213852

Map ID: 41

District nun: 03719114 Api number: 1 Blm well: Ν Redrill can: Not Reported

Dryhole: Well status: Ν Operator name: C. C. Harris Oil Co.

County name: Los Angeles Fieldname: Los Angeles City

Area name: Any Area Section: 22 Township: 01S Range: 13W

Base meridian: SB Elevation: Not Reported

Locationde: Not Reported Gissourcec: hud

Comments: Not Reported

26 Leasename: Not Reported Wellnumber: Epawell: Ν Hydraulica: Ν

Confidenti: Ν Spuddate: Not Reported

Welldeptha: 0 Redrillfoo: 0

Abandonedd: Not Reported Completion: Not Reported

POG Directiona: Unknown Gissymbol:

CAOG11000213864 Site id:

Map ID: 42

Operator name:

Gissourcec:

District nun: 1 Api number: 03725647 Blm well: Redrill can: Not Reported Ν

Dryhole: Well status: Ν В Geo. Geigrich

County name: Los Angeles Fieldname: Los Angeles City

Area name: Any Area Section: Township: 01S Range: 13W

SB Elevation: Not Reported Base meridian:

Locationde: Not Reported

Not Reported Comments: Wellnumber: 2 Leasename: Not Reported

hud

Epawell: Ν Hydraulica: Ν

Confidenti: Ν Spuddate: Not Reported

Welldeptha: 0 Redrillfoo:

Abandonedd: Not Reported Completion: Not Reported Directiona: Unknown Gissymbol: AOG

Site id: CAOG11000215812

Map ID: 43

District nun:1Api number:03726019Blm well:NRedrill can:Not ReportedDryhole:NWell status:B

Operator name: Parker Oil Col

County name: Los Angeles Fieldname: Los Angeles City

Elevation:

Not Reported

Area name: Any Area Section: 21
Township: 01S Range: 13W

Base meridian: SB
Locationde: Not Reported

Gissourcec: hud Comments: Not I

Comments: Not Reported

Leasename: Not Reported Wellnumber: 4
Epawell: N Hydraulica: N

Confidenti: N Spuddate: Not Reported

Welldeptha: 0
Redrillfoo: 0

Abandonedd: Not Reported Completion: Not Reported

Directiona: Unknown Gissymbol: AOG Site id: CAOG11000216184

 Map ID:
 44

 District nun:
 1
 Api number:
 03725403

 Blm well:
 N
 Redrill can:
 Not Reported

Dryhole: N Well status: P

Operator name: Union Consolidated Crude Oil Co.

County name: Los Angeles Fieldname: Los Angeles City

Area name: Any Area Section: 21
Township: 01S Range: 13W

Base meridian: SB Elevation: Not Reported

Locationde: Not Reported Gissourcec: hud

Comments: Not Reported

Leasename: Not Reported Wellnumber: 7
Epawell: N Hydraulica: N

Confidenti: N Spuddate: Not Reported

Welldeptha: 0
Redrillfoo: 0

Abandonedd: Not Reported Completion: Not Reported

Directiona: Unknown Gissymbol: POG

Site id: CAOG11000215569

Map ID: 45

District nun: 1 Api number: 03725406
Blm well: N Redrill can: Not Reported

Dryhole: N Well status: P

Operator name: Union Consolidated Crude Oil Co.

County name: Los Angeles Fieldname: Los Angeles City

Area name: Any Area Section: 21
Township: 01S Range: 13W

Base meridian: SB Elevation: Not Reported

Locationde: Not Reported

Comments: Not Reported Leasename:

Not Reported Wellnumber: 6 Epawell: Ν Hydraulica: Ν

Confidenti: Ν Spuddate: Not Reported

0 Welldeptha: Redrillfoo: 0

Redrillfoo:

Not Reported Abandonedd: Completion: Not Reported

Directiona: Unknown Gissymbol: POG

Site id: CAOG11000215572

Map ID: 46 District nun: 1 Api number:

03725425 Blm well: Ν Redrill can: Not Reported

Dryhole: Well status: В Ν

Operator name: British Calif. Oil Co. County name: Los Angeles Fieldname: Los Angeles City

Area name: Any Area Section: 21

Township: 01S Range: 13W Base meridian: SB Elevation: Not Reported

Locationde: Not Reported

Gissourcec: hud Comments: Not Reported

Leasename: Not Reported Wellnumber: Hydraulica: Ν

Epawell: Ν Confidenti: Ν Spuddate: Not Reported

Welldeptha: 0 Redrillfoo: 0

Abandonedd: Not Reported Completion: Not Reported

AOG Directiona: Unknown Gissymbol:

CAOG11000215591 Site id:

Map ID: 47 District nun: 1 Api number:

03719120 Not Reported Blm well: Redrill can: Ν

Dryhole: Well status: Ν C. C. Harris Oil Co. Operator name:

County name: Los Angeles Fieldname: Los Angeles City

Area name: Any Area Section: Township: 01S Range: 13W

SB Elevation: Not Reported Base meridian:

Locationde: Not Reported Gissourcec: hud

Not Reported Comments: Wellnumber: 32 Leasename: Not Reported

Epawell: Ν Hydraulica:

Confidenti: Ν Spuddate: Not Reported

Welldeptha: 0

Abandonedd: Not Reported Completion: Not Reported

Directiona: Unknown Gissymbol: **POG** Site id: CAOG11000213870

Map ID: 48

District nun: 1 Api number: 03725574

Blm well: N Redrill can: Not Reported

Dryhole: N Well status: B

Operator name: Consolidated Crude Corp.

County name: Los Angeles Fieldname: Los Angeles City

Area name: Any Area Section: 22
Township: 01S Range: 13W

Base meridian: SB Elevation: Not Reported

Locationde: Not Reported Gissourcec: hud

Comments: Not Reported

Leasename:Not ReportedWellnumber:7Epawell:NHydraulica:N

Confidenti: N Spuddate: Not Reported

Welldeptha: 0
Redrillfoo: 0

Abandonedd: Not Reported Completion: Not Reported

Directiona: Unknown Gissymbol: AOG Site id: CAOG11000215740

 Map ID:
 49

 District nun:
 1
 Api number:
 03726016

 Blm well:
 N
 Redrill can:
 Not Reported

 Dryhole:
 N
 Well status:
 B

Operator name: Parker Oil Col

County name: Los Angeles Fieldname: Los Angeles City

Area name: Any Area Section: 21
Township: 01S Range: 13W

Base meridian: SB Elevation: Not Reported

Locationde: Not Reported Gissourcec: hud

Comments: Not Reported

Leasename: Not Reported Wellnumber: 3
Epawell: N Hydraulica: N

Confidenti: N Spuddate: Not Reported

Welldeptha: 0
Redrillfoo: 0

Abandonedd: Not Reported Completion: Not Reported Directiona: Unknown Gissymbol: AOG

Site id: CAOG11000216181

Site id. CAOGT1000210101

Map ID: 50

District nun: 1 Api number: 03725402
Blm well: N Redrill can: Not Reported

Dryhole: N Well status: P

Operator name: Union Consolidated Crude Oil Co.

County name: Los Angeles Fieldname: Los Angeles City

Area name: Any Area Section: 21
Township: 01S Range: 13W

Base meridian: SB Elevation: Not Reported

Locationde: Not Reported

Spuddate:

Comments: Not Reported

Leasename: Not Reported Wellnumber: 1A Epawell: Ν Hydraulica: Ν Not Reported

Confidenti: Ν 0 Welldeptha: Redrillfoo: 0

Not Reported Abandonedd: Completion: Not Reported Directiona: Unknown Gissymbol: POG

Site id: CAOG11000215568

Map ID: 51

District nun: 03725570 Api number: 1 Blm well: Ν Redrill can: Not Reported

Dryhole: Well status: В Ν

Operator name: Consolidated Crude Corp.

County name: Los Angeles Fieldname: Los Angeles City Area name: Any Area Section:

Township: 01S Range: 13W

Base meridian: SB Elevation: Not Reported

Locationde: Not Reported Gissourcec: hud

Comments: Not Reported

Leasename: Not Reported Wellnumber: 4 Epawell: Ν Hydraulica: Ν

Confidenti: Ν Spuddate: Not Reported

Welldeptha: 0 Redrillfoo: 0

Abandonedd: Not Reported Completion: Not Reported

AOG Directiona: Unknown Gissymbol: CAOG11000215736 Site id:

Map ID: 52 District nun: 1 Api number: 03725573 Blm well: Ν Redrill can: Not Reported

Dryhole: Ν Well status: В

Consolidated Crude Corp. Operator name:

County name: Los Angeles Fieldname: Los Angeles City Area name: Any Area Section: Township: 01S Range: 13W

SB Elevation: Not Reported Base meridian:

Locationde: Not Reported Gissourcec: hud

Not Reported Comments: Wellnumber: Leasename: Not Reported 3

Epawell: Ν Hydraulica: Ν

Confidenti: Ν Spuddate: Not Reported Welldeptha: 0

Redrillfoo: Abandonedd: Not Reported Completion: Not Reported

Directiona: Unknown Gissymbol: AOG Site id: CAOG11000215739

Map ID: 53 District nun: 1

Blm well: N Dryhole: N

Operator name: Parker Oil Col

County name: Los Angeles
Area name: Any Area
Township: 01S
Base meridian: SB

Base meridian: SB
Locationde: Not Reported

Gissourcec: hud

Comments: Not Reported Leasename: Not Reported

Epawell: N
Confidenti: N
Welldenthe: 0

Welldeptha: 0 Redrillfoo: 0

Abandonedd: Not Reported Directiona: Unknown

Site id: CAOG11000216180

Api number:

Redrill can: Not Reported Well status: B

03726015

Fieldname: Los Angeles City

Section: 21 Range: 13W

Elevation: Not Reported

Wellnumber: 2 Hydraulica: N

Spuddate: Not Reported

Completion: Not Reported

Gissymbol: AOG

Map ID: 54 District nun: 1

Blm well: N
Dryhole: N

Operator name: C. C. Harris Oil Co.

County name: Los Angeles

Area name: Any Area Section: Township: 01S Range:

Base meridian: SB

Locationde: Not Reported

Gissourcec: hud

Comments: Not Reported
Leasename: Not Reported
Epawell: N

Confidenti: N Welldeptha: 0

Welldeptha: 0 Redrillfoo: 0

Abandonedd: Not Reported Completion: Directiona: Unknown Gissymbol:

Site id: CAOG11000213858

Api number:

Wellnumber:

Hydraulica:

Redrill can: Not Reported Well status: P

on otatuo.

Fieldname: Los Angeles City

Section: 22 Range: 13W

Elevation: Not Reported

19 N

03725571

Not Reported

03719108

Spuddate: Not Reported

npletion: Not Reported

issymbol: POG

Map ID: 55

District nun: 1 Api number:
Blm well: N Redrill can:
Dryhole: N Well status:

Operator name: Consolidated Crude Corp.

County name: Los Angeles Fieldname: Los Angeles City

Area name:Any AreaSection:22Township:01SRange:13WBase meridian:SBElevation:Not Reported

Base meridian: SB
Locationde: Not Reported

Gissourcec: hud

TC4614905.5w Page 26 of 155

Comments: Not Reported

Leasename: Not Reported Wellnumber: 2 Epawell: Ν Hydraulica: Ν

Confidenti: Ν Spuddate: Not Reported

0 Welldeptha: Redrillfoo: 0

Not Reported Abandonedd: Completion: Not Reported

Directiona: Unknown Gissymbol: AOG

Site id: CAOG11000215737

Map ID: 56

District nun: 03726136 1 Api number: Blm well: Ν Redrill can: Not Reported

Dryhole: Well status: В Ν

Operator name: Union Consolidated Crude Oil Co.

County name: Los Angeles Fieldname: Los Angeles City

Area name: Any Area Section: Township: 01S Range: 13W

Base meridian: SB Elevation: Not Reported

Locationde: Not Reported

Gissourcec: hud

Comments: Not Reported

9 Leasename: Not Reported Wellnumber: Ν Epawell: Ν Hydraulica:

Confidenti: Ν Spuddate: Not Reported

Welldeptha: 0 Redrillfoo: 0

Abandonedd: Not Reported Completion: Not Reported

AOG Directiona: Unknown Gissymbol:

CAOG11000216300 Site id:

Map ID: 57

District nun: 1 Api number: 03725478 Blm well: Ν Redrill can: Not Reported

Dryhole: Well status: В Ν C. C. Harris Oil Co. Operator name:

County name: Los Angeles Fieldname: Los Angeles City

Area name: Any Area Section: 13W Township: 01S Range:

SB Elevation: Not Reported Base meridian:

Locationde: Not Reported Gissourcec: hud

Not Reported Comments:

Wellnumber: 57 Leasename: Not Reported Epawell: Ν Hydraulica:

Confidenti: Ν Spuddate: Not Reported

Welldeptha: 0 Redrillfoo:

Abandonedd: Not Reported Completion: Not Reported

Directiona: Unknown Gissymbol: AOG

Site id: CAOG11000215644

Map ID: 58

District nun: 1 Api number: 03725404 Blm well: Ν Redrill can: Not Reported Dryhole: Ν Well status:

Operator name: Union Consolidated Crude Oil Co.

County name: Los Angeles Fieldname: Los Angeles City

Area name: Any Area Section: 21 Township: 01S Range: 13W

SB Elevation: Not Reported Base meridian:

Not Reported Locationde: Gissourcec:

hud Comments: Not Reported

Leasename: Not Reported Wellnumber: 2 Epawell: Ν Hydraulica: Ν

Confidenti: Ν Spuddate: Not Reported

Welldeptha: 0 Redrillfoo:

Not Reported Completion: Not Reported Abandonedd:

Gissymbol: **POG** Directiona: Unknown

Site id: CAOG11000215570

Map ID: 59

District nun: Api number: 03719117 Ν Redrill can: Blm well: Not Reported Dryhole: N Well status:

C. C. Harris Oil Co. Operator name:

County name: Los Angeles Fieldname: Los Angeles City

Area name: Any Area Section: 22 01S 13W Township: Range:

Base meridian: Not Reported SB Elevation:

Locationde: Not Reported Gissourcec: hud

Not Reported Comments:

Not Reported Wellnumber: 29 Leasename: Epawell: Ν Hydraulica: Ν

Confidenti: Ν Spuddate: Not Reported

Welldeptha: 0 Redrillfoo: 0

Abandonedd: Not Reported Not Reported Completion: POG

Directiona: Unknown Gissymbol:

Site id: CAOG11000213867

Map ID: 60

District nun: 03725575 1 Api number: Blm well: Ν Redrill can: Not Reported

Dryhole: Ν Well status:

Operator name: Consolidated Crude Corp.

County name: Los Angeles Fieldname: Los Angeles City

Any Area Area name: Section: 22 01S Township: Range: 13W

Base meridian: Elevation: Not Reported

Not Reported Locationde:

Comments: Not Reported

Leasename:Not ReportedWellnumber:6Epawell:NHydraulica:N

Confidenti: N Spuddate: Not Reported

Welldeptha: 0 Redrillfoo: 0

Abandonedd: Not Reported Completion: Not Reported

Directiona: Unknown Gissymbol: AOG

Site id: CAOG11000215741

Map ID: 61

District nun: 1 Api number: 03719129
Blm well: N Redrill can: Not Reported

Dryhole: N Well status: P

Operator name: C. C. Harris Oil Co.

County name: Los Angeles Fieldname: Los Angeles City

Area name: Any Area Section: 22 Township: 01S Range: 13W

Base meridian: SB Elevation: Not Reported

Locationde: Not Reported Gissourcec: hud

Comments: Not Reported

Leasename: Not Reported Wellnumber: 42

Epawell: N Hydraulica: N Confidenti: N Spuddate: Not Reported

Welldeptha: 0
Redrillfoo: 0

Abandonedd: Not Reported Completion: Not Reported

Directiona: Unknown Gissymbol: POG

Site id: CAOG11000213879

Map ID: 62

District nun: 1 Api number: 03725405
Blm well: N Redrill can: Not Reported

Dryhole: N Well status: P

Operator name: Union Consolidated Crude Oil Co.

County name: Los Angeles Fieldname: Los Angeles City

Area name: Any Area Section: 21
Township: 01S Range: 13W

Base meridian: SB Elevation: Not Reported

Locationde: Not Reported

Gissourcec: hud
Comments: Not Reported

Leasename: Not Reported Wellnumber:

Epawell: N Hydraulica: N

Confidenti: N Spuddate: Not Reported

Welldeptha: 0

Redrillfoo: 0

Abandonedd: Not Reported Completion: Not Reported

Directiona: Unknown Gissymbol: POG

Site id: CAOG11000215571

5

Map ID: 63 District nun: 1

Blm well: Ν Dryhole: Ν

Operator name: C. C. Harris Oil Co.

County name: Los Angeles Area name: Any Area Township: 01S

SB Base meridian:

Not Reported Locationde:

Gissourcec: hud

Comments: Not Reported Leasename: Not Reported

Epawell: Ν Confidenti: Ν Welldeptha: 0

Redrillfoo:

Not Reported Abandonedd: Directiona: Unknown

Site id: CAOG11000213871 Redrill can: Well status:

Api number:

Fieldname: Los Angeles City

03719121

03725477

03726080

Not Reported

Not Reported

Not Reported

Section: 21 Range: 13W

Elevation: Not Reported

Wellnumber: 33 Hydraulica: Ν

Spuddate: Not Reported

Completion: Not Reported

Gissymbol: **POG**

Map ID: 64 District nun:

Ν Blm well: Dryhole: N

C. C. Harris Oil Co. Operator name:

County name: Los Angeles

Area name: Any Area Section: 01S Township: Range:

Base meridian: SB

Locationde: Not Reported

Gissourcec: hud

Not Reported Comments: Not Reported Leasename: Epawell: Ν

Confidenti: Ν Welldeptha: 0

Redrillfoo: 0

Abandonedd: Not Reported Directiona: Unknown

Site id: CAOG11000215643 Api number:

Redrill can: Well status:

Fieldname: Los Angeles City 22

13W

Not Reported Elevation:

Wellnumber: 58 Hydraulica: Ν

Spuddate: Not Reported

Completion: Not Reported

AOG Gissymbol:

Map ID: 65 District nun:

1 Api number: Blm well: Ν Redrill can: Dryhole: Ν Well status:

Operator name: Mrs. Emma Summers

County name: Los Angeles Fieldname: Los Angeles City

Any Area Area name: Section: 21 01S Township: Range: 13W Base meridian: Elevation: Not Reported

Not Reported Locationde:

Gissourcec: hud

TC4614905.5w Page 30 of 155

Comments: Not Reported Leasename: Not Reported

Leasename:Not ReportedWellnumber:1Epawell:NHydraulica:N

Confidenti: N Spuddate: Not Reported

Welldeptha: 0 Redrillfoo: 0

Abandonedd: Not Reported Completion: Not Reported

Directiona: Unknown Gissymbol: AOG

Site id: CAOG11000216244

Map ID: 66

District nun: 1 Api number: 03719018
Blm well: N Redrill can: Not Reported

Dryhole: N Well status: P

Operator name: Chavez Realty Develop Co.

County name: Los Angeles Fieldname: Los Angeles City

Area name:Any AreaSection:21Township:01SRange:13WBase meridian:SBElevation:385.965

Locationde: Not Reported

Gissourcec: gps Comments: 42207148.ssf

Leasename: Not Reported Wellnumber: 5
Epawell: N Hydraulica: N

Confidenti: N Spuddate: Not Reported

Welldeptha: 0
Redrillfoo: 0

Abandonedd: Not Reported Completion: Not Reported

Directiona: Unknown Gissymbol: POG

Site id: CAOG11000192966

Map ID: 67

District nun: 1 Api number: 03723856
Blm well: N Redrill can: Not Reported

Dryhole: N Well status: P
Operator name: B. F. Breig

County name: Los Angeles Fieldname: Los Angeles City

Area name: Any Area Section: 22
Township: 01S Range: 13W

Base meridian: SB Elevation: Not Reported

Locationde: Not Reported
Gissourcec: hud

Comments: Not Reported

Leasename:BreigWellnumber:3Epawell:NHydraulica:N

Confidenti: N Spuddate: Not Reported

Welldeptha: 0

Redrillfoo: 0

Abandonedd: Not Reported Completion: Not Reported

Directiona: Unknown Gissymbol: POG Site id: CAOG11000215152

Map ID: 68 District nun: 1

Blm well: Ν Dryhole: Ν

Operator name: C. C. Harris Oil Co.

County name: Los Angeles Any Area Area name: Township: 01S

SB Base meridian:

Not Reported Locationde:

Gissourcec: hud

Comments: Not Reported Leasename: Not Reported Epawell: Ν

Confidenti: Ν Welldeptha: 0

Redrillfoo:

Not Reported Abandonedd: Directiona: Unknown

Site id: CAOG11000213844 Api number:

03719094 Redrill can: Not Reported

Well status:

Fieldname: Los Angeles City

Section: 22 Range: 13W

Elevation: Not Reported

Wellnumber: 5 Hydraulica: Ν

Spuddate: Not Reported

Completion: Not Reported

Gissymbol: **POG**

Map ID: 69

District nun: Ν Blm well: Dryhole: N

Standard Crude Oil Co. Operator name:

County name: Los Angeles

Area name: Any Area Section: 21 01S Township: Range:

Base meridian: SB

Locationde: Not Reported

Gissourcec: hud

Not Reported Comments: Not Reported Leasename: Epawell: Ν

Confidenti: Ν Welldeptha: 0

Redrillfoo: 0

Abandonedd: Not Reported Directiona: Unknown

Site id: CAOG11000216243

Api number:

Redrill can: Not Reported Well status:

03726079

Fieldname: Los Angeles City

13W

Not Reported Elevation:

Wellnumber: Hydraulica: Ν

Not Reported Spuddate:

Completion: Not Reported

POG Gissymbol:

Map ID: 70

District nun: 1 Blm well: Ν Dryhole: Ν

Operator name: C. C. Harris Oil Co.

County name: Los Angeles

Any Area Area name: 01S Township:

Base meridian: Not Reported Locationde:

Gissourcec: hud Api number: Redrill can:

Not Reported Well status:

Fieldname: Los Angeles City Section: 22 Range: 13W

Elevation: Not Reported

03719101

Comments: Not Reported

Leasename: Not Reported Wellnumber: 12 Epawell: Ν Hydraulica: Ν

Confidenti: Not Reported Ν Spuddate:

0 Welldeptha: Redrillfoo: 0

Not Reported Abandonedd: Completion: Not Reported

Directiona: Unknown Gissymbol: POG

Site id: CAOG11000213851

Map ID: 71

District nun: 03725536 Api number: 1 Blm well: Ν Redrill can: Not Reported

Dryhole: Well status: В

Operator name: Chicago Ferndale Oil Co. County name: Los Angeles Fieldname:

Los Angeles City Area name: Any Area Section: 21 Township: 01S Range: 13W

Base meridian: SB Elevation: Not Reported

Locationde: Not Reported

Gissourcec: hud Comments: Not Reported

Leasename: Not Reported Wellnumber: Epawell: Ν Ν

Hydraulica: Confidenti: Ν Spuddate: Not Reported

Welldeptha: 0 Redrillfoo: 0

Abandonedd: Not Reported Completion: Not Reported

AOG Directiona: Unknown Gissymbol:

CAOG11000215702 Site id:

Map ID: 72

Redrillfoo:

District nun: 1 Api number: 03725569 Blm well: Redrill can: Not Reported Ν

Dryhole: Ν Well status: В Consolidated Crude Corp. Operator name:

County name: Los Angeles Fieldname: Los Angeles City

Area name: Any Area Section: Township: 01S Range: 13W SB Elevation: Not Reported Base meridian:

Locationde:

Not Reported Gissourcec: hud

Not Reported Comments: Wellnumber: Leasename: Not Reported 5

Epawell: Ν Hydraulica: Ν

Confidenti: Ν Spuddate: Not Reported Welldeptha: 0

Abandonedd: Not Reported Completion: Not Reported

Directiona: Unknown Gissymbol: AOG Site id: CAOG11000215735

Map ID: 73 District nun: 1

Blm well: Ν Dryhole: Ν

Tyler Oil Co. Operator name:

County name: Los Angeles Any Area Area name: Township: 01S

SB Base meridian:

Not Reported Locationde:

Gissourcec: hud

Comments: Not Reported Leasename: Not Reported

Epawell: Ν Confidenti: Ν Welldeptha: 0

Redrillfoo:

Not Reported Abandonedd: Directiona: Unknown

Site id: CAOG11000216247 Api number:

Api number:

Redrill can:

Well status:

Fieldname:

Spuddate:

03726083 Redrill can: Not Reported Well status:

Fieldname: Los Angeles City Section: 21 Range: 13W

Elevation: Not Reported

Wellnumber: 3 Hydraulica: Ν

Spuddate: Not Reported

Completion: Not Reported

03719093

22

Ν

13W

Not Reported

Los Angeles City

Not Reported

Not Reported

Gissymbol: AOG

Map ID: 74 District nun:

Ν Blm well: Dryhole: N

C. C. Harris Oil Co. Operator name:

County name: Los Angeles

Area name: Any Area Section: 01S Township: Range: Elevation:

Base meridian: SB

Locationde: Not Reported

Gissourcec: hud Comments:

Not Reported Not Reported Wellnumber: Leasename: Epawell: Ν Hydraulica:

Confidenti: Ν Welldeptha: 0

Redrillfoo: 0

Abandonedd: Not Reported Completion: Not Reported POG Directiona: Unknown Gissymbol:

Site id: CAOG11000213843

Map ID: 75

District nun: 03723884 1 Api number: Blm well: Ν Redrill can: Not Reported Dryhole: Ν Well status:

Operator name: Kenneth & Katherine Manley

County name: Los Angeles Fieldname: Los Angeles City

Any Area Area name: Section: 22 01S Township: Range: 13W Base meridian: Elevation: Not Reported

Not Reported Locationde:

Comments: Not Reported

Leasename: Lapp Wellnumber: 2 Epawell: Ν Hydraulica: Ν

Confidenti: Ν Spuddate: Not Reported

Welldeptha: 0 Redrillfoo: 0

Not Reported Abandonedd: Completion: Not Reported

Directiona: Unknown Gissymbol: POG

Site id: CAOG11000215180

Map ID: 76

District nun: 03719128 Api number: 1 Blm well: Ν Redrill can: Not Reported

Dryhole: Well status: Ν

Operator name: C. C. Harris Oil Co. County name: Los Angeles Fieldname: Los Angeles City

Area name: Any Area Section: 22 Township: 01S Range: 13W

Base meridian: SB Elevation: Not Reported

Locationde: Not Reported

Gissourcec: hud Comments: Not Reported

41 Leasename: Not Reported Wellnumber:

Hydraulica: Epawell: Ν Ν Confidenti: Ν Spuddate: Not Reported

Welldeptha: 0

Redrillfoo: 0 Abandonedd: Not Reported Completion: Not Reported

POG Directiona: Unknown Gissymbol:

CAOG11000213878 Site id:

Map ID: 77

Operator name:

District nun: 1 Api number: 03725991 Blm well: Redrill can: Not Reported Ν

Dryhole: Well status: Ν В Parker Oil Col

County name: Los Angeles Fieldname: Los Angeles City

Area name: Any Area Section: 13W Township: 01S Range:

SB Elevation: Not Reported Base meridian:

Locationde: Not Reported Gissourcec: hud

Not Reported Comments: Not Reported Wellnumber: Leasename:

Epawell: Ν Hydraulica:

Confidenti: Ν Spuddate: Not Reported

Welldeptha: 0 Redrillfoo:

Abandonedd: Not Reported Completion: Not Reported

Directiona: Unknown Gissymbol: AOG Site id: CAOG11000216156

Api number:

Redrill can:

Well status:

Fieldname:

Section:

Range:

Elevation:

Wellnumber:

Hydraulica:

Completion:

Gissymbol:

Api number:

Redrill can:

Well status:

Fieldname:

Wellnumber:

Hydraulica:

Spuddate:

Spuddate:

03719127

22

40

Ν

POG

13W

Not Reported

Los Angeles City

Not Reported

Not Reported

Not Reported

03719100

22

11

Ν

13W

Not Reported

Los Angeles City

Not Reported

Not Reported

Map ID: 78 District nun: 1

Blm well: Ν Dryhole: Ν

Operator name: C. C. Harris Oil Co.

County name: Los Angeles Area name: Any Area Township: 01S

SB Base meridian:

Not Reported Locationde:

Gissourcec: hud

Comments: Not Reported Leasename: Not Reported Ν

Epawell: Confidenti: Ν Welldeptha: 0

Redrillfoo:

Not Reported Abandonedd: Directiona: Unknown

Site id: CAOG11000213877

Map ID: 79 District nun: Ν Blm well: Dryhole: N

C. C. Harris Oil Co. Operator name:

County name: Los Angeles

Area name: Any Area Section: 01S Township: Range: Elevation:

Base meridian: SB

Locationde: Not Reported

Gissourcec: hud

Not Reported Comments: Not Reported Leasename: Epawell: Ν

Confidenti: Ν Welldeptha: 0

Redrillfoo: 0

Abandonedd: Not Reported Completion: Not Reported POG Directiona: Unknown Gissymbol:

Site id: CAOG11000213850

Map ID: 80

District nun: 03719019 1 Api number: Blm well: Ν Redrill can: Not Reported Dryhole: Ν Well status:

Operator name: Chavez Realty Develop Co.

County name: Los Angeles Fieldname: Los Angeles City

Any Area Area name: Section: 21 01S Township: Range: 13W Base meridian: Elevation: 373.702

Not Reported Locationde:

Gissourcec: gps

42207148.ssf Comments: Leasename:

Not Reported Wellnumber: 6 Epawell: Ν Hydraulica: Ν

Confidenti: Ν Spuddate: Not Reported

0 Welldeptha: Redrillfoo: 0

Map ID:

Operator name:

Comments:

Not Reported Abandonedd: Completion: Not Reported

Directiona: Unknown Gissymbol: POG

Site id: CAOG11000192967

Map ID: 81 District nun: 03719140 Api number: 1

Blm well: Ν Redrill can: Not Reported

Dryhole: Well status: Ν

Operator name: C. C. Harris Oil Co. County name: Los Angeles Fieldname: Los Angeles City

Area name: Any Area Section: 21 Township: 01S Range: 13W

Base meridian: SB Elevation: Not Reported

Locationde: Not Reported

Gissourcec: hud Comments: Not Reported

55 Leasename: Not Reported Wellnumber: Hydraulica: Epawell: Ν Ν

Confidenti: Ν Spuddate: Not Reported

Welldeptha: 0

Redrillfoo: 0 Abandonedd: Not Reported Completion: Not Reported

POG Directiona: Unknown Gissymbol: CAOG11000213890 Site id:

District nun: 1 Api number: 03719092 Blm well: Ν Redrill can: Not Reported

Dryhole: Well status: Ν C. C. Harris Oil Co.

82

Not Reported

County name: Los Angeles Fieldname: Los Angeles City

Area name: Any Area Section: 13W Township: 01S Range:

SB Elevation: Not Reported Base meridian:

Locationde: Not Reported

Gissourcec: hud

Not Reported Wellnumber: Leasename: 3

Epawell: Ν Hydraulica: Ν

Confidenti: Ν Spuddate: Not Reported Welldeptha: 0

Redrillfoo: Abandonedd:

Not Reported Completion: Not Reported Directiona: Unknown Gissymbol: **POG**

Site id: CAOG11000213842

Map ID: 83

District nun: 1 Api number: 03725566

Blm well: N Redrill can: Not Reported

Dryhole: N Well status: B

Operator name: Consolidated Crude Corp.

County name: Los Angeles Fieldname: Los Angeles City

Area name: Any Area Section: 21
Township: 01S Range: 13W

Base meridian: SB Elevation: Not Reported

Locationde: Not Reported Gissourcec: hud

Comments: Not Reported

Leasename:Not ReportedWellnumber:1Epawell:NHydraulica:N

Confidenti: N Spuddate: Not Reported

Welldeptha: 0
Redrillfoo: 0

Abandonedd: Not Reported Completion: Not Reported Directiona: Unknown Gissymbol: AOG

Site id: CAOG11000215732 Gissymbol: AOC

Map ID: 84

District nun: 1 Api number: 03716589

Blm well: N Redrill can: Not Reported

Dryhole: N Well status: P

Operator name: Ventura Oil Co.

County name: Los Angeles Fieldname: Los Angeles City

Area name: Any Area Section: 21
Township: 01S Range: 13W

Base meridian: SB Elevation: Not Reported

Locationde: Not Reported Gissourcec: hud

Comments: Not Reported

Leasename: Figueroa Community Wellnumber: 1
Epawell: N Hydraulica: N

Confidenti: N Spuddate: Not Reported Welldeptha: 0

Redrillfoo: 0

Abandonedd: Not Reported Completion: Not Reported Directiona: Unknown Gissymbol: POG

Site id: CAOG11000211748

 Map ID:
 85

 District nun:
 1
 Api number:
 03725479

 Blm well:
 N
 Redrill can:
 Not Reported

Dryhole: N Well status: E

Operator name: C. C. Harris Oil Co.
County name: Los Angeles Fieldname: Los Angeles City

Area name: Any Area Section: 21
Township: 01S Range: 13W

Base meridian: SB Elevation: Not Reported

Locationde: Not Reported

Comments: Not Reported Leasename: Not Reported

Leasename: Not Reported Wellnumber: 59 Epawell: Hydraulica: N

Confidenti: N Spuddate: Not Reported

Welldeptha: 0 Redrillfoo: 0

Abandonedd: Not Reported Completion: Not Reported

Directiona: Unknown Gissymbol: AOG

Site id: CAOG11000215645

Map ID: 86

District nun: 1 Api number: 03726084
Blm well: N Redrill can: Not Reported

Dryhole: N Well status: B Operator name: Tyler Oil Co.

Operator name: Tyler Oil Co.
County name: Los Angeles Fieldname: Los Angeles City

Area name: Any Area Section: 21
Township: 01S Range: 13W

Base meridian: SB Elevation: Not Reported

Locationde: Not Reported Gissourcec: hud

Comments: Not Reported

Leasename:Not ReportedWellnumber:4Epawell:NHydraulica:N

Confidenti: N Spuddate: Not Reported

Welldeptha: 0
Redrillfoo: 0

Abandonedd: Not Reported Completion: Not Reported

Directiona: Unknown Gissymbol: AOG

Site id: CAOG11000216248

Map ID: 87

District nun: 1 Api number: 03716587
Blm well: N Redrill can: Not Reported

Dryhole: N Well status: F Operator name: Ventura Oil Co.

County name: Los Angeles Fieldname: Los Angeles City

Area name: Any Area Section: 21
Township: 01S Range: 13W

Base meridian: SB Elevation: Not Reported

Locationde: Not Reported
Gissourcec: hud

Comments: Not Reported
Leasename: L. A. Brick Wellnumber: 1

Leasename:L. A. BrickWellnumber:1Epawell:NHydraulica:N

Confidenti: N Spuddate: Not Reported

Welldeptha: 0
Redrillfoo: 0

Abandonedd: Not Reported Completion: Not Reported

Directiona: Unknown Gissymbol: POG
Site id: CAOG11000211746

Map ID: 88 District nun: 1

Blm well: Ν Dryhole: Ν

Operator name: C. C. Harris Oil Co.

County name: Los Angeles Any Area Area name: Township: 01S

SB Base meridian:

Not Reported Locationde:

Gissourcec: hud

Comments: Not Reported Leasename: Not Reported

Epawell: Ν Confidenti: Ν Welldeptha: 0

Redrillfoo:

Not Reported Abandonedd: Directiona: Unknown

Site id: CAOG11000213865 Api number: Redrill can:

Not Reported Well status:

Fieldname: Los Angeles City

03719115

Section: 22 Range: 13W

Elevation: Not Reported

Wellnumber: 27 Hydraulica: Ν

Spuddate: Not Reported

Completion: Not Reported

Gissymbol: **POG**

Map ID: 89 District nun:

Ν Blm well: Dryhole: N

C. C. Harris Oil Co. Operator name:

County name: Los Angeles

Area name: Any Area 01S Township:

Base meridian: SB

Locationde: Not Reported

Gissourcec: hud

Not Reported Comments: Not Reported Leasename: Epawell: Ν

Confidenti: Ν Welldeptha: 0

Redrillfoo: 0

Abandonedd: Not Reported Directiona: Unknown

Site id: CAOG11000213902 Api number:

03719152 Redrill can: Not Reported Well status:

Fieldname: Los Angeles City

Section: 21 Range: 13W

Not Reported Elevation:

Wellnumber: 82 Hydraulica: Ν

Spuddate: Not Reported

Completion: Not Reported

POG Gissymbol:

Map ID: 90

District nun: 1 Blm well: Ν Dryhole: Ν

Operator name: C. C. Harris Oil Co.

County name: Los Angeles

Any Area Area name: 01S Township: Base meridian:

Not Reported Locationde:

Gissourcec: hud Api number:

Redrill can: Well status:

Fieldname: Los Angeles City

Section: 22 Range: 13W

Elevation: Not Reported

03725464

Not Reported

Comments: Not Reported Leasename: Not Reported

Leasename:Not ReportedWellnumber:2Epawell:NHydraulica:N

Confidenti: N Spuddate: Not Reported Welldeptha: 0

Redrillfoo: 0

Abandonedd: Not Reported Completion: Not Reported Directiona: Unknown Gissymbol: AOG

Site id: CAOG11000215630

Map ID: 91

District nun: 1 Api number: 03719134
Blm well: N Redrill can: Not Reported
Dryhole: N Well status: P

Operator name: C. C. Harris Oil Co.

County name: Los Angeles Fieldname: Los Angeles City

Area name: Any Area Section: 22
Township: 01S Range: 13W

Base meridian: SB Elevation: Not Reported

Locationde: Not Reported Gissourcec: hud

Comments: Not Reported

Leasename:Not ReportedWellnumber:49Epawell:NHydraulica:N

Confidenti: N Spuddate: Not Reported

Welldeptha: 0
Redrillfoo: 0

Abandonedd: Not Reported Completion: Not Reported

Directiona: Unknown Gissymbol: POG

Site id: CAOG11000213884

Map ID: 92

District nun: 1 Api number: 03719149
Blm well: N Redrill can: Not Reported

Dryhole: N Well status: F Operator name: C. C. Harris Oil Co.

County name: Los Angeles Fieldname: Los Angeles City

Area name: Any Area Section: 21
Township: 01S Range: 13W

Base meridian: SB Elevation: Not Reported

Locationde: Not Reported
Gissourcec: hud

Comments: Not Reported
Leasename: Not Reported Wellnumber: 74

Epawell: N Hydraulica: N

Confidenti: N Spuddate: Not Reported

Welldeptha: 0

Redrillfoo: 0
Abandonedd: Not Reported Completion: Not Reported

Directiona: Unknown Gissymbol: POG

Directiona: Unknown Gissymbol: POC Site id: CAOG11000213899

Api number:

Redrill can:

Well status:

Fieldname:

Section:

Range:

Elevation:

03725616

22

13W Not Reported

Not Reported

Los Angeles City

Not Reported

AOG

Map ID: 93 District nun: 1

Blm well: Ν Dryhole: Ν

Operator name: E. A. Doran Oil Co.

County name: Los Angeles Area name: Any Area Township: 01S

SB Base meridian:

Not Reported Locationde:

Gissourcec: hud

Comments: Not Reported

Leasename: Botiller Wellnumber: Epawell: Ν Hydraulica: Ν Ν Spuddate: Not Reported

Confidenti: Welldeptha: 0 Redrillfoo:

Not Reported Completion: Abandonedd: Gissymbol: Directiona: Unknown

Site id: CAOG11000215782

Map ID: 94

District nun: Api number: 03719191 Ν Redrill can: Blm well: Not Reported Dryhole: N Well status:

E. A. Doran Oil Co. Operator name:

County name: Los Angeles Fieldname: Los Angeles City

Area name: Any Area Section: 22 01S 13W Township: Range: Not Reported Elevation:

Base meridian: SB Locationde: Not Reported

Gissourcec: hud Not Reported Comments:

Not Reported Wellnumber: Leasename: Epawell: Ν Hydraulica: Ν

Not Reported Confidenti: Ν Spuddate:

Welldeptha: 0 0 Redrillfoo:

Abandonedd: Not Reported Completion: Not Reported POG Directiona: Unknown Gissymbol:

Site id: CAOG11000213941

Map ID: 95

District nun: 03719169 1 Api number: Blm well: Ν Redrill can: Not Reported

Dryhole: Ν Well status: Operator name: R. Earl

County name: Los Angeles Fieldname: Los Angeles City

Any Area Area name: Section: 21 Township: 01S Range: 13W

Base meridian: Elevation: Not Reported

Not Reported Locationde:

Comments: Not Reported Leasename: Not Reported

Leasename: Not Reported Wellnumber: 1
Epawell: N Hydraulica: N

Confidenti: N Spuddate: Not Reported

Welldeptha: 0
Redrillfoo: 0

Abandonedd: Not Reported Completion: Not Reported

Directiona: Unknown Gissymbol: POG

Site id: CAOG11000213919

Map ID: 96

District nun: 1 Api number: 03719091
Blm well: N Redrill can: Not Reported

Dryhole: N Well status: P Operator name: C. C. Harris Oil Co.

County name: Los Angeles Fieldname: Los Angeles City

Area name: Any Area Section: 22
Township: 01S Range: 13W

Base meridian: SB Elevation: Not Reported

Locationde: Not Reported
Gissourcec: hud

Comments: Not Reported

Leasename: Not Reported Wellnumber: 1
Epawell: N Hydraulica: N

Confidenti: N Spuddate: Not Reported

Welldeptha: 0
Redrillfoo: 0

Abandonedd: Not Reported Completion: Not Reported

Directiona: Unknown Gissymbol: POG

Site id: CAOG11000213841

Map ID: 97

District nun: 1 Api number: 03719195
Blm well: N Redrill can: Not Reported

Dryhole: N Well status: F Operator name: E. A. Doran Oil Co.

County name: Los Angeles Fieldname: Los Angeles City

Area name: Any Area Section: 22
Township: 01S Range: 13W

Base meridian: SB Elevation: Not Reported

Locationde: Not Reported
Gissourcec: hud

Comments: Not Reported

Leasename: Not Reported Wellnumber: 4

Epawell: N Hydraulica: N

Confidenti: N Spuddate: Not Reported

Welldeptha: 0
Redrillfoo: 0

Abandonedd: Not Reported Completion: Not Reported Directiona: Unknown Gissymbol: POG

Directiona: Unknown Gissymbol: POG Site id: CAOG11000213945

Map ID: 98

District nun: 1 Api number: 03726145
Blm well: N Redrill can: Not Reported
Dryhole: N Well status: B

Operator name: Ventura Consolidated Oil Co.

County name: Los Angeles Fieldname: Los Angeles City

Elevation:

Not Reported

Area name: Any Area Section: 21
Township: 01S Range: 13W

Base meridian: SB
Locationde: Not Reported

Gissourcec: hud
Comments: Not Reported

Leasename: Not Reported Wellnumber: 1
Epawell: N Hydraulica: N

Confidenti: N Spuddate: Not Reported

Welldeptha: 0
Redrillfoo: 0

Abandonedd: Not Reported Completion: Not Reported

Directiona: Unknown Gissymbol: AOG Site id: CAOG11000216309

Map ID: 99

District nun: 1 Api number: 03719081

Blm well: N Redrill can: Not Reported

Dryhole: N Well status: P

Operator name: Nate Bray (G. N.)

County name: Los Angeles Fieldname: Los Angeles City

Area name: Any Area Section: 21
Township: 01S Range: 13W

Base meridian: SB Elevation: Not Reported

Locationde: Not Reported Gissourcec: hud

Comments: Not Reported

Leasename: Not Reported Wellnumber: 7
Epawell: N Hydraulica: N

Confidenti: N Spuddate: Not Reported

Welldeptha: 0
Redrillfoo: 0

Abandonedd: Not Reported Completion: Not Reported Directiona: Unknown Gissymbol: POG

Site id: CAOG11000213831

 Map ID:
 100

 District nun:
 1
 Api number:
 03719116

 Blm well:
 N
 Redrill can:
 Not Reported

Dryhole: N Well status:

Operator name: C. C. Harris Oil Co.
County name: Los Angeles Fieldname: Los Angeles City

Area name: Any Area Section: 22
Township: 01S Range: 13W

Base meridian: SB Elevation: Not Reported

Locationde: Not Reported

Comments: Not Reported

Leasename: Not Reported Wellnumber: 28 Epawell: Ν Hydraulica: Ν

Confidenti: Not Reported Ν Spuddate:

0 Welldeptha: Redrillfoo: 0

Not Reported Abandonedd: Completion: Not Reported

Directiona: Unknown Gissymbol: POG

Site id: CAOG11000213866

Map ID: 101

District nun: 03723862 Api number: 1 Blm well: Ν Redrill can: Not Reported

Dryhole: Well status: Ν

Operator name: Kaiser Foundation Health Plan, Inc.

County name: Los Angeles Fieldname: Los Angeles City

Area name: Any Area Section: 21 Township: 01S Range: 13W

Base meridian: SB Elevation: Not Reported

Locationde: Not Reported

Gissourcec: hud Comments: Not Reported

Leasename: Unknown Wellnumber:

Hydraulica: Epawell: Ν Ν Confidenti: Ν Spuddate: Not Reported

Welldeptha: 0 Redrillfoo: 0

Abandonedd: Not Reported Completion: Not Reported

POG Directiona: Unknown Gissymbol:

CAOG11000215158 Site id:

Map ID: 102

District nun: Api number: 03725409 Blm well: Redrill can: Not Reported Ν

Dryhole: Well status: Ν В Operator name: A. D. Reese

County name: Los Angeles Fieldname: Los Angeles City

Area name: Any Area Section: 13W Township: 01S Range:

SB Elevation: Not Reported Base meridian:

Locationde: Not Reported

Gissourcec: hud Not Reported Comments:

Leasename: Not Reported

Wellnumber: 1A Epawell: Ν Hydraulica:

Confidenti: Ν Spuddate: Not Reported

Welldeptha: 0 Redrillfoo:

Abandonedd: Not Reported Completion: Not Reported Directiona: Unknown Gissymbol: AOG

Site id: CAOG11000215575

Map ID: 103

District nun: 1 Api number: 03725480
Blm well: N Redrill can: Not Reported
Dryhole: N Well status: B

Operator name: C. C. Harris Oil Co.

County name: Los Angeles Fieldname: Los Angeles City

Area name: Any Area Section: 21
Township: 01S Range: 13W

Base meridian: SB Elevation: Not Reported

Locationde: Not Reported Gissourcec: hud

Comments: Not Reported

Leasename:Not ReportedWellnumber:60Epawell:NHydraulica:N

Confidenti: N Spuddate: Not Reported

Welldeptha: 0
Redrillfoo: 0

Abandonedd: Not Reported Completion: Not Reported

Directiona: Unknown Gissymbol: AOG Site id: CAOG11000215646

Map ID: 104

District nun: 1 Api number: 03719168

Blm well: N Redrill can: Not Reported

Dryhole: N Well status: P

Operator name: The Geotest Co.

County name: Los Angeles Fieldname: Los Angeles City

Area name: Any Area Section: 21
Township: 01S Range: 13W

Base meridian: SB Elevation: Not Reported

Locationde: Not Reported

Gissourcec: hud
Comments: Not Reported

Leasename: Bernard Wellnumber: 5 Epawell: N Hydraulica: N

Confidenti: N Spuddate: Not Reported

Welldeptha: 0 Redrillfoo: 0

Map ID:

Abandonedd: Not Reported Completion: Not Reported Directiona: Unknown Gissymbol: POG

Site id: CAOG11000213918

105

District nun: 1 Api number: 03719132
Blm well: N Redrill can: Not Reported

Dryhole: N Well status:

Operator name: C. C. Harris Oil Co.
County name: Los Angeles Fieldname: Los Angeles City

Area name: Any Area Section: 21
Township: 01S Range: 13W

Base meridian: SB Elevation: Not Reported

Locationde: Not Reported

Comments: Not Reported Leasename: Not Reported

Leasename:Not ReportedWellnumber:47Epawell:NHydraulica:N

Confidenti: N Spuddate: Not Reported

Welldeptha: 0 Redrillfoo: 0

Abandonedd: Not Reported Completion: Not Reported

Directiona: Unknown Gissymbol: POG

Site id: CAOG11000213882

Map ID: 106

District nun: 1 Api number: 03719126
Blm well: N Redrill can: Not Reported

Dryhole: N Well status: F Operator name: C. C. Harris Oil Co.

County name: Los Angeles Fieldname: Los Angeles City

Area name: Any Area Section: 22
Township: 01S Range: 13W

Base meridian: SB Elevation: Not Reported

Locationde: Not Reported
Gissourcec: hud

Comments: Not Reported

107

hud

Leasename: Not Reported Wellnumber: 39 Epawell: N Hydraulica: N

Confidenti: N Spuddate: Not Reported

Welldeptha: 0
Redrillfoo: 0

Map ID:

Gissourcec:

Abandonedd: Not Reported Completion: Not Reported

Directiona: Unknown Gissymbol: POG Site id: CAOG11000213876

District nun: 1 Api number: 03719113
Blm well: N Redrill can: Not Reported

Dryhole: N Well status: P

Operator name: C. C. Harris Oil Co.
County name: Los Angeles Fieldname: Los Angeles City

Area name: Any Area Section: 22
Township: 01S Range: 13W

Base meridian: SB Elevation: Not Reported

Locationde: Not Reported

Comments: Not Reported
Leasename: Not Reported Wellnumber: 25

Epawell: N Hydraulica: N

Confidenti: N Spuddate: Not Reported

Welldeptha: 0
Redrillfoo: 0

Abandonedd: Not Reported Completion: Not Reported Directiona: Unknown Gissymbol: POG

Directiona: Unknown Gissymbol: POG Site id: CAOG11000213863

Map ID: 108

District nun: 1 Api number: 03719158
Blm well: N Redrill can: Not Reported
Dryhole: N Well status: P

Operator name: C. C. Harris Oil Co.

County name: Los Angeles Fieldname: Los Angeles City

Area name: Any Area Section: 21
Township: 01S Range: 13W

Base meridian: SB Elevation: Not Reported

Locationde: Not Reported Gissourcec: hud

Comments: Not Reported

Leasename: Not Reported Wellnumber: 112 Epawell: N Hydraulica: N

Confidenti: N Spuddate: Not Reported

Welldeptha: 0
Redrillfoo: 0

Abandonedd: Not Reported Completion: Not Reported

Directiona: Unknown Gissymbol: POG Site id: CAOG11000213908

Map ID: 109

District nun: 1 Api number: 03719099

Blm well: N Redrill can: Not Reported

Dryhole: N Well status: P

Operator name: C. C. Harris Oil Co.

County name: Los Angeles Fieldname: Los Angeles City

Area name: Any Area Section: 22
Township: 01S Range: 13W

Base meridian: SB Elevation: Not Reported

Locationde: Not Reported

Gissourcec: hud

Comments: Not Reported
Leasename: Not Reported Wellnumber: 10

Epawell: N Hydraulica: N Confidenti: N Spuddate: Not Reported

Welldeptha: 0
Redrillfoo: 0

Abandonedd: Not Reported Completion: Not Reported Directiona: Unknown Gissymbol: POG

Step id: CAOCA1000212940

Site id: CAOG11000213849

Map ID: 110 District nun: 1

District nun: 1 Api number: 03725440

Blm well: N Redrill can: Not Reported

Dryhole: N Well status:

Operator name: C. C. Harris Oil Co.
County name: Los Angeles Fieldname: Los Angeles City

Area name: Any Area Section: 22
Township: 01S Range: 13W

Base meridian: SB Elevation: Not Reported

Locationde: Not Reported

Comments: Not Reported

Leasename:Not ReportedWellnumber:43Epawell:NHydraulica:N

Confidenti: N Spuddate: Not Reported

Welldeptha: 0 Redrillfoo: 0

Abandonedd: Not Reported Completion: Not Reported

Directiona: Unknown Gissymbol: AOG

Site id: CAOG11000215606

Map ID: 111

District nun: 1 Api number: 03725515
Blm well: N Redrill can: Not Reported

Dryhole: N Well status: B

Operator name: C. C. Harris Oil Co.

County name: Los Angeles Fieldname: Los Angeles City

Area name: Any Area Section: 21
Township: 01S Range: 13W

Base meridian: SB Elevation: Not Reported

Locationde: Not Reported
Gissourcec: hud

Comments: Not Reported

Leasename:RichardsWellnumber:1Epawell:NHydraulica:N

Confidenti: N Spuddate: Not Reported

Welldeptha: 0
Redrillfoo: 0

Abandonedd: Not Reported Completion: Not Reported

Directiona: Unknown Gissymbol: AOG

Site id: CAOG11000215681

Map ID: 112

District nun: 1 Api number: 03719082
Blm well: N Redrill can: Not Reported

Dryhole: N Well status: F Operator name: Nate Bray (G. N.)

County name: Los Angeles Fieldname: Los Angeles City

Area name: Any Area Section: 21
Township: 01S Range: 13W

Base meridian: SB Elevation: Not Reported

Locationde: Not Reported
Gissourcec: hud

Comments: Not Reported

Leasename:Not ReportedWellnumber:8Epawell:NHydraulica:N

Confidenti: N Spuddate: Not Reported

Welldeptha: 0
Redrillfoo: 0

Abandonedd: Not Reported Completion: Not Reported

Directiona: Unknown Gissymbol: POG
Site id: CAOG11000213832

Map ID: 113 District nun:

1 Blm well: Ν Ν

Dryhole: Operator name: E. A. Doran Oil Co.

County name: Los Angeles Area name: Any Area Township: 01S

SB Base meridian:

Not Reported Locationde:

Gissourcec: hud

Comments: Not Reported Leasename: Not Reported

Epawell: Ν Confidenti: Ν 0

Welldeptha: Redrillfoo:

Not Reported Abandonedd: Directiona: Unknown

Site id: CAOG11000213944 Api number:

Api number:

Redrill can:

Well status:

Fieldname:

03719194 Redrill can: Not Reported

Well status:

Fieldname: Los Angeles City

Section: 22 Range: 13W

Elevation: Not Reported

Wellnumber: 3 Hydraulica: Ν

Spuddate: Not Reported

Completion: Not Reported

03719182

03719139

Not Reported

Not Reported

Gissymbol: **POG**

Map ID: 114

District nun: Ν Blm well: Dryhole: N

E. A. Doran Oil Co. Operator name:

County name: Los Angeles

Los Angeles City Area name: Any Area Section: 22 01S 13W Township: Range: Not Reported Elevation:

Base meridian: SB

Locationde: Not Reported

Gissourcec: hud

Not Reported Comments: Botiller Leasename:

Wellnumber: 19 Epawell: Ν Hydraulica: Ν Confidenti: Ν Spuddate: Not Reported

Welldeptha: 0 Redrillfoo: 0

Abandonedd: Not Reported Completion: Not Reported POG Directiona: Unknown Gissymbol:

Site id: CAOG11000213932

Map ID: 115

District nun: 1 Api number: Blm well: Ν Redrill can: Dryhole: Well status: Ν

Operator name: C. C. Harris Oil Co.

County name: Los Angeles Fieldname: Los Angeles City

Any Area Area name: Section: 21 01S Township: Range: 13W Base meridian: Elevation: Not Reported

Not Reported Locationde:

Spuddate:

Not Reported

Comments: Not Reported

Leasename:Not ReportedWellnumber:54Epawell:NHydraulica:N

Confidenti: N Welldeptha: 0

Redrillfoo: 0

Abandonedd: Not Reported Completion: Not Reported

Directiona: Unknown Gissymbol: POG

Site id: CAOG11000213889

Map ID: 116

District nun: 1 Api number: 03726142
Blm well: N Redrill can: Not Reported
Dryhole: N Well status: B

Dryhole: N Well status:
Operator name: Union Consolidated Crude Oil Co.

County name: Los Angeles Fieldname: Los Angeles City

Area name: Any Area Section: 21
Township: 01S Range: 13W

Base meridian: SB Elevation: Not Reported

Locationde: Not Reported

Gissourcec: hud

Comments: Not Reported

Leasename: Not Reported Wellnumber: 17 Epawell: N Hydraulica: N

Confidenti: N Spuddate: Not Reported

Welldeptha: 0
Redrillfoo: 0

Abandonedd: Not Reported Completion: Not Reported

Directiona: Unknown Gissymbol: AOG

Site id: CAOG11000216306

Map ID: 117

District nun: 1 Api number: 03719014
Blm well: N Redrill can: Not Reported

Dryhole: N Well status:

Operator name: Chavez Realty Develop Co.
County name: Los Angeles Fieldname: Los Angeles City

Area name: Any Area Section: 21
Township: 01S Range: 13W
Base meridian: SB Elevation: 427.7

Locationde: Not Reported

Gissourcec: gps

Comments: 42207148.ssf

Leasename: Not Reported Wellnumber: 1
Epawell: N Hydraulica: N

Confidenti: N Spuddate: Not Reported

Welldeptha: 0
Redrillfoo: 0

Abandonedd: Not Reported Completion: Not Reported

Directiona: Unknown Gissymbol: POG

Site id: CAOG11000192962

Api number:

Redrill can:

Well status:

Fieldname:

Section:

Range:

Elevation:

03725617

22

Ν

FOUR

13W

Not Reported

Los Angeles City

Not Reported

Map ID: 118 District nun:

1 Blm well: Ν Dryhole: Ν

Operator name: E. A. Doran Oil Co.

County name: Los Angeles Area name: Any Area Township: 01S

SB Base meridian:

Not Reported Locationde:

Gissourcec: hud

Comments: Not Reported

Leasename: Botiller Wellnumber: Epawell: Ν Hydraulica:

Confidenti: Ν Spuddate: Not Reported

Welldeptha: 0 Redrillfoo:

Not Reported Completion: Not Reported Abandonedd: Gissymbol: Directiona: Unknown AOG

Site id: CAOG11000215783

Map ID: 119

03716586 District nun: Api number: Ν Redrill can: Blm well: Not Reported Dryhole: N Well status:

Chevron U.S.A. Inc. Operator name:

County name: Los Angeles Fieldname: Los Angeles City

Area name: Any Area Section: 21 01S Township: Range: 13W

Base meridian: Not Reported SB Elevation:

Locationde: Not Reported

Gissourcec: hud Not Reported Comments:

Core Hole Wellnumber: Leasename: Epawell: Ν Hydraulica:

Ν Confidenti: Ν Spuddate: Not Reported

Welldeptha: 0 Redrillfoo: 0

Abandonedd: Not Reported Completion: Not Reported PDH Directiona: Unknown Gissymbol:

Site id: CAOG11000211745

Map ID: 120 District nun: 1

03719083 Api number: Blm well: Ν Redrill can: Not Reported

Dryhole: Ν Well status:

Operator name: Nate Bray (G. N.) County name: Los Angeles Fieldname: Los Angeles City

Any Area Area name: Section: 21 01S Township: Range: 13W

Base meridian: Elevation: Not Reported

Not Reported Locationde:

Comments: Not Reported

Leasename:Not ReportedWellnumber:9Epawell:NHydraulica:N

Confidenti: N Spuddate: Not Reported

Welldeptha: 0 Redrillfoo: 0

Abandonedd: Not Reported Completion: Not Reported

Directiona: Unknown Gissymbol: POG

Site id: CAOG11000213833

Map ID: 121

District nun: 1 Api number: 03725568
Blm well: N Redrill can: Not Reported

Dryhole: N Well status: B

Operator name: Consolidated Crude Corp.
County name: Los Angeles Fieldname: Los Angeles City

Area name: Any Area Section: 22
Township: 01S Range: 13W

Base meridian: SB Elevation: Not Reported

Locationde: Not Reported
Gissourcec: hud

Comments: Not Reported

Leasename:Not ReportedWellnumber:1Epawell:NHydraulica:N

Confidenti: N Spuddate: Not Reported

Welldeptha: 0
Redrillfoo: 0

Abandonedd: Not Reported Completion: Not Reported

Directiona: Unknown Gissymbol: AOG

Site id: CAOG11000215734

Map ID: 122

District nun: 1 Api number: 03719133
Blm well: N Redrill can: Not Reported

Dryhole: N Well status: P
Operator name: C. C. Harris Oil Co.

County name: Los Angeles Fieldname: Los Angeles City

Area name: Any Area Section: 21
Township: 01S Range: 13W

Base meridian: SB Elevation: Not Reported

Locationde: Not Reported
Gissourcec: hud

Comments: Not Reported
Leasename: Not Reported Wellnumber: 48

Epawell: N Hydraulica: N

Confidenti: N Spuddate: Not Reported Welldeptha: 0

Redrillfoo: 0
Abandonedd: Not Reported Completion: Not Reported

Directiona: Unknown Gissymbol: POG
Site id: CAOG11000213883

Map ID: 123

District nun: 1 Api number: 03719106
Blm well: N Redrill can: Not Reported
Dryhole: N Well status: P

Operator name: C. C. Harris Oil Co.

County name: Los Angeles Fieldname: Los Angeles City

Area name: Any Area Section: 22
Township: 01S Range: 13W

Base meridian: SB Elevation: Not Reported

Locationde: Not Reported Gissourcec: hud

Comments: Not Reported

Leasename: Not Reported Wellnumber: 17 Epawell: N Hydraulica: N

Confidenti: N Spuddate: Not Reported

Welldeptha: 0 Redrillfoo: 0

Abandonedd: Not Reported Completion: Not Reported Directiona: Unknown Gissymbol: POG

Site id: CAOG11000213856

Map ID: 124

District nun: 1 Api number: 03719097

Blm well: N Redrill can: Not Reported

Dryhole: N Well status: P

Operator name: C. C. Harris Oil Co.

County name: Los Angeles Fieldname: Los Angeles City

Area name: Any Area Section: 22
Township: 01S Range: 13W

Base meridian: SB Elevation: Not Reported

Locationde: Not Reported

Gissourcec: hud
Comments: Not Reported

Leasename: Not Reported Wellnumber: 8
Epawell: N Hydraulica: N

Confidenti: N Spuddate: Not Reported

Welldeptha: 0
Redrillfoo: 0

Abandonedd: Not Reported Completion: Not Reported Directiona: Unknown Gissymbol: POG

Site id: CAOG11000213847

Map ID: 125

District nun: 1 Api number: 03719125
Blm well: N Redrill can: Not Reported

Dryhole: N Well status:

Operator name: C. C. Harris Oil Co.
County name: Los Angeles Fieldname: Los Angeles City

Area name: Any Area Section: 22
Township: 01S Range: 13W

Base meridian: SB Elevation: Not Reported

Locationde: Not Reported

Comments: Not Reported

Leasename: Not Reported Wellnumber: 38 Epawell: Ν Hydraulica: Ν

Confidenti: Not Reported Ν Spuddate:

0 Welldeptha: Redrillfoo: 0

Not Reported Abandonedd: Completion: Not Reported

Directiona: Unknown Gissymbol: POG

Site id: CAOG11000213875

Map ID: 126

District nun: 03700421 Api number: 1 Blm well: Ν Redrill can: Not Reported

Dryhole: Well status: Ν Operator name: The Geotest Co.

County name: Los Angeles Fieldname: Los Angeles City

Area name: Any Area Section: 21 Township: 01S Range: 13W

Base meridian: SB Elevation: Not Reported

Locationde: Not Reported Gissourcec: hud

Comments: Not Reported

7 Leasename: Not Reported Wellnumber: Hydraulica: Epawell: Ν Ν

Confidenti: Ν Spuddate: Not Reported

Welldeptha: 0 Redrillfoo: 0

Abandonedd: Not Reported Completion: Not Reported

POG Directiona: Unknown Gissymbol:

CAOG11000200818 Site id:

Map ID: 127

District nun: 1 Api number: 03719183 Blm well: Redrill can: Not Reported Ν

Dryhole: Well status: Ν E. A. Doran Oil Co. Operator name:

County name: Los Angeles Fieldname: Los Angeles City

Area name: Any Area Section: Township: 01S Range: 13W SB Elevation: Not Reported Base meridian:

Locationde: Not Reported Gissourcec: hud

Not Reported Comments: Botiller Wellnumber: 30 Leasename:

Epawell: Ν Hydraulica:

Confidenti: Ν Spuddate: Not Reported

Welldeptha: 0

Redrillfoo: Abandonedd: Not Reported Completion: Not Reported

Directiona: Unknown Gissymbol: **POG** Site id: CAOG11000213933

Map ID: 128

District nun: 1 Api number: 03719138

Blm well: N Redrill can: Not Reported

Dryhole: N Well status: P

Operator name: C. C. Harris Oil Co.

County name: Los Angeles Fieldname: Los Angeles City

Area name: Any Area Section: 21
Township: 01S Range: 13W

Base meridian: SB Elevation: Not Reported

Locationde: Not Reported Gissourcec: hud

Comments: Not Reported

Leasename: Not Reported Wellnumber: 53
Epawell: N Hydraulica: N

Confidenti: N Spuddate: Not Reported

Welldeptha: 0
Redrillfoo: 0

Abandonedd: Not Reported Completion: Not Reported

Directiona: Unknown Gissymbol: POG

Site id: CAOG11000213888

Map ID: 129

District nun: 1 Api number: 03723863

Blm well: N Redrill can: Not Reported

Dryhole: N Well status: P

Operator name: Kaiser Foundation Health Plan, Inc.

County name: Los Angeles Fieldname: Los Angeles City

Area name: Any Area Section: 21
Township: 01S Range: 13W

Base meridian: SB Elevation: Not Reported

Locationde: Not Reported Gissourcec: hud

Comments: Not Reported

Leasename: Unknown Wellnumber: 2 Epawell: N Hydraulica: N

Confidenti: N Spuddate: Not Reported

Welldeptha: 0
Redrillfoo: 0

Abandonedd: Not Reported Completion: Not Reported Directiona: Unknown Gissymbol: POG

Directiona: Unknown Gissymbol: PC Site id: CAOG11000215159

Map ID: 130

District nun: 1 Api number: 03716583
Blm well: N Redrill can: Not Reported

Dryhole: N Well status:

Operator name: Chevron U.S.A. Inc.

County name: Los Angeles Fieldname: Los Angeles City

Area name: Any Area Section: 21
Township: 01S Range: 13W

Base meridian: SB Elevation: Not Reported

Locationde: Not Reported

Gissourcec: hud

Not Reported Comments:

Leasename: Core Hole Wellnumber: ONE Epawell: Ν Hydraulica:

Confidenti: Not Reported Ν Spuddate:

0 Welldeptha: Redrillfoo: 0

Not Reported Abandonedd: Completion: Not Reported

Directiona: Unknown Gissymbol: **PDH** Site id: CAOG11000211742

131

hud

hud

Map ID:

District nun: 03723866 Api number: 1 Blm well: Ν Redrill can: Not Reported

Dryhole: Well status: Ν

Operator name: Lee Westlake County name: Los Angeles Fieldname: Any Field Area name: Any Area Section: 22 Township: 01S Range: 13W

Base meridian: SB Elevation: Not Reported

Locationde: Not Reported Gissourcec:

Comments: Not Reported

Leasename: Not Reported Wellnumber: Hydraulica: Epawell: Ν Ν

Confidenti: Ν Spuddate: Not Reported

Welldeptha: 0 Redrillfoo: 0

Abandonedd: Not Reported Completion: Not Reported

Unknown POG Directiona: Gissymbol:

CAOG11000215162 Site id:

Map ID: 132

Gissourcec:

District nun: 1 Api number: 03725445 Blm well: Redrill can: Not Reported Ν

Dryhole: Well status: В C. C. Harris Oil Co. Operator name:

County name: Los Angeles Fieldname: Los Angeles City

Area name: Any Area Section: 13W Township: 01S Range:

SB Elevation: Not Reported Base meridian:

Locationde: Not Reported

Not Reported Comments: Not Reported Wellnumber: Leasename: 114

Epawell: Ν Hydraulica:

Confidenti: Ν Spuddate: Not Reported Welldeptha: 0

Redrillfoo: Abandonedd: Not Reported Completion: Not Reported

Directiona: Unknown Gissymbol: AOG Site id: CAOG11000215611

Map ID: 133 District nun: 1

Blm well: Ν Ν

Dryhole: Operator name: The Geotest Co.

County name: Los Angeles Any Area Area name: Township: 01S

SB Base meridian:

Not Reported Locationde:

Gissourcec: hud

Comments: Not Reported Leasename: Bernard Epawell: Ν

Confidenti: Ν Welldeptha: 0

Redrillfoo:

Not Reported Abandonedd: Directiona: Unknown

Site id: CAOG11000200828 Redrill can: Well status:

Api number:

Fieldname: Los Angeles City

03700454

Not Reported

Section: 21 Range: 13W

Elevation: Not Reported

Wellnumber: 3 Hydraulica: Ν

Spuddate: Not Reported

Completion: Not Reported

Gissymbol: **POG**

Map ID: 134 District nun:

Ν Blm well: Dryhole: N

Humphrey Oil Co. Operator name:

County name: Los Angeles

Area name: Any Area Section: 01S Township: Range:

Base meridian: SB

Locationde: Not Reported

Gissourcec: hud

Not Reported Comments: Not Reported Leasename: Epawell: Ν

Confidenti: Ν 0

Welldeptha: Redrillfoo: 0

Abandonedd: Not Reported Directiona: Unknown Gissymbol:

Site id: CAOG11000215873

Map ID: 135 District nun: 1

Blm well: Ν Dryhole: Ν

Operator name: C. C. Harris Oil Co.

County name: Los Angeles Any Area Area name:

01S

Base meridian:

Not Reported Locationde:

Gissourcec: hud

Township:

03725708 Api number: Redrill can: Not Reported

Well status:

Fieldname: Los Angeles City

21 13W

Not Reported Elevation:

Wellnumber: Hydraulica: Ν

Spuddate: Not Reported

Completion: Not Reported

AOG

03719146 Api number: Redrill can: Not Reported

Well status:

Fieldname: Los Angeles City

Section: 21 Range: 13W

Elevation: Not Reported

Comments: Not Reported Leasename: Not Reported

Leasename:Not ReportedWellnumber:70Epawell:NHydraulica:N

Confidenti: N Spuddate: Not Reported

Welldeptha: 0
Redrillfoo: 0

Abandonedd: Not Reported Completion: Not Reported

Directiona: Unknown Gissymbol: POG

Site id: CAOG11000213896

Map ID: 136

District nun: 1 Api number: 03725446
Blm well: N Redrill can: Not Reported

Dryhole: N Well status: B Operator name: C. C. Harris Oil Co.

County name: Los Angeles Fieldname: Los Angeles City

Area name: Any Area Section: 21
Township: 01S Range: 13W

Base meridian: SB Elevation: Not Reported

Locationde: Not Reported
Gissourcec: hud

Comments: Not Reported

Leasename:Not ReportedWellnumber:113Epawell:NHydraulica:N

Confidenti: N Spuddate: Not Reported

Welldeptha: 0
Redrillfoo: 0

Abandonedd: Not Reported Completion: Not Reported

Directiona: Unknown Gissymbol: AOG

Site id: CAOG11000215612

Map ID: 137

District nun: 1 Api number: 03719080
Blm well: N Redrill can: Not Reported

Dryhole: N Well status: F Operator name: Nate Bray (G. N.)

County name: Los Angeles Fieldname: Los Angeles City

Area name: Any Area Section: 21
Township: 01S Range: 13W

Base meridian: SB Elevation: Not Reported

Locationde: Not Reported
Gissourcec: hud

Comments: Not Reported

Leasename: Not Reported Wellnumber: 6

Epawell: N Hydraulica: N

Confidenti: N Spuddate: Not Reported

Welldeptha: 0
Redrillfoo: 0

Abandonedd: Not Reported Completion: Not Reported

Directiona: Unknown Gissymbol: POG
Site id: CAOG11000213830

Map ID: 138

District nun:1Api number:03700455Blm well:NRedrill can:Not ReportedDryhole:NWell status:P

Operator name: The Geotest Co.

County name: Los Angeles Fieldname: Los Angeles City

Area name: Any Area Section: 21
Township: 01S Range: 13W

Base meridian: SB Elevation: Not Reported

Locationde: Not Reported Gissourcec: hud

Comments: Not Reported

Leasename:BernardWellnumber:4Epawell:NHydraulica:N

Confidenti: N Spuddate: Not Reported

Welldeptha: 0
Redrillfoo: 0

Abandonedd: Not Reported Completion: Not Reported

Directiona: Unknown Gissymbol: POG Site id: CAOG11000200829

Map ID: 139

District nun: 1 Api number: 03719098

Blm well: N Redrill can: Not Reported

Dryhole: N Well status: P

Operator name: C. C. Harris Oil Co.

County name: Los Angeles Fieldname: Los Angeles City

Area name: Any Area Section: 22
Township: 01S Range: 13W

Base meridian: SB Elevation: Not Reported

Locationde: Not Reported Gissourcec: hud

Comments: Not Reported

Leasename: Not Reported Wellnumber: 9
Epawell: N Hydraulica: N

Confidenti: N Spuddate: Not Reported

Welldeptha: 0 Redrillfoo: 0

Abandonedd: Not Reported Completion: Not Reported Directiona: Unknown Gissymbol: POG

Site id: CAOG11000213848

Map ID: 140 District nun: 1

District nun: 1 Api number: 03700420

Blm well: N Redrill can: Not Reported

Dryhole: N Well status:

Operator name: The Geotest Co.
County name: Los Angeles Fieldname: Los Angeles City

Area name: Any Area Section: 21
Township: 01S Range: 13W

Base meridian: SB Elevation: Not Reported

Locationde: Not Reported

Gissourcec: hud

Comments: Not Reported Leasename: Not Reported

Leasename:Not ReportedWellnumber:6Epawell:NHydraulica:N

Confidenti: N Spuddate: Not Reported

Welldeptha: 0
Redrillfoo: 0

Abandonedd: Not Reported Completion: Not Reported

Directiona: Unknown Gissymbol: POG

Site id: CAOG11000200817

Map ID: 141

District nun: 1 Api number: 03719015
Blm well: N Redrill can: Not Reported

Dryhole: N Well status: P

Operator name: Chavez Realty Develop Co.

County name: Los Angeles Fieldname: Los Angeles City

Area name:Any AreaSection:21Township:01SRange:13WBase meridian:SBElevation:392.457

Locationde: Not Reported

Gissourcec: gps Comments: 42207148.ssf

Leasename: Not Reported Wellnumber: 2 Epawell: N Hydraulica: N

Confidenti: N Spuddate: Not Reported

Welldeptha: 0
Redrillfoo: 0

Abandonedd: Not Reported Completion: Not Reported

Directiona: Unknown Gissymbol: POG

Site id: CAOG11000192963

Map ID: 142

District nun: 1 Api number: 03723867
Blm well: N Redrill can: Not Reported

Dryhole: N Well status: F Operator name: Lee Westlake

County name: Los Angeles Fieldname: Los Angeles City

Area name: Any Area Section: 22
Township: 01S Range: 13W

Base meridian: SB Elevation: Not Reported

Locationde: Not Reported
Gissourcec: hud

Comments: Not Reported
Leasename: Not Reported Wellnumber: 2

Epawell: N Hydraulica: N

Confidenti: N Spuddate: Not Reported

Welldeptha: 0

Redrillfoo: 0

Abandonedd: Not Reported Completion: Not Reported

Directiona: Unknown Gissymbol: POG

Site id: CAOG11000215163

Map ID: 143

District nun: 1 Api number: 03719131

Blm well: N Redrill can: Not Reported

Dryhole: N Well status: P

Operator name: C. C. Harris Oil Co.

County name: Los Angeles Fieldname: Los Angeles City

Area name: Any Area Section: 21
Township: 01S Range: 13W

Base meridian: SB Elevation: Not Reported

Locationde: Not Reported Gissourcec: hud

Comments: Not Reported

Leasename:Not ReportedWellnumber:46Epawell:NHydraulica:N

Confidenti: N Spuddate: Not Reported

Welldeptha: 0
Redrillfoo: 0

Abandonedd: Not Reported Completion: Not Reported

Directiona: Unknown Gissymbol: POG Site id: CAOG11000213881

Map ID: 144

District nun: 1 Api number: 03725532

Blm well: N Redrill can: Not Reported

Dryhole: N Well status: B

Operator name: Chas. V. Hall

County name: Los Angeles Fieldname: Los Angeles City

Area name: Any Area Section: 21
Township: 01S Range: 13W

Base meridian: SB Elevation: Not Reported

Locationde: Not Reported Gissourcec: hud

Comments: Not Reported

Leasename: Not Reported Wellnumber: 4
Epawell: N Hydraulica: N

Confidenti: N Spuddate: Not Reported

Welldeptha: 0
Redrillfoo: 0

Abandonedd: Not Reported Completion: Not Reported Directiona: Unknown Gissymbol: AOG

Site id: CAOG11000215698

Map ID: 145 District nun: 1

District nun: 1 Api number: 03725879

Blm well: N Redrill can: Not Reported

Dryhole: N Well status:

Operator name: Little Oil Co.
County name: Los Angeles Fieldname: Los Angeles City

Area name: Any Area Section: 21
Township: 01S Range: 13W

Base meridian: SB Elevation: Not Reported

Locationde: Not Reported

Gissourcec: hud

Comments: Not Reported Leasename:

Not Reported Wellnumber: 2 Epawell: Ν Hydraulica: Ν

Confidenti: Ν Spuddate: Not Reported

0 Welldeptha: Redrillfoo: 0

Not Reported Abandonedd: Completion: Not Reported

Directiona: Unknown Gissymbol: AOG

Site id: CAOG11000216044

Map ID: 146

District nun: 03719193 Api number: 1 Blm well: Ν Redrill can: Not Reported

Dryhole: Well status: Ν

Operator name: E. A. Doran Oil Co. County name: Los Angeles Fieldname: Los Angeles City

Area name: Any Area Section: Township: 01S Range: 13W

Base meridian: SB Elevation: Not Reported

Locationde: Not Reported Gissourcec:

hud

hud

Comments: Not Reported

2 Leasename: Not Reported Wellnumber: Ν Epawell: Ν Hydraulica:

Confidenti: Ν Spuddate: Not Reported

Welldeptha: 0 Redrillfoo: 0

Abandonedd: Not Reported Completion: Not Reported

POG Directiona: Unknown Gissymbol:

CAOG11000213943 Site id:

Map ID: 147

Gissourcec:

District nun: 1 Api number: 03725429 Blm well: Redrill can: Not Reported Ν

Dryhole: Well status: В Ν British Calif. Oil Co. Operator name:

County name: Los Angeles Fieldname: Los Angeles City

Area name: Any Area Section: 13W Township: 01S Range:

SB Elevation: Not Reported Base meridian:

Locationde: Not Reported

Not Reported Comments: Wellnumber:

Leasename: Not Reported 6 Epawell: Ν Hydraulica: Ν

Confidenti: Ν Spuddate: Not Reported

Welldeptha: 0 Redrillfoo:

Abandonedd: Not Reported Completion: Not Reported

Directiona: Unknown Gissymbol: AOG Site id: CAOG11000215595

Map ID: 148

District nun: 1 Api number: 03719017
Blm well: N Redrill can: Not Reported
Dryhole: N Well status: P

Operator name: Chavez Realty Develop Co.

County name: Los Angeles Fieldname: Los Angeles City

Area name:Any AreaSection:21Township:01SRange:13WBase meridian:SBElevation:373.64

Locationde: Not Reported

Gissourcec: gps

Comments: 42207148.ssf
Leasename: Not Reported Wellnumber: 4
Epawell: N Hydraulica: N

Confidenti: N Spuddate: Not Reported

Welldeptha: 0 Redrillfoo: 0

Abandonedd: Not Reported Completion: Not Reported Directiona: Unknown Gissymbol: POG

Directiona: Unknown Gissymbol: POC Site id: CAOG11000192965

Map ID: 149

District nun: 1 Api number: 03723854
Blm well: N Redrill can: Not Reported

Dryhole: N Well status: I Operator name: Victor Bavario

County name: Los Angeles Fieldname: Los Angeles City

Area name: Any Area Section: 22
Township: 01S Range: 13W

Base meridian: SB Elevation: Not Reported

Locationde: Not Reported

Gissourcec: hud
Comments: Not Reported

Leasename: Scott Wellnumber: 1
Epawell: N Hydraulica: N

Confidenti: N Spuddate: Not Reported

Welldeptha: 0
Redrillfoo: 0

Abandonedd: Not Reported Completion: Not Reported Directiona: Unknown Gissymbol: POG

Directiona: Unknown Gissymbol: POG Site id: CAOG11000215150

 Map ID:
 150

 District nun:
 1
 Api number:
 03719145

 Blm well:
 N
 Redrill can:
 Not Reported

Dryhole: N Well status:
Operator name: C. C. Harris Oil Co.

County name: Los Angeles Fieldname: Los Angeles City

Area name: Any Area Section: 21
Township: 01S Range: 13W

Base meridian: SB Elevation: Not Reported

Locationde: Not Reported

Gissourcec: hud

Comments: Not Reported

Leasename: Not Reported Wellnumber: 69 Epawell: Ν Hydraulica:

Confidenti: Not Reported Ν Spuddate:

0 Welldeptha: Redrillfoo: 0

Not Reported Abandonedd: Completion: Not Reported

Directiona: Unknown Gissymbol: POG

Site id: CAOG11000213895

Map ID: 151

District nun: 03719016 Api number: 1 Blm well: Ν Redrill can: Not Reported

Dryhole: Well status: Ν

Operator name: Chavez Realty Develop Co.

County name: Los Angeles Fieldname: Los Angeles City

Area name: Any Area Section: 21 Township: 01S Range: 13W Base meridian: SB Elevation: 381.802

Locationde: Not Reported

Gissourcec: gps Comments: 42207148.ssf

3 Leasename: Not Reported Wellnumber: Ν Epawell: Ν Hydraulica:

Confidenti: Ν Spuddate: Not Reported

Welldeptha: 0 Redrillfoo: 0

Abandonedd: Not Reported Completion: Not Reported

POG Directiona: Unknown Gissymbol:

CAOG11000192964 Site id:

Map ID: 152

District nun: 1 Api number: 03719176 Not Reported Blm well: Redrill can: Ν

Dryhole: Well status: Ν Operator name: Thomas F. Joyce

County name: Los Angeles Fieldname: Los Angeles City

Area name: Any Area Section: 13W Township: 01S Range:

SB Elevation: Not Reported Base meridian:

Locationde: Not Reported Gissourcec: hud

Not Reported Comments:

Not Reported Leasename:

Wellnumber: Epawell: Ν Hydraulica:

Confidenti: Ν Spuddate: Not Reported

Welldeptha: 0 Redrillfoo:

Abandonedd: Not Reported Completion: Not Reported

Directiona: Unknown Gissymbol: **POG**

Site id: CAOG11000213926

Map ID: 153 District nun: 1

Blm well: Ν Dryhole: Ν

Operator name: Dogget & Fletcher

County name: Los Angeles Any Area Area name: Township: 01S

SB Base meridian:

Not Reported Locationde:

Gissourcec: hud

Comments: Not Reported Leasename: Not Reported

Epawell: Ν Confidenti: Ν Welldeptha: 0

Redrillfoo:

Not Reported Abandonedd: Directiona: Unknown

Site id: CAOG11000215749 Api number:

03725583 Redrill can: Not Reported

Well status:

Fieldname: Los Angeles City

Section: 21 Range: 13W

Elevation: Not Reported

Wellnumber: Hydraulica: Ν

Spuddate: Not Reported

Completion: Not Reported

Gissymbol: AOG

Map ID: 154 District nun:

Ν Blm well: Dryhole: N

C. C. Harris Oil Co. Operator name:

County name: Los Angeles

Area name: Any Area 01S Township:

Base meridian: SB

Locationde: Not Reported

Gissourcec: hud Comments:

Not Reported Not Reported Leasename: Epawell: Ν

Confidenti: Ν Welldeptha: 0

Redrillfoo: 0

Abandonedd: Not Reported Completion: Directiona: Unknown Gissymbol:

Site id: CAOG11000213887

Api number:

Redrill can: Well status:

Fieldname: Los Angeles City

Section: 21 Range: 13W

Not Reported Elevation:

03719137

Not Reported

Wellnumber: 52 Hydraulica: Ν

Spuddate: Not Reported

Not Reported

POG

Map ID: 155 District nun: 1

Blm well: Ν Dryhole: Ν

Operator name: C. C. Harris Oil Co.

County name: Los Angeles

Any Area Area name: 01S Township: Base meridian:

Not Reported Locationde:

Gissourcec: hud Api number: Redrill can:

03719156 Not Reported Well status:

Fieldname: Los Angeles City

Section: 21 Range: 13W

Elevation: Not Reported

Comments: Not Reported

Leasename:Not ReportedWellnumber:110Epawell:NHydraulica:N

Confidenti: N Spuddate: Not Reported

Welldeptha: 0 Redrillfoo: 0

Abandonedd: Not Reported Completion: Not Reported

Directiona: Unknown Gissymbol: POG

Site id: CAOG11000213906

Map ID: 156

District nun: 1 Api number: 03726138
Blm well: N Redrill can: Not Reported

Dryhole: N Well status: B

Operator name: Union Consolidated Crude Oil Co.

County name: Los Angeles Fieldname: Los Angeles City

Area name: Any Area Section: 21
Township: 01S Range: 13W

Base meridian: SB Elevation: Not Reported

Locationde: Not Reported

Gissourcec: hud
Comments: Not Reported

Comments: Not Reported

Leasename:Not ReportedWellnumber:16Epawell:NHydraulica:N

Confidenti: N Spuddate: Not Reported

Welldeptha: 0
Redrillfoo: 0

Abandonedd: Not Reported Completion: Not Reported

Directiona: Unknown Gissymbol: AOG

Site id: CAOG11000216302

Map ID: 157

District nun: 1 Api number: 03700422
Blm well: N Redrill can: Not Reported

Dryhole: N Well status: I Operator name: The Geotest Co.

County name: Los Angeles Fieldname: Los Angeles City

Area name: Any Area Section: 21
Township: 01S Range: 13W

Base meridian: SB Elevation: Not Reported

Locationde: Not Reported

Gissourcec: hud

Comments: Not Reported

Leasename:Not ReportedWellnumber:8Epawell:NHydraulica:N

Confidenti: N Spuddate: Not Reported

Welldeptha: 0

Redrillfoo: 0

Abandonedd: Not Reported Completion: Not Reported

Directiona: Unknown Gissymbol: POG

Site id: CAOG11000200819

Map ID: 158

District nun: 1 Api number: 03725878
Blm well: N Redrill can: Not Reported
Dryhole: N Well status: B

Operator name: Little Oil Co.

County name: Los Angeles Fieldname: Los Angeles City

Area name: Any Area Section: 21
Township: 01S Range: 13W

Base meridian: SB Elevation: Not Reported

Locationde: Not Reported Gissourcec: hud

Comments: Not Reported

Leasename:Not ReportedWellnumber:1Epawell:NHydraulica:N

Confidenti: N Spuddate: Not Reported

Welldeptha: 0
Redrillfoo: 0

Abandonedd: Not Reported Completion: Not Reported Directiona: Unknown Gissymbol: AOG

Directiona: Unknown Gissymbol: AOC Site id: CAOG11000216043

Map ID: 159

District nun: 1 Api number: 03725625

Blm well: N Redrill can: Not Reported

Dryhole: N Well status: B

Operator name: E. A. Doran Oil Co.

County name: Los Angeles Fieldname: Los Angeles City

Area name: Any Area Section: 21
Township: 01S Range: 13W

Base meridian: SB Elevation: Not Reported

Locationde: Not Reported

Gissourcec: hud
Comments: Not Reported

Leasename: Not Reported Wellnumber: 5
Epawell: N Hydraulica: N

Confidenti: N Spuddate: Not Reported

Welldeptha: 0
Redrillfoo: 0

Gissourcec:

Abandonedd: Not Reported Completion: Not Reported Directiona: Unknown Gissymbol: AOG

Site id: CAOG11000215791

hud

 Map ID:
 160

 District nun:
 1
 Api number:
 03719144

 Blm well:
 N
 Redrill can:
 Not Reported

Dryhole: N Well status:
Operator name: C. C. Harris Oil Co.

County name: Los Angeles Fieldname: Los Angeles City

Area name: Any Area Section: 21
Township: 01S Range: 13W

Base meridian: SB Elevation: Not Reported

Locationde: Not Reported

Comments: Not Reported Leasename: Not Reported

Leasename:Not ReportedWellnumber:68Epawell:NHydraulica:N

Confidenti: N Spuddate: Not Reported

Welldeptha: 0 Redrillfoo: 0

Abandonedd: Not Reported Completion: Not Reported

Directiona: Unknown Gissymbol: POG

Site id: CAOG11000213894

Map ID: 161

District nun: 1 Api number: 03719177
Blm well: N Redrill can: Not Reported

Dryhole: N Well status: F Operator name: Thomas F. Joyce

County name: Los Angeles Fieldname: Los Angeles City

Area name: Any Area Section: 22
Township: 01S Range: 13W

Base meridian: SB Elevation: Not Reported

Locationde: Not Reported Gissourcec: hud

Comments: Not Reported

Leasename: Not Reported Wellnumber: 2
Epawell: N Hydraulica: N

Confidenti: N Spuddate: Not Reported

Welldeptha: 0
Redrillfoo: 0

Abandonedd: Not Reported Completion: Not Reported

Directiona: Unknown Gissymbol: POG

Site id: CAOG11000213927

Map ID: 162

District nun: 1 Api number: 03719142
Blm well: N Redrill can: Not Reported

Dryhole: N Well status: I Operator name: C. C. Harris Oil Co.

County name: Los Angeles Fieldname: Los Angeles City

Area name: Any Area Section: 21
Township: 01S Range: 13W

Base meridian: SB Elevation: Not Reported

Locationde: Not Reported
Gissourcec: hud

Comments: Not Reported
Leasename: Not Reported Wellnumber: 64

Epawell: N Hydraulica: N

Confidenti: N Spuddate: Not Reported

Welldeptha: 0
Redrillfoo: 0

Abandonedd: Not Reported Completion: Not Reported

Directiona: Unknown Gissymbol: POG
Site id: CAOG11000213892

Map ID: 163

District nun: 1 Api number: 03725442
Blm well: N Redrill can: Not Reported
Dryhole: N Well status: B

Operator name: C. C. Harris Oil Co.

County name: Los Angeles Fieldname: Los Angeles City

Area name: Any Area Section: 21
Township: 01S Range: 13W

Base meridian: SB Elevation: Not Reported

Locationde: Not Reported Gissourcec: hud

Comments: Not Reported

Leasename: Not Reported Wellnumber: 120 Epawell: N Hydraulica: N

Confidenti: N Spuddate: Not Reported

Welldeptha: 0
Redrillfoo: 0

Abandonedd: Not Reported Completion: Not Reported Directiona: Unknown Gissymbol: AOG

Directiona: Unknown Gissymbol: AO Site id: CAOG11000215608

Map ID: 164

District nun: 1 Api number: 03719178

Blm well: N Redrill can: Not Reported

Dryhole: N Well status: P

Operator name: Thomas F. Joyce

County name: Los Angeles Fieldname: Los Angeles City

Area name: Any Area Section: 22
Township: 01S Range: 13W

Base meridian: SB Elevation: Not Reported

Locationde: Not Reported Gissourcec: hud

Comments: Not Reported

Leasename: Not Reported Wellnumber: 3
Epawell: N Hydraulica: N

Confidenti: N Spuddate: Not Reported

Welldeptha: 0
Redrillfoo: 0

Abandonedd: Not Reported Completion: Not Reported Directiona: Unknown Gissymbol: POG

Stee ide

Site id: CAOG11000213928

Map ID: 165 District nun: 1

District nun: 1 Api number: 03719157
Blm well: N Redrill can: Not Reported

Dryhole: N Well status:

Operator name: C. C. Harris Oil Co.
County name: Los Angeles Fieldname: Los Angeles City

Area name: Any Area Section: 21
Township: 01S Range: 13W

Base meridian: SB Elevation: Not Reported

Locationde: Not Reported

Gissourcec: hud

Comments: Not Reported

Leasename:Not ReportedWellnumber:111Epawell:NHydraulica:NConfidenti:NSpuddate:Not Reported

Confidenti: N Welldeptha: 0

Redrillfoo: 0
Abandonedd: Not Reported Completion:
Directiona: Unknown Gissymbol:

Site id: CAOG11000213907

Map ID: 166

District nun: 1 Api number: 03719136
Blm well: N Redrill can: Not Reported

Dryhole: N Well status:
Operator name: C. C. Harris Oil Co.

County name: Los Angeles Fieldname: Los Angeles City

Area name: Any Area Section: 21
Township: 01S Range: 13W

Base meridian: SB Elevation: Not Reported

Locationde: Not Reported Gissourcec: hud

Comments: Not Reported

Leasename:Not ReportedWellnumber:51Epawell:NHydraulica:N

Confidenti: N Spuddate: Not Reported

Welldeptha: 0
Redrillfoo: 0

Abandonedd: Not Reported Completion: Not Reported

Directiona: Unknown Gissymbol: POG

Site id: CAOG11000213886

Map ID: 167

District nun: 1 Api number: 03725741

Blm well: N Redrill can: Not Reported

Dryhole: N Well status: B Operator name: Joe Gellen

County name: Los Angeles Fieldname: Los Angeles City

Area name: Any Area Section: 22
Township: 01S Range: 13W

Base meridian: SB Elevation: Not Reported

Locationde: Not Reported Gissourcec: hud

Comments: Not Reported
Leasename: Not Reported Wellnumber:

Leasename:Not ReportedWellnumber:1Epawell:NHydraulica:N

Confidenti: N Spuddate: Not Reported

Welldeptha: 0

Redrillfoo: 0
Abandonedd: Not Reported Completion: Not Reported

Directiona: Unknown Gissymbol: AOG
Site id: CAOG11000215906

Not Reported

POG

Map ID: 168

District nun: 1 Api number: 03725426
Blm well: N Redrill can: Not Reported
Dryhole: N Well status: B

Operator name: British Calif. Oil Co.

County name: Los Angeles Fieldname: Los Angeles City

Area name: Any Area Section: 21
Township: 01S Range: 13W

Base meridian: SB Elevation: Not Reported

Locationde: Not Reported Gissourcec: hud

Comments: Not Reported

Leasename:Not ReportedWellnumber:7Epawell:NHydraulica:N

Confidenti: N Spuddate: Not Reported

Welldeptha: 0
Redrillfoo: 0

Abandonedd: Not Reported Completion: Not Reported Directiona: Unknown Gissymbol: AOG

Directiona: Unknown Gissymbol: AOG Site id: CAOG11000215592

Map ID: 169

District nun: 1 Api number: 03719079

Blm well: N Redrill can: Not Reported

Dryhole: N Well status: P

Operator name: Nate Bray (G. N.)

County name: Los Angeles Fieldname: Los Angeles City

Area name: Any Area Section: 21
Township: 01S Range: 13W

Base meridian: SB Elevation: Not Reported

Locationde: Not Reported

Gissourcec: hud
Comments: Not Reported

Leasename: Not Reported Wellnumber: 5
Epawell: N Hydraulica: N

Confidenti: N Spuddate: Not Reported

Welldeptha: 0
Redrillfoo: 0

Abandonedd: Not Reported Completion: Not Reported Directiona: Unknown Gissymbol: POG

Step ide

Site id: CAOG11000213829

Map ID: 170 District nun: 1

District nun: 1 Api number: 03719085

Blm well: N Redrill can: Not Reported

Dryhole: N Well status:

Operator name: Nate Bray (G. N.)
County name: Los Angeles Fieldname: Los Angeles City

Area name: Any Area Section: 22
Township: 01S Range: 13W

Base meridian: SB Elevation: Not Reported

Locationde: Not Reported

Gissourcec: hud

Comments: Not Reported Leasename: Not Reported

Leasename:Not ReportedWellnumber:10Epawell:NHydraulica:N

Confidenti: N Spuddate: Not Reported

Welldeptha: 0 Redrillfoo: 0

Abandonedd: Not Reported Completion: Not Reported Directiona: Unknown Gissymbol: POG

Directiona: Unknown Gissy Site id: CAOG11000213835

Map ID: 171

District nun: 1 Api number: 03725456
Blm well: N Redrill can: Not Reported

Dryhole: N Well status: B

Operator name: C. C. Harris Oil Co.
County name: Los Angeles Fieldname: Los Angeles City

Area name: Any Area Section: 21
Township: 01S Range: 13W

Base meridian: SB Elevation: Not Reported

Locationde: Not Reported
Gissourcec: hud

Comments: Not Reported

Leasename: Not Reported Wellnumber: 109
Epawell: N Hydraulica: N

Confidenti: N Spuddate: Not Reported

Welldeptha: 0
Redrillfoo: 0

Abandonedd: Not Reported Completion: Not Reported

Directiona: Unknown Gissymbol: AOG

Site id: CAOG11000215622

Map ID: 172

District nun: 1 Api number: 03725711

Blm well: N Redrill can: Not Reported

Dryhole: N Well status: B Operator name: Humphrey Oil Co.

County name: Los Angeles Fieldname: Los Angeles City

Area name: Any Area Section: 21
Township: 01S Range: 13W

Base meridian: SB Elevation: Not Reported

Locationde: Not Reported
Gissourcec: hud

Comments: Not Reported

Leasename: Not Reported Wellnumber: 4

Epawell: N Hydraulica: N

Confidenti: N Spuddate: Not Reported Welldeptha: 0

Redrillfoo: 0
Abandonedd: Not Reported Completion: Not Reported

Directiona: Unknown Gissymbol: AOG
Site id: CAOG11000215876

Map ID: 173 District nun: 1

Blm well: Ν Dryhole: Ν

Operator name: E. A. Doran Oil Co.

County name: Los Angeles Area name: Any Area Township: 01S

SB Base meridian:

Not Reported Locationde:

Gissourcec: hud

Comments: Not Reported Leasename: Not Reported

Epawell: Ν Confidenti: Ν Welldeptha: 0

Redrillfoo:

Not Reported Abandonedd: Directiona: Unknown

Site id: CAOG11000213948 Api number:

03719198 Redrill can: Not Reported Well status:

Fieldname: Los Angeles City

Section: 21 Range: 13W

Elevation: Not Reported

Wellnumber: 6 Hydraulica: Ν

Spuddate: Not Reported

Completion: Not Reported

03700453

21

2

Ν

13W

Not Reported

Los Angeles City

Not Reported

Not Reported

Gissymbol: **POG**

Map ID: 174 District nun:

Ν Blm well: Dryhole: N

Operator name: The Geotest Co.

County name: Los Angeles Area name: Any Area

01S Township: Base meridian: SB

Locationde: Not Reported

Gissourcec: hud

Not Reported Comments: Bernard Leasename:

Wellnumber: Epawell: Ν Hydraulica: Confidenti: Ν Spuddate:

Welldeptha: 0 Redrillfoo: 0

Abandonedd: Not Reported Completion: Not Reported POG Directiona: Unknown Gissymbol:

Site id: CAOG11000200827

Map ID: 175

District nun: 1 Blm well: Ν Dryhole: Ν

Operator name: Thomas F. Joyce

County name: Los Angeles

Any Area Area name: 01S Township: Base meridian:

Not Reported Locationde:

Gissourcec: hud

Api number:

Redrill can:

Well status:

Fieldname:

Section:

Range:

Elevation:

03719179 Api number: Redrill can: Not Reported

Well status:

Fieldname: Los Angeles City

Section: 22 Range: 13W

Elevation: Not Reported

Comments: Not Reported

Leasename: Joyce Wellnumber: 4
Epawell: N Hydraulica: N

Confidenti: N Spuddate: Not Reported

Welldeptha: 0
Redrillfoo: 0

Abandonedd: Not Reported Completion: Not Reported

Directiona: Unknown Gissymbol: POG

Site id: CAOG11000213929

Map ID: 176

District nun: 1 Api number: 03719130 Blm well: N Redrill can: Not Reported

Dryhole: N Well status: P

Operator name: C. C. Harris Oil Co.
County name: Los Angeles Fieldname: Los Angeles City

Area name: Any Area Section: 21
Township: 01S Range: 13W

Base meridian: SB Elevation: Not Reported

Locationde: Not Reported Gissourcec: hud

Comments: Not Reported

Leasename:Not ReportedWellnumber:45Epawell:NHydraulica:N

Confidenti: N Spuddate: Not Reported

Welldeptha: 0
Redrillfoo: 0

Abandonedd: Not Reported Completion: Not Reported

Directiona: Unknown Gissymbol: POG

Site id: CAOG11000213880

Map ID: 177

District nun: 1 Api number: 03725710

Blm well: N Redrill can: Not Reported

Dryhole: N Well status: B Operator name: Humphrey Oil Co.

County name: Los Angeles Fieldname: Los Angeles City

Area name: Any Area Section: 21
Township: 01S Range: 13W

Base meridian: SB Elevation: Not Reported

Locationde: Not Reported Gissourcec: hud

Comments: Not Reported

Leasename:Not ReportedWellnumber:3Epawell:NHydraulica:N

Confidenti: N Spuddate: Not Reported

Welldeptha: 0
Redrillfoo: 0

Abandonedd: Not Reported Completion: Not Reported

Directiona: Unknown Gissymbol: AOG
Site id: CAOG11000215875

Map ID: 178 District nun: 1

Blm well: Ν Dryhole: Ν

Operator name: The Geotest Co.

County name: Los Angeles Any Area Area name: Township: 01S

SB Base meridian:

Not Reported Locationde:

Gissourcec: hud Comments:

Not Reported Leasename: Not Reported Ν

Epawell: Confidenti: Ν Welldeptha: 0

Redrillfoo: Abandonedd:

Not Reported Directiona: Unknown

Site id: CAOG11000200820 Api number:

03700423 Redrill can: Not Reported

Well status:

Fieldname: Los Angeles City

Section: 21 Range: 13W

Elevation: Not Reported

Wellnumber: 9 Hydraulica: Ν

Spuddate: Not Reported

Completion: Not Reported

Gissymbol: **POG**

Map ID: 179 District nun:

Ν Blm well: Dryhole: Ν

H. Rogalske Operator name: County name: Los Angeles

Area name: Any Area 01S Township: Base meridian: SB

Locationde: Not Reported

Gissourcec: hud

Not Reported Comments: Not Reported Leasename:

Epawell: Ν Confidenti: Ν

Welldeptha: 0 0 Redrillfoo:

Abandonedd: Not Reported Directiona: Unknown

Site id: CAOG11000215168

Api number:

Redrill can: Well status:

Fieldname:

Section: Range:

Not Reported Elevation:

Wellnumber: 2 Hydraulica: Ν

Spuddate: Not Reported

Completion: Not Reported

POG Gissymbol:

Map ID: 180

District nun: 1 Blm well: Ν Dryhole: Ν

Operator name: E. A. Doran Oil Co.

County name: Los Angeles Any Area Area name: 01S Township: Base meridian:

Not Reported Locationde:

Gissourcec: hud Api number:

Redrill can: Well status: 03719199 Not Reported

03723872

21

13W

Not Reported

Los Angeles City

Fieldname: Los Angeles City Section: 21

Range: 13W Elevation: Not Reported

TC4614905.5w Page 76 of 155

Comments: Not Reported

Leasename: Not Reported Wellnumber: 11 Epawell: N Hydraulica: N

Confidenti: N Spuddate: Not Reported

Welldeptha: 0
Redrillfoo: 0

Abandonedd: Not Reported Completion: Not Reported

Directiona: Unknown Gissymbol: POG

Site id: CAOG11000213949

Map ID: 181

District nun: 1 Api number: 03700424
Blm well: N Redrill can: Not Reported

Dryhole: N Well status: P Operator name: The Geotest Co.

County name: Los Angeles Fieldname: Los Angeles City

Area name: Any Area Section: 21
Township: 01S Range: 13W

Base meridian: SB Elevation: Not Reported

Locationde: Not Reported
Gissourcec: hud

Comments: Not Reported

Leasename: Not Reported Wellnumber: 10 Epawell: N Hydraulica: N

Confidenti: N Spuddate: Not Reported

Welldeptha: 0
Redrillfoo: 0

Abandonedd: Not Reported Completion: Not Reported

Directiona: Unknown Gissymbol: POG

Site id: CAOG11000200821

hud

Map ID: 182

Gissourcec:

District nun: 1 Api number: 03725401
Blm well: N Redrill can: Not Reported

Dryhole: N Well status: F Operator name: Standard Oil Co.

County name: Los Angeles Fieldname: Los Angeles City

Area name: Any Area Section: 21
Township: 01S Range: 13W

Base meridian: SB Elevation: Not Reported

Locationde: Not Reported

Comments: Not Reported

Leasename: Zobelein Wellnumber: 1

Epawell: N Hydraulica: N

Confidenti: N Spuddate: Not Reported

Welldeptha: 0

Redrillfoo: 0
Abandonedd: Not Reported Completion: Not Reported

Directiona: Unknown Gissymbol: POG
Site id: CAOG11000215567

Api number:

Redrill can:

Well status:

Fieldname:

Api number:

Redrill can:

Well status:

Fieldname:

Wellnumber:

Hydraulica:

Spuddate:

Section:

Range:

Map ID: 183 District nun:

1 Blm well: Ν

Dryhole: Ν Operator name: C. C. Harris Oil Co.

County name: Los Angeles

Any Area Area name: Township: 01S

SB Base meridian:

Not Reported Locationde:

Gissourcec: hud

Comments: Not Reported Leasename: Not Reported Epawell: Ν

Confidenti: Ν Welldeptha: 0

Redrillfoo:

Not Reported Abandonedd: Directiona: Unknown

Site id: CAOG11000213903

Elevation:

Wellnumber: 85 Hydraulica: Ν

Spuddate: Not Reported

03719153

21

13W

Not Reported

Los Angeles City

Not Reported

03719148

21

73

Ν

13W

Not Reported

Los Angeles City

Not Reported

Not Reported

Completion: Not Reported

Gissymbol: **POG**

Map ID: 184 District nun:

Ν Blm well: Dryhole: N

C. C. Harris Oil Co. Operator name:

County name: Los Angeles

Area name: Any Area Section: 01S Township: Range: Elevation:

Base meridian: SB

Locationde: Not Reported

Gissourcec: hud

Not Reported Comments: Not Reported Leasename: Epawell: Ν

Confidenti: Ν Welldeptha: 0

Redrillfoo: 0

Abandonedd: Not Reported Directiona: Unknown

Site id: CAOG11000213898

Completion: Not Reported

POG Gissymbol:

Map ID: 185

District nun: 03719180 1 Api number: Blm well: Ν Redrill can: Not Reported Dryhole: Ν Well status:

Operator name: Thomas F. Joyce

County name: Los Angeles Fieldname: Los Angeles City

Any Area Area name: Section: 22 01S Township: Range: 13W Elevation: Not Reported

Base meridian: Not Reported Locationde:

Gissourcec: hud

Comments: Not Reported

Leasename:JoyceWellnumber:5Epawell:NHydraulica:N

Confidenti: N Spuddate: Not Reported

Welldeptha: 0
Redrillfoo: 0

Abandonedd: Not Reported Completion: Not Reported

Directiona: Unknown Gissymbol: POG

Site id: CAOG11000213930

Map ID: 186

District nun: 1 Api number: 03725427 Blm well: N Redrill can: Not Reported

Dryhole: N Well status: B

Operator name: British Calif. Oil Co.
County name: Los Angeles Fieldname: Los Angeles City

Area name: Any Area Section: 21
Township: 01S Range: 13W

Base meridian: SB Elevation: Not Reported

Locationde: Not Reported Gissourcec: hud

Gissourcec: hud
Comments: Not Reported

Leasename: Not Reported Wellnumber: 2

Epawell: N Hydraulica: N Confidenti: N Spuddate: Not Reported

Welldeptha: 0
Redrillfoo: 0

Abandonedd: Not Reported Completion: Not Reported

Directiona: Unknown Gissymbol: AOG

Site id: CAOG11000215593

Map ID: 187

District nun: 1 Api number: 03725953
Blm well: N Redrill can: Not Reported

Dryhole: N Well status: B Operator name: Oceanic Oil Co.

County name: Los Angeles Fieldname: Los Angeles City

Area name: Any Area Section: 21
Township: 01S Range: 13W

Base meridian: SB Elevation: Not Reported

Locationde: Not Reported
Gissourcec: hud

Comments: Not Reported

Leasename:Not ReportedWellnumber:1Epawell:NHydraulica:N

Confidenti: N Spuddate: Not Reported

Welldeptha: 0

Redrillfoo: 0
Abandonedd: Not Reported Completion: Not Reported

Directiona: Unknown Gissymbol: AOG
Site id: CAOG11000216118

Map ID: 188

District nun: 1 Api number: 03723871

Blm well: N Redrill can: Not Reported

Dryhole: N Well status: P

Operator name: H. Rogalske

County name: Los Angeles Fieldname: Los Angeles City

Area name: Any Area Section: 22
Township: 01S Range: 13W
Base meridian: SB Elevation: Not Reported

Base meridian: SB Elevation:
Locationde: Not Reported

Gissourcec: hud

Comments: Not Reported

Leasename:Not ReportedWellnumber:1Epawell:NHydraulica:N

Confidenti: N Spuddate: Not Reported Welldeptha: 0

Welldeptha: 0 Redrillfoo: 0

Abandonedd: Not Reported Completion: Not Reported Directiona: Unknown Gissymbol: POG

Site id: CAOG11000215167 Gissymbol:

Map ID: 189

District nun: 1 Api number: 03725955

Blm well: N Redrill can: Not Reported

Dryhole: N Well status: B

Operator name: Oceanic Oil Co.

County name: Los Angeles Fieldname: Los Angeles City

Area name: Any Area Section: 21
Township: 01S Range: 13W

Base meridian: SB Elevation: Not Reported

Locationde: Not Reported Gissourcec: hud

Comments: Not Reported

Leasename: Not Reported Wellnumber: 2
Epawell: N Hydraulica: N

Confidenti: N Spuddate: Not Reported Welldeptha: 0

Welldeptha: 0 Redrillfoo: 0

Abandonedd: Not Reported Completion: Not Reported Directiona: Unknown Gissymbol: AOG

Site id: CAOG11000216120

Map ID: 190 District nun: 1

District nun: 1 Api number: 03725447

Blm well: N Redrill can: Not Reported

Dryhole: N Well status:

Operator name: C. C. Harris Oil Co.
County name: Los Angeles Fieldname: Los Angeles City

Area name: Any Area Section: 21
Township: 01S Range: 13W

Base meridian: SB Elevation: Not Reported

Locationde: Not Reported

Gissourcec: hud

Spuddate:

Comments: Not Reported

Leasename: Not Reported Wellnumber: 118 Epawell: Ν Hydraulica: Not Reported

Confidenti: Ν 0 Welldeptha: Redrillfoo: 0

Not Reported Abandonedd: Completion: Not Reported Directiona: Unknown Gissymbol: AOG

Site id: CAOG11000215613

Map ID: 191

District nun: 03719197 Api number: 1 Blm well: Ν Redrill can: Not Reported

Dryhole: Well status: Ν Operator name: E. A. Doran Oil Co.

County name: Los Angeles Fieldname: Los Angeles City

Area name: Any Area Section: 22 Township: 01S Range: 13W

Base meridian: SB Elevation: Not Reported

Locationde: Not Reported Gissourcec: hud

Comments: Not Reported 5-1

Leasename: Not Reported Wellnumber: Hydraulica: Epawell: Ν Ν

Confidenti: Ν Spuddate: Not Reported

Welldeptha: 0 Redrillfoo: 0

Abandonedd: Not Reported Completion: Not Reported

Unknown POG Directiona: Gissymbol: CAOG11000213947 Site id:

Comments:

Map ID: 192 District nun: 1 Api number: 03725439 Blm well: Redrill can: Not Reported Ν

Dryhole: Well status: В

C. C. Harris Oil Co. Operator name: County name: Los Angeles Fieldname: Los Angeles City

Area name: Any Area Section: 13W Township: 01S Range:

SB Elevation: Not Reported Base meridian:

Locationde: Not Reported

Gissourcec: hud

Not Reported Wellnumber: Leasename: 119

Not Reported

Epawell: Ν Hydraulica:

Confidenti: Ν Spuddate: Not Reported Welldeptha: 0

Redrillfoo: Abandonedd: Not Reported Completion: Not Reported

Directiona: Unknown Gissymbol: AOG Site id: CAOG11000215605

Map ID: 193 District nun: 1

Blm well: Ν Dryhole: Ν

Operator name: C. C. Harris Oil Co.

County name: Los Angeles

Area name: Any Area Township: 01S SB

Base meridian: Not Reported Locationde:

Gissourcec: hud

Comments: Not Reported Leasename: Not Reported

Epawell: Ν Confidenti: Ν

Welldeptha: 0 Redrillfoo:

Not Reported Abandonedd: Directiona: Unknown

Site id: CAOG11000215614

Map ID: 194 District nun: Ν Blm well: Dryhole: N

C. C. Harris Oil Co. Operator name:

County name: Los Angeles

Area name: Any Area 01S Township: Range: Base meridian: SB

Locationde:

Not Reported

Gissourcec: hud

Not Reported Comments: Not Reported Leasename:

Epawell: Ν Confidenti: Ν

Welldeptha: 0 Redrillfoo: 0

Abandonedd: Not Reported Completion: Directiona: Unknown Gissymbol:

Site id: CAOG11000215617

Map ID: 195 1

District nun: Blm well: Ν Dryhole: Ν

Operator name: C. C. Harris Oil Co.

County name: Los Angeles

Any Area Area name: 01S Township: Base meridian:

Not Reported Locationde:

Gissourcec: hud Api number: 03725448 Redrill can: Not Reported

Well status:

Fieldname: Los Angeles City

Section: 21 Range: 13W

Elevation: Not Reported

Wellnumber: 108 Hydraulica: Ν

Spuddate:

Not Reported

Completion: Not Reported

Gissymbol:

AOG

03725451 Api number: Redrill can: Not Reported

Well status:

Fieldname: Los Angeles City

Section: 21 13W

Not Reported Elevation:

Wellnumber: 106 Hydraulica: Ν

Not Reported Spuddate:

Not Reported

Api number:

Redrill can:

Well status:

Fieldname:

Section:

Range:

Elevation:

AOG

21

13W

03719143

Not Reported

Los Angeles City

Not Reported

Comments: Not Reported

Leasename: Not Reported Wellnumber: 67 Epawell: Ν Hydraulica: Ν

Confidenti: Ν Spuddate: Not Reported

0 Welldeptha: Redrillfoo: 0

Not Reported Abandonedd: Completion: Not Reported

Directiona: Unknown Gissymbol: POG

Site id: CAOG11000213893

Map ID: 196

District nun: 03719192 Api number: 1 Blm well: Ν Redrill can: Not Reported

Dryhole: Well status: Ν

Operator name: E. A. Doran Oil Co. County name: Los Angeles Fieldname: Los Angeles City

Area name: Any Area Section: 21 Township: 01S Range: 13W

Base meridian: SB Elevation: Not Reported

Locationde: Not Reported Gissourcec: hud

Comments: Not Reported

Leasename: Not Reported Wellnumber: 1-1 Epawell: Ν Hydraulica: Ν

Confidenti: Ν Spuddate: Not Reported

Welldeptha: 0 Redrillfoo: 0

Abandonedd: Not Reported Completion: Not Reported

POG Directiona: Unknown Gissymbol:

CAOG11000213942 Site id:

Map ID: 197

hud

Operator name:

Gissourcec:

District nun: 1 Api number: 03725428 Blm well: Redrill can: Not Reported Ν

Dryhole: Well status: В Ν British Calif. Oil Co.

County name: Los Angeles Fieldname: Los Angeles City

Area name: Any Area Section: 13W Township: 01S Range:

SB Elevation: Not Reported Base meridian:

Locationde: Not Reported

Not Reported Comments:

Wellnumber: Leasename: Not Reported 5 Epawell: Ν Hydraulica: Ν

Confidenti: Ν Spuddate: Not Reported

Welldeptha: 0 Redrillfoo:

Abandonedd: Not Reported Completion: Not Reported Directiona:

Unknown Gissymbol: AOG Site id: CAOG11000215594

Map ID: 198

District nun: 1 Api number: 03726081

Blm well: N Redrill can: Not Reported

Dryhole: N Well status: B

Operator name: Tyler Oil Co.

County name: Los Angeles Fieldname: Los Angeles City

Area name:Any AreaSection:21Township:01SRange:13WBase meridian:SBElevation:Not Reported

Locationde: Not Reported

Gissourcec: hud

Comments: Not Reported

Leasename: Not Reported Wellnumber: 1
Epawell: N Hydraulica: N

Confidenti: N Spuddate: Not Reported

Welldeptha: 0
Redrillfoo: 0

Abandonedd: Not Reported Completion: Not Reported Directiona: Unknown Gissymbol: AOG

Site id: CAOG11000216245

Map ID: 199

District nun: 1 Api number: 03719025
Blm well: N Redrill can: Not Reported
Dryhole: N Well status: P

Operator name: PAMC, Ltd.

County name: Los Angeles Fieldname: Los Angeles City

Area name: Any Area Section: 21
Township: 01S Range: 13W
Base meridian: SB Elevation: 343.355

Locationde: Not Reported

Gissourcec: gps Comments: 42207148.ssf

Leasename: A. F. Hodges Wellnumber: 4
Epawell: N Hydraulica: N

Confidenti: N Spuddate: Not Reported Welldeptha: 0

Redrillfoo: 0

Abandonedd: Not Reported Completion: Not Reported Directiona: Unknown Gissymbol: POG

Site id: CAOG11000192972

Map ID: 200

hud

Gissourcec:

District nun: 1 Api number: 03719201
Blm well: N Redrill can: Not Reported

Dryhole: N Well status:

Operator name: E. A. Doran Oil Co.
County name: Los Angeles Fieldname: Los Angeles City

Area name: Any Area Section: 21
Township: 01S Range: 13W

Base meridian: SB Elevation: Not Reported

Locationde: Not Reported

Comments: Not Reported

Leasename: Not Reported Wellnumber: 14 Epawell: Ν Hydraulica: Ν

Confidenti: Not Reported Ν Spuddate:

0 Welldeptha: Redrillfoo: 0

Not Reported Abandonedd: Completion: Not Reported

Directiona: Unknown Gissymbol: POG

Site id: CAOG11000213951

Map ID: 201

District nun: 03725443 Api number: 1 Blm well: Ν Redrill can: Not Reported

Dryhole: Well status: В Ν

Operator name: C. C. Harris Oil Co. County name: Los Angeles Fieldname: Los Angeles City

Area name: Any Area Section: 21 Township: 01S Range: 13W

Base meridian: SB Elevation: Not Reported

Locationde: Not Reported

Gissourcec: hud Comments: Not Reported

117 Leasename: Not Reported Wellnumber:

Hydraulica: Epawell: Ν Confidenti: Ν Spuddate: Not Reported

Welldeptha: 0 Redrillfoo: 0

Abandonedd: Not Reported Completion: Not Reported

AOG Directiona: Unknown Gissymbol:

CAOG11000215609 Site id:

hud

Map ID: 202

Gissourcec:

District nun: 1 Api number: 03719200 Blm well: Redrill can: Not Reported Ν

Dryhole: Well status: Ν E. A. Doran Oil Co. Operator name:

County name: Los Angeles Fieldname: Los Angeles City

Area name: Any Area Section: 13W Township: 01S Range:

SB Elevation: Not Reported Base meridian:

Locationde: Not Reported

Not Reported Comments:

Wellnumber: Leasename: Not Reported 13 Epawell: Ν Hydraulica:

Confidenti: Ν Spuddate: Not Reported

Welldeptha: 0

Redrillfoo: Abandonedd: Not Reported Completion: Not Reported

Directiona: Unknown Gissymbol: **POG** Site id: CAOG11000213950

Map ID: 203

District nun: 1 Api number: 03725954 Blm well: Ν Redrill can: Not Reported Dryhole: Ν Well status:

Oceanic Oil Co. Operator name:

County name: Los Angeles Fieldname: Los Angeles City

Any Area Area name: Section: 21 Township: 01S Range: 13W Not Reported

SB Elevation: Base meridian:

Not Reported Locationde: Gissourcec: hud

Comments: Not Reported

Leasename: Not Reported Wellnumber: 3 Epawell: Ν Hydraulica: Ν

Confidenti: Ν Spuddate: Not Reported

Welldeptha: 0 Redrillfoo:

Not Reported Completion: Not Reported Abandonedd: AOG

Gissymbol: Directiona: Unknown Site id: CAOG11000216119

Map ID: 204

Gissourcec:

03725450 District nun: Api number: Ν Redrill can: Not Reported Blm well: Dryhole: N Well status:

C. C. Harris Oil Co. Operator name:

County name: Los Angeles Fieldname: Los Angeles City

Area name: Any Area Section: 21 01S Township: Range: 13W

Base meridian: Not Reported SB Elevation:

Locationde: Not Reported

Not Reported Comments: Not Reported Wellnumber: 107 Leasename:

Epawell: Ν Hydraulica: Ν Confidenti: Ν

Spuddate: Not Reported Welldeptha: 0 Redrillfoo: 0

Abandonedd: Not Reported Completion: Not Reported

AOG Directiona: Unknown Gissymbol: Site id: CAOG11000215616

hud

Map ID: 205 District nun: 1

03719147 Api number: Blm well: Ν Redrill can: Not Reported

Dryhole: Well status: Ν

Operator name: C. C. Harris Oil Co. County name: Los Angeles Fieldname: Los Angeles City

Any Area Area name: Section: 21 01S Township: Range: 13W

Base meridian: Elevation: Not Reported

Not Reported Locationde:

Gissourcec: hud

Comments: Not Reported

Leasename: Not Reported Wellnumber: 72 Epawell: Ν Hydraulica:

Confidenti: Not Reported Ν Spuddate:

0 Welldeptha: Redrillfoo: 0

Not Reported Abandonedd: Completion: Not Reported POG

Directiona: Unknown Gissymbol: Site id: CAOG11000213897

Map ID: 206

District nun: 03725632 Api number: 1 Blm well: Ν Redrill can: Not Reported

Dryhole: Well status: В Ν

Operator name: E. A. Doran Oil Co. County name: Los Angeles Fieldname: Los Angeles City

Area name: Any Area Section: 21 Township: 01S Range: 13W

Base meridian: SB Elevation: Not Reported

Locationde: Not Reported

Gissourcec: hud Comments: Not Reported

2 Leasename: Mc Cue Wellnumber: Hydraulica: Ν Epawell: Ν

Confidenti: Ν Spuddate: Not Reported

Welldeptha: 0 Redrillfoo: 0

Abandonedd: Not Reported Completion: Not Reported

AOG Directiona: Unknown Gissymbol:

CAOG11000215798 Site id:

Map ID: 207

District nun: 1 Api number: 03719012 Blm well: Redrill can: Not Reported Ν

Dryhole: Well status: Ν Carl B. Breig Operator name:

County name: Los Angeles Fieldname: Los Angeles City

Area name: Any Area Section: 13W Township: 01S Range:

SB Elevation: Not Reported Base meridian:

Locationde: Not Reported Gissourcec: hud

Not Reported Comments: Not Reported Wellnumber: Leasename:

Epawell: Ν Hydraulica:

Confidenti: Ν Spuddate: Not Reported

Welldeptha: 0

Redrillfoo: Abandonedd: Not Reported Completion: Not Reported

Directiona: Unknown Gissymbol: **POG** Site id: CAOG11000213802

Map ID: 208

District nun: 1 Api number: 03700425

Blm well: N Redrill can: Not Reported

Dryhole: N Well status: P

Operator name: The Geotest Co.

County name: Los Angeles Fieldname: Los Angeles City

Area name: Any Area Section: 21
Township: 01S Range: 13W

Base meridian: SB Elevation:

Locationde: Not Reported Gissourcec: hud

Comments: Not Reported

Leasename:BernardWellnumber:1Epawell:NHydraulica:N

Confidenti: N Spuddate: Not Reported

Welldeptha: 0
Redrillfoo: 0

Abandonedd: Not Reported Completion: Not Reported

Directiona: Unknown Gissymbol: POG

Site id: CAOG11000200822

Map ID: 209

District nun: 1 Api number: 03725431

Blm well: N Redrill can: Not Reported

Dryhole: N Well status: B

Operator name: British Calif. Oil Co.

County name: Los Angeles Fieldname: Los Angeles City

Area name: Any Area Section: 21
Township: 01S Range: 13W

Base meridian: SB Elevation: Not Reported

Locationde: Not Reported Gissourcec: hud

Comments: Not Reported

Leasename: Not Reported Wellnumber: 4
Epawell: N Hydraulica: N

Confidenti: N Spuddate: Not Reported Welldeptha: 0

Redrillfoo: 0

Abandonedd: Not Reported Completion: Not Reported Directiona: Unknown Gissymbol: AOG

Site id: CAOG11000215597

Map ID: 210

District nun: 1 Api number: 03725430 Blm well: N Redrill can: Not Reported

Dryhole: N Well status:

Operator name: British Calif. Oil Co.
County name: Los Angeles Fieldname: Los Angeles City

Area name: Any Area Section: 21
Township: 01S Range: 13W

Base meridian: SB Elevation: Not Reported

Locationde: Not Reported

Gissourcec: hud

Not Reported

Comments: Not Reported

Leasename:Not ReportedWellnumber:3Epawell:NHydraulica:N

Confidenti: N Spuddate: Not Reported

Welldeptha: 0 Redrillfoo: 0

Abandonedd: Not Reported Completion: Not Reported

Directiona: Unknown Gissymbol: AOG

Site id: CAOG11000215596

Map ID: 211

District nun: 1 Api number: 03706425
Blm well: N Redrill can: Not Reported

Dryhole: N Well status: P

Operator name: Dept. of Conservation

County name: Los Angeles Fieldname: Los Angeles City

Area name:Any AreaSection:21Township:01SRange:13WBase meridian:SBElevation:407.99

Locationde: Not Reported

Gissourcec: gps

Comments: 42206108.ssf

Leasename:L.A.Wellnumber:1Epawell:NHydraulica:N

Confidenti: N Spuddate: Not Reported

Welldeptha: 0
Redrillfoo: 0

Abandonedd: Not Reported Completion: Not Reported

Directiona: Unknown Gissymbol: POG

Site id: CAOG11000189658

Map ID: 212

District nun: 1 Api number: 03716584
Blm well: N Redrill can: Not Reported

Dryhole: N Well status: F Operator name: Chevron U.S.A. Inc.

County name: Los Angeles Fieldname: Los Angeles City

Area name: Any Area Section: 21
Township: 01S Range: 13W

Base meridian: SB Elevation: Not Reported

Locationde: Not Reported
Gissourcec: hud

Comments: Not Reported

Leasename:Core HoleWellnumber:TWOEpawell:NHydraulica:N

Confidenti: N Spuddate: Not Reported

Welldeptha: 0
Redrillfoo: 0

Abandonedd: Not Reported Completion: Not Reported

Directiona: Unknown Gissymbol: PDH Site id: CAOG11000211743

Map ID: 213 District nun: 1

Blm well: Ν Dryhole: Ν

Operator name: E. A. Doran Oil Co.

County name: Los Angeles Area name: Any Area Township: 01S

SB Base meridian:

Not Reported Locationde:

Gissourcec: hud

Comments: Not Reported Leasename: Mc Cue

Epawell: Ν Confidenti: Ν

Welldeptha: 0 Redrillfoo:

Not Reported Abandonedd: Directiona: Unknown

Site id: CAOG11000215801 Api number:

03725635 Redrill can: Not Reported

Well status:

Fieldname: Los Angeles City

Section: 21 Range: 13W

Elevation: Not Reported

Wellnumber: 3 Hydraulica: Ν

Spuddate: Not Reported

Completion: Not Reported

Gissymbol: AOG

Map ID: 214

District nun: Ν Redrill can: Blm well: Dryhole: N Well status:

Operator name: Murrietta

County name: Los Angeles Area name: Any Area

01S Township: Base meridian: SB

Locationde: Not Reported

Gissourcec: hud

Not Reported Comments: Not Reported Leasename:

Epawell: Ν

Confidenti: Ν Welldeptha: 0 Redrillfoo: 0

Abandonedd: Not Reported Directiona: Unknown

Site id: CAOG11000216102 Api number:

Api number:

Redrill can:

Well status:

Fieldname: Los Angeles City

03725937

Not Reported

Section: 21 Range: 13W

Not Reported Elevation:

Wellnumber: 3

Hydraulica: Ν

Spuddate: Not Reported

Completion: Not Reported

AOG Gissymbol:

Map ID: 215 District nun:

1 Blm well: Ν Dryhole: Ν

Operator name: E. A. Doran Oil Co.

County name: Los Angeles Fieldname: Los Angeles City Any Area Area name: Section: 21 01S Township: Range: 13W

Base meridian: Not Reported Locationde:

Gissourcec: hud Elevation: Not Reported

03719186

Not Reported

Comments: Not Reported

Leasename:MurrietaWellnumber:1Epawell:NHydraulica:N

Confidenti: N Spuddate: Not Reported

Welldeptha: 0
Redrillfoo: 0

Abandonedd: Not Reported Completion: Not Reported

Directiona: Unknown Gissymbol: POG

Site id: CAOG11000213936

Map ID: 216

District nun: 1 Api number: 03725936
Blm well: N Redrill can: Not Reported

Dryhole: N Well status: B Operator name: Murrietta

Operator name: Murrietta
County name: Los Angeles Fieldname: Los Angeles City

Area name: Any Area Section: 21
Township: 01S Range: 13W

Base meridian: SB Elevation: Not Reported

Locationde: Not Reported

Gissourcec: hud
Comments: Not Reported

Leasename: Not Reported Wellnumber: 2

Epawell: N Hydraulica: N Confidenti: N Spuddate: Not Reported

Welldeptha: 0
Redrillfoo: 0

Abandonedd: Not Reported Completion: Not Reported

Directiona: Unknown Gissymbol: AOG

Site id: CAOG11000216101

Map ID: 217

District nun: 1 Api number: 03716585

Blm well: N Redrill can: Not Reported

Dryhole: N Well status: I Operator name: Chevron U.S.A. Inc.

County name: Los Angeles Fieldname: Los Angeles City

Area name: Any Area Section: 21
Township: 01S Range: 13W

Base meridian: SB Elevation: Not Reported

Locationde: Not Reported
Gissourcec: hud

Comments: Not Reported
Leasename: Core Hole Wellnumber: THREE

Leasename:Core HoleWellnumber:THREEEpawell:NHydraulica:N

Confidenti: N Spuddate: Not Reported

Welldeptha: 0
Redrillfoo: 0

Abandonedd: Not Reported Completion: Not Reported

Directiona: Unknown Gissymbol: PDH Site id: CAOG11000211744

Api number:

Redrill can:

Well status:

Spuddate:

Elevation:

03706476

Not Reported

Not Reported

Not Reported

Not Reported

Map ID: 218

District nun: 1
Blm well: N
Dryhole: N

Operator name: Dept. of Conservation

County name: Los Angeles Fieldname: Los Angeles City

Area name: Any Area Section: 21
Township: 01S Range: 13W
Base meridian: SB Elevation: 411.259

Locationde: Not Reported

Gissourcec: gps

Comments: 42206108.ssf

Leasename:L.A.Wellnumber:2Epawell:NHydraulica:N

Confidenti: N
Welldeptha: 0

Redrillfoo: 0

Abandonedd: Not Reported Completion: Not Reported Directiona: Unknown Gissymbol: POG

Site id: CAOG11000189700

Map ID: 219

District nun: 1 Api number: 03725523

Blm well: N Redrill can: Not Reported

Dryhole: N Well status: B

Operator name: Chas. V. Hall County name: Los Angeles

County name:Los AngelesFieldname:Los Angeles CityArea name:Any AreaSection:21Township:01SRange:13W

Base meridian: SB

Locationde: Not Reported

Gissourcec: hud
Comments: Not Reported

Leasename: Not Reported Wellnumber: 1
Epawell: N Hydraulica: N

Confidenti: N Spuddate: Welldeptha: 0

Welldeptha: 0 Redrillfoo: 0

Abandonedd: Not Reported Completion: Not Reported Directiona: Unknown Gissymbol: AOG

Site id: CAOG11000215689

Map ID: 220

District nun: 1 Api number: 03725444

Blm well: N Redrill can: Not Reported

Dryhole: N Well status: B

Operator name: C. C. Harris Oil Co.

County name: Los Angeles Fieldname: Los Angeles City

Area name:Any AreaSection:21Township:01SRange:13WBase meridian:SBElevation:Not Reported

Locationde: Not Reported

Gissourcec: hud

Comments: Not Reported

Leasename: Not Reported Wellnumber: 115 Epawell: N Hydraulica: N

Confidenti: N Spuddate: Not Reported

Welldeptha: 0 Redrillfoo: 0

Abandonedd: Not Reported Completion: Not Reported

Directiona: Unknown Gissymbol: AOG

Site id: CAOG11000215610

Map ID: 221

District nun: 1 Api number: 03719078
Blm well: N Redrill can: Not Reported

Dryhole: N Well status: P

Operator name: Nate Bray (G. N.)
County name: Los Angeles Fieldname: Los Angeles City

Area name: Any Area Section: 21
Township: 01S Range: 13W

Base meridian: SB Elevation: Not Reported

Locationde: Not Reported Gissourcec: hud

Comments: Not Reported

Leasename:Not ReportedWellnumber:4Epawell:NHydraulica:N

Confidenti: N Spuddate: Not Reported

Welldeptha: 0
Redrillfoo: 0

Abandonedd: Not Reported Completion: Not Reported

Directiona: Unknown Gissymbol: POG

Site id: CAOG11000213828

Map ID: 222

District nun: 1 Api number: 03719024
Blm well: N Redrill can: Not Reported

Dryhole: N Well status: F Operator name: First Chinese Bapt. Church

County name: Los Angeles Fieldname: Los Angeles City

Area name: Any Area Section: 21
Township: 01S Range: 13W
Base meridian: SB Elevation: 350.122

Locationde: Not Reported

Gissourcec: gps

Comments: 42207148.ssf
Leasename: A. F. Hodges Wellnumber: 3
Epawell: N Hydraulica: N

Confidenti: N Spuddate: Not Reported

Welldeptha: 0
Redrillfoo: 0

Abandonedd: Not Reported Completion: Not Reported

Directiona: Unknown Gissymbol: POG Site id: CAOG11000192971

Map ID: 223

District nun: 1 Api number: 03725935 Blm well: Ν Redrill can: Not Reported Dryhole: Ν Well status:

Operator name: Murrietta

County name: Los Angeles Fieldname: Los Angeles City

Any Area Area name: Section: 21 Township: 01S Range: 13W

SB Elevation: Not Reported Base meridian:

Not Reported Locationde: Gissourcec: hud

Comments: Not Reported

Leasename: Not Reported Wellnumber: Epawell: Ν Hydraulica: Ν

Confidenti: Ν Spuddate: Not Reported

Welldeptha: 0 Redrillfoo:

Not Reported Completion: Not Reported Abandonedd: Gissymbol: Directiona: Unknown AOG

CAOG11000216100 Site id:

Map ID: 224

03725452 District nun: Api number: Ν Redrill can: Not Reported Blm well: Dryhole: N Well status:

C. C. Harris Oil Co. Operator name:

County name: Los Angeles Fieldname: Los Angeles City

Area name: Any Area Section: 21 01S Township: Range: 13W

Base meridian: Not Reported SB Elevation:

Locationde: Not Reported

Gissourcec: hud

Not Reported Comments: Not Reported Leasename:

Wellnumber: 105 Epawell: Ν Hydraulica: Ν Confidenti: Ν Spuddate: Not Reported

Welldeptha: 0 Redrillfoo: 0

Gissourcec:

Abandonedd: Not Reported Completion: Not Reported AOG Directiona: Unknown Gissymbol:

Site id: CAOG11000215618

Map ID: 225 District nun: 1 Api number: 03719151 Blm well: Ν Redrill can: Not Reported

Dryhole: Ν Well status: Operator name: C. C. Harris Oil Co.

hud

County name: Los Angeles Fieldname: Los Angeles City

Any Area Area name: Section: 22 01S Township: Range: 13W

Base meridian: Elevation: Not Reported

Not Reported Locationde:

Comments: Not Reported Leasename:

Not Reported Wellnumber: 81 Epawell: Ν Hydraulica:

Confidenti: Not Reported Ν Spuddate:

0 Welldeptha: Redrillfoo: 0

Not Reported Abandonedd: Completion: Not Reported

Directiona: Unknown Gissymbol: POG

Site id: CAOG11000213901

Map ID: 226

District nun: 03719181 Api number: 1 Blm well: Ν Redrill can: Not Reported

Dryhole: Well status: Ν Operator name: E. A. Doran Oil Co.

County name: Los Angeles Fieldname: Los Angeles City

Area name: Any Area Section: 21 Township: 01S Range: 13W

Base meridian: SB Elevation: Not Reported

Locationde: Not Reported Gissourcec:

hud

hud

Comments: Not Reported

Leasename: Back Wellnumber: Hydraulica: Epawell: Ν Ν

Confidenti: Ν Spuddate: Not Reported

Welldeptha: 0 Redrillfoo: 0

Abandonedd: Not Reported Completion: Not Reported

POG Directiona: Unknown Gissymbol:

CAOG11000213931 Site id:

Map ID: 227

Operator name:

Gissourcec:

District nun: 1 Api number: 03725476 Blm well: Redrill can: Not Reported Ν

Dryhole: Well status: В Ν C. C. Harris Oil Co.

County name: Los Angeles Fieldname: Los Angeles City

Area name: Any Area Section: 13W Township: 01S Range:

SB Elevation: Not Reported Base meridian:

Locationde: Not Reported

Not Reported Comments: Wellnumber: Leasename: Not Reported 84

Epawell: Ν Hydraulica:

Confidenti: Ν Spuddate: Not Reported

Welldeptha: 0

Redrillfoo: Abandonedd: Not Reported Completion: Not Reported

Directiona: Unknown Gissymbol: AOG Site id: CAOG11000215642

Map ID: 228

District nun: 1 Api number: 03723883

Blm well: N Redrill can: Not Reported

Dryhole: N Well status: P

Operator name: Kenneth & Katherine Manley

County name: Los Angeles Fieldname: Los Angeles City

Area name: Any Area Section: 21
Township: 01S Range: 13W

Base meridian: SB Elevation: Not Reported

Locationde: Not Reported

Gissourcec: hud
Comments: Not Reported

Leasename:LappWellnumber:Epawell:NHydraulica:

Epawell: N Hydraulica: N Confidenti: N Spuddate: Not Reported

Welldeptha: 0
Redrillfoo: 0

Abandonedd: Not Reported Completion: Not Reported

Directiona: Unknown Gissymbol: POG Site id: CAOG11000215179

Map ID: 229

District nun: 1 Api number: 03725709

Blm well: N Redrill can: Not Reported

Dryhole: N Well status: B

Operator name: Humphrey Oil Co.

County name: Los Angeles Fieldname: Los Angeles City

Area name: Any Area Section: 21
Township: 01S Range: 13W

Base meridian: SB Elevation: Not Reported

Locationde: Not Reported Gissourcec: hud

Comments: Not Reported

Leasename:Not ReportedWellnumber:2Epawell:NHydraulica:N

Confidenti: N Spuddate: Not Reported Welldeptha: 0

Redrillfoo: 0

Abandonedd: Not Reported Completion: Not Reported Directiona: Unknown Gissymbol: AOG

Site id: CAOG11000215874

Map ID: 230

District nun: 1 Api number: 03725959
Blm well: N Redrill can: Not Reported

Dryhole: N Well status: E

Operator name: Oceanic Oil Co.
County name: Los Angeles Fieldname: Los Angeles City

Area name: Any Area Section: 21
Township: 01S Range: 13W

Base meridian: SB Elevation: Not Reported

Locationde: Not Reported

Gissourcec: hud

Comments: Not Reported Leasename: Not Reported

Leasename:Not ReportedWellnumber:4Epawell:NHydraulica:N

Confidenti: N Spuddate: Not Reported

Welldeptha: 0 Redrillfoo: 0

Abandonedd: Not Reported Completion: Not Reported

Directiona: Unknown Gissymbol: AOG

Site id: CAOG11000216124

Map ID: 231

District nun: 1 Api number: 03726082
Blm well: N Redrill can: Not Reported

Dryhole: N Well status: B Operator name: Tyler Oil Co.

Operator name: Tyler Oil Co.
County name: Los Angeles Fieldname: Los Angeles City

Area name: Any Area Section: 21
Township: 01S Range: 13W

Base meridian: SB Elevation: Not Reported

Locationde: Not Reported Gissourcec: hud

Comments: Not Reported

Leasename: Not Reported Wellnumber: 2
Epawell: N Hydraulica: N

Confidenti: N Spuddate: Not Reported

Welldeptha: 0
Redrillfoo: 0

Abandonedd: Not Reported Completion: Not Reported

Directiona: Unknown Gissymbol: AOG

Site id: CAOG11000216246

hud

Map ID: 232

Gissourcec:

District nun: 1 Api number: 03719184
Blm well: N Redrill can: Not Reported

Dryhole: N Well status: F Operator name: E. A. Doran Oil Co.

County name: Los Angeles Fieldname: Los Angeles City

Area name: Any Area Section: 21
Township: 01S Range: 13W

Base meridian: SB Elevation: Not Reported

Locationde: Not Reported

Comments: Not Reported

Leasename:FrontWellnumber:1Epawell:NHydraulica:N

Confidenti: N Spuddate: Not Reported

Welldeptha: 0
Redrillfoo: 0

Abandonedd: Not Reported Completion: Not Reported

Directiona: Unknown Gissymbol: POG
Site id: CAOG11000213934

Map ID: 233 District nun: 1

Blm well: Ν Dryhole: Ν

Operator name: C. C. Harris Oil Co.

County name: Los Angeles Area name: Any Area Township: 01S

SB Base meridian:

Not Reported Locationde: Gissourcec: hud

Comments: Not Reported Leasename: Not Reported

Epawell: Ν Confidenti: Ν

Welldeptha: 0 Redrillfoo:

Not Reported Abandonedd: Directiona: Unknown

Site id: CAOG11000215619 Api number:

Api number:

Redrill can:

Well status:

Fieldname:

Section:

Range:

Elevation:

03725453 Redrill can: Not Reported

Well status:

Fieldname: Los Angeles City

Section: 21 Range: 13W

Elevation: Not Reported

Wellnumber: 104

Hydraulica: Spuddate: Not Reported

Ν

03719023

21

13W

Not Reported

Los Angeles City

Not Reported

Completion: Not Reported

Gissymbol: AOG

Map ID: 234 District nun:

Ν Blm well: Dryhole: N

Henry & Jane Fong Operator name:

County name: Los Angeles

Area name: Any Area 01S Township:

Base meridian: SB

Locationde: Not Reported

Gissourcec: hud

Not Reported Comments: A. F. Hodges Leasename:

Epawell: Ν Confidenti: Ν

Welldeptha: 0 Redrillfoo: 0

Abandonedd: Not Reported Directiona: Unknown

Site id: CAOG11000213804

Wellnumber: 2 Hydraulica: Ν

Spuddate: Not Reported

Completion: Not Reported

POG Gissymbol:

Map ID: 235

District nun: 1 Blm well: Ν Dryhole: Ν

Operator name: C. C. Harris Oil Co.

County name: Los Angeles Any Area Area name: 01S Township:

Base meridian: Not Reported Locationde:

Gissourcec: hud Api number: Redrill can:

03725475 Not Reported

Well status:

Fieldname: Los Angeles City

Section: 21 Range: 13W

Elevation: Not Reported

Comments: Not Reported

Leasename: Not Reported Wellnumber: 86 Epawell: Ν Hydraulica: Ν

Confidenti: Not Reported Ν Spuddate:

0 Welldeptha: Redrillfoo: 0

Not Reported Abandonedd: Completion: Not Reported

Directiona: Unknown Gissymbol: AOG

Site id: CAOG11000215641

Map ID: 236

District nun: 03725467 Api number: 1 Blm well: Ν Redrill can: Not Reported

Dryhole: Well status: В Ν Operator name: C. C. Harris Oil Co.

County name: Los Angeles Fieldname: Los Angeles City

Area name: Any Area Section: 21 Township: 01S Range: 13W

Base meridian: SB Elevation: Not Reported

Locationde: Not Reported Gissourcec: hud

Comments: Not Reported

79 Leasename: Not Reported Wellnumber: Epawell: Ν Hydraulica: Ν

Confidenti: Ν Spuddate: Not Reported

Welldeptha: 0 Redrillfoo: 0

Abandonedd: Not Reported Completion: Not Reported

AOG Directiona: Unknown Gissymbol:

CAOG11000215633 Site id:

Map ID: 237

Gissourcec:

District nun: 1 Api number: 03719013 Not Reported Blm well: Redrill can: Ν

Dryhole: Well status: Ν Carl B. Breig Operator name:

County name: Los Angeles Fieldname: Los Angeles City

Area name: Any Area Section: 13W Township: 01S Range: SB Elevation: Not Reported Base meridian:

Locationde: Not Reported

Not Reported Comments:

Wellnumber: Leasename: Not Reported 2 Epawell: Ν Hydraulica: Ν

Confidenti: Ν Spuddate: Not Reported Welldeptha: 0

Redrillfoo: Abandonedd: Not Reported Completion: Not Reported

Directiona: Unknown Gissymbol: **POG**

Site id: CAOG11000213803

hud

Map ID: 238

District nun: 1 Api number: 03725481

Blm well: N Redrill can: Not Reported

Dryhole: N Well status: B

Operator name: C. C. Harris Oil Co.

County name: Los Angeles Fieldname: Los Angeles City

Area name: Any Area Section: 21
Township: 01S Range: 13W

Base meridian: SB Elevation: Not Reported

Locationde: Not Reported Gissourcec: hud

Comments: Not Reported

Leasename:Not ReportedWellnumber:65Epawell:NHydraulica:N

Confidenti: N Spuddate: Not Reported

Welldeptha: 0
Redrillfoo: 0

Abandonedd: Not Reported Completion: Not Reported Directiona: Unknown Gissymbol: AOG

Site id: CAOG11000215647 Gissymbol: AC

Map ID: 239

District nun: 1 Api number: 03725454

Blm well: N Redrill can: Not Reported

Dryhole: N Well status: B

Operator name: C. C. Harris Oil Co.

County name: Los Angeles Fieldname: Los Angeles City

Area name: Any Area Section: 21
Township: 01S Range: 13W

Base meridian: SB Elevation: Not Reported

Locationde: Not Reported

Gissourcec: hud

Comments: Not Reported
Leasename: Not Reported Wellnumber:

Epawell: N Hydraulica: N Confidenti: N Spuddate: Not Reported

103

Welldeptha: 0
Redrillfoo: 0

Abandonedd: Not Reported Completion: Not Reported Directiona: Unknown Gissymbol: AOG

Site id: CAOG11000215620

 Map ID:
 240

 District nun:
 1
 Api number:
 03725626

 Blm well:
 N
 Redrill can:
 Not Reported

Dryhole: N Well status:
Operator name: E. A. Doran Oil Co.

County name: Los Angeles Fieldname: Los Angeles City

Area name: Any Area Section: 21
Township: 01S Range: 13W

Base meridian: SB Elevation: Not Reported

Locationde: Not Reported
Gissourcec: hud

Comments: Not Reported

Leasename: Regal Wellnumber: Epawell: Ν Hydraulica: Ν

Confidenti: Ν Spuddate: Not Reported

0 Welldeptha: Redrillfoo: 0

Not Reported Abandonedd: Completion: Not Reported

Directiona: Unknown Gissymbol: AOG

Site id: CAOG11000215792

Map ID: 241

District nun: 03726150 Api number: 1 Blm well: Ν Redrill can: Not Reported

Dryhole: Well status: В Ν

Operator name: W. S. Morgan County name: Los Angeles Fieldname: Los Angeles City

Area name: Any Area Section: 21 Township: 01S Range: 13W

Base meridian: SB Elevation: Not Reported

Locationde: Not Reported Gissourcec: hud

Comments: Not Reported

Leasename: Not Reported Wellnumber: Hydraulica: Epawell: Ν Ν

Confidenti: Ν Spuddate: Not Reported

Welldeptha: 0 Redrillfoo: 0

Abandonedd: Not Reported Completion: Not Reported

Unknown AOG Directiona: Gissymbol:

CAOG11000216314 Site id:

Map ID: 242

District nun: 1 Api number: 03719150 Not Reported Blm well: Redrill can: Ν Dryhole:

Well status: C. C. Harris Oil Co. Operator name:

County name: Los Angeles Fieldname: Los Angeles City

Area name: Any Area Section: 13W Township: 01S Range: SB Elevation: Not Reported Base meridian:

Locationde: Not Reported Gissourcec: hud

Not Reported Comments: Wellnumber: 76 Leasename: Not Reported

Epawell: Ν Hydraulica:

Confidenti: Ν Spuddate: Not Reported

Welldeptha: 0

Redrillfoo: Abandonedd: Not Reported Completion: Not Reported

Directiona: Unknown Gissymbol: **POG**

Site id: CAOG11000213900

Map ID: 243

District nun: 1 Api number: 03726051 Blm well: Ν Redrill can: Not Reported Dryhole: Ν Well status:

Operator name: A. D. Reese

County name: Los Angeles Fieldname: Los Angeles City

Area name: Any Area Section: 21 Township: 01S Range: 13W Not Reported

SB Elevation: Base meridian:

Not Reported Locationde: Gissourcec: hud

Comments: Not Reported

Leasename: Not Reported Wellnumber: 3 Epawell: Ν Hydraulica: Ν

Confidenti: Ν Spuddate: Not Reported

Welldeptha: 0 Redrillfoo:

Not Reported Completion: Not Reported Abandonedd: Gissymbol: Directiona: AOG

Unknown Site id: CAOG11000216216

Map ID: 244

03725449 District nun: Api number: Ν Redrill can: Not Reported Blm well: Dryhole: N Well status:

C. C. Harris Oil Co. Operator name:

County name: Los Angeles Fieldname: Los Angeles City

Area name: Any Area Section: 21 01S Township: Range: 13W

Base meridian: Not Reported SB Elevation:

Locationde: Not Reported Gissourcec: hud

Not Reported Comments:

Not Reported Wellnumber: 100 Leasename: Epawell: Ν Hydraulica: Ν

Confidenti: Ν Spuddate: Not Reported

Welldeptha: 0 Redrillfoo: 0

Abandonedd: Not Reported Not Reported Completion: AOG Directiona: Unknown Gissymbol:

Site id: CAOG11000215615

hud

245 Map ID: District nun: 1

Gissourcec:

03725457 Api number: Blm well: Ν Redrill can: Not Reported

Dryhole: Well status: Ν

Operator name: C. C. Harris Oil Co. County name: Los Angeles Fieldname: Los Angeles City

Area name: Any Area Section: 21 01S Township: Range: 13W

Base meridian: Elevation: Not Reported

Not Reported Locationde:

Comments: Not Reported Leasename:

Not Reported Wellnumber: 102 Epawell: Ν Hydraulica:

Confidenti: Not Reported Ν Spuddate:

0 Welldeptha: Redrillfoo: 0

Not Reported Abandonedd: Completion: Not Reported Directiona: Unknown Gissymbol: AOG

Site id: CAOG11000215623

Map ID: 246

District nun: 03716580 Api number: 1 Blm well: Ν Redrill can: Not Reported

Dryhole: Well status: Ν

Operator name: Paul F. McKenzie County name: Los Angeles Fieldname: Los Angeles City

Area name: Any Area Section: 22 Township: 01S Range: 13W

Base meridian: SB Elevation: Not Reported

Locationde: Not Reported Gissourcec: hud

Comments: Not Reported

T-2 Leasename: Not Reported Wellnumber: Epawell: Ν Hydraulica: Ν

Confidenti: Ν Spuddate: Not Reported

Welldeptha: 0 Redrillfoo: 0

Abandonedd: Not Reported Completion: Not Reported

PDH Directiona: Unknown Gissymbol:

CAOG11000211739 Site id:

Map ID: 247

District nun: 1 Api number: 03725458 Blm well: Redrill can: Not Reported Ν

Dryhole: Well status: В C. C. Harris Oil Co. Operator name:

County name: Los Angeles Fieldname: Los Angeles City

Area name: Any Area Section: 13W Township: 01S Range: SB Elevation: Not Reported Base meridian:

Locationde: Not Reported Gissourcec: hud

Not Reported Comments: Wellnumber: 93 Leasename: Not Reported

Epawell: Ν Hydraulica:

Confidenti: Ν Spuddate: Not Reported Welldeptha: 0

Redrillfoo: Abandonedd: Not Reported Completion: Not Reported

Directiona: Unknown Gissymbol: AOG Site id: CAOG11000215624

Api number:

Redrill can:

Well status:

03719154

91

Ν

Not Reported

Not Reported

Not Reported

Los Angeles City

Map ID: 248

District nun: 1 Blm well: Ν Dryhole: Ν

Operator name: C. C. Harris Oil Co.

County name: Los Angeles Fieldname:

Area name: Any Area Section: 21 Township: 01S Range: 13W Elevation: Not Reported

SB Base meridian: Not Reported Locationde:

Gissourcec: hud

Comments: Not Reported Leasename: Not Reported

Wellnumber: Epawell: Ν Hydraulica: Confidenti: Ν Spuddate:

Welldeptha: 0 Redrillfoo:

Not Reported Completion: Not Reported Abandonedd: Gissymbol: **POG** Directiona: Unknown

Site id: CAOG11000213904

Map ID: 249

03719073 District nun: Api number: Ν Redrill can: Blm well: Not Reported Dryhole: N Well status:

W. H. Andrews Operator name:

County name: Los Angeles Fieldname: Los Angeles City

Area name: Any Area Section: 21 01S Township: Range: 13W Not Reported

Base meridian: SB Elevation:

Locationde: Not Reported Gissourcec: hud

Not Reported Comments:

Not Reported Wellnumber: Leasename: Epawell: Ν Hydraulica: Ν

Confidenti: Ν Welldeptha: 0 Redrillfoo: 0

Abandonedd: Not Reported Completion: Not Reported POG Directiona: Unknown Gissymbol:

Spuddate:

Site id: CAOG11000213823

Map ID: 250 District nun:

03725473 1 Api number: Blm well: Ν Redrill can: Not Reported

Dryhole: Well status: Ν

Operator name: C. C. Harris Oil Co. County name: Los Angeles Fieldname: Los Angeles City

Area name: Any Area Section: 21 01S Township: Range: 13W

Base meridian: Elevation: Not Reported

Not Reported Locationde:

Gissourcec: hud

Comments: Not Reported Leasename:

Not Reported Wellnumber: 88 Epawell: Ν Hydraulica:

Confidenti: Not Reported Ν Spuddate:

0 Welldeptha: Redrillfoo: 0

Not Reported Abandonedd: Completion: Not Reported

Directiona: Unknown Gissymbol: AOG

Site id: CAOG11000215639

Map ID: 251

District nun: 03725631 Api number: 1 Blm well: Ν Redrill can: Not Reported

Dryhole: Well status: В Ν

E. A. Doran Oil Co. Operator name: County name: Los Angeles Fieldname: Los Angeles City

Area name: Any Area Section: 21 Township: 01S Range: 13W

Base meridian: SB Elevation: Not Reported

Locationde: Not Reported

hud

Gissourcec: hud

Comments: Not Reported 2 Leasename: Regal Wellnumber:

Ν Epawell: Ν Hydraulica:

Confidenti: Ν Spuddate: Not Reported Welldeptha: 0

Redrillfoo: 0

Abandonedd: Not Reported Completion: Not Reported

AOG Directiona: Unknown Gissymbol:

CAOG11000215797 Site id:

Map ID: 252

Operator name:

Gissourcec:

District nun: 1 Api number: 03725474 Blm well: Redrill can: Not Reported Ν

Dryhole: Well status: В C. C. Harris Oil Co.

County name: Los Angeles Fieldname: Los Angeles City

Area name: Any Area Section: 13W Township: 01S Range:

SB Elevation: Not Reported Base meridian:

Locationde: Not Reported

Not Reported Comments: Wellnumber: 87 Leasename: Not Reported

Epawell: Ν Hydraulica:

Confidenti: Ν Spuddate: Not Reported

Welldeptha: 0 Redrillfoo:

Abandonedd: Not Reported Completion: Not Reported

Directiona: Unknown Gissymbol: AOG Site id: CAOG11000215640

Map ID: 253

District nun: 1 Api number: 03719022
Blm well: N Redrill can: Not Reported
Dryhole: N Well status: P

Operator name: First Chinese Bapt. Church

County name: Los Angeles Fieldname: Los Angeles City

Area name:Any AreaSection:21Township:01SRange:13WBase meridian:SBElevation:345.522

Locationde: Not Reported

Gissourcec: gps

Comments: 42207148.ssf
Leasename: A. F. Hodges Wellnumber:
Epawell: N Hydraulica:

Confidenti: N Spuddate: Not Reported Welldeptha: 0

Welldeptha: 0 Redrillfoo: 0

Abandonedd: Not Reported Completion: Not Reported Directiona: Unknown Gissymbol: POG

Site id: CAOG11000192970

Map ID: 254

District nun: 1 Api number: 03725455

Blm well: N Redrill can: Not Reported

Dryhole: N Well status: B

Operator name: C. C. Harris Oil Co.

County name: Los Angeles Fieldname: Los Angeles City

Area name: Any Area Section: 21
Township: 01S Range: 13W

Base meridian: SB Elevation: Not Reported

Locationde: Not Reported Gissourcec: hud

Comments: Not Reported

Leasename: Not Reported Wellnumber: 101
Epawell: N Hydraulica: N

Confidenti: N Spuddate: Not Reported Welldeptha: 0

Redrillfoo: 0

Abandonedd: Not Reported Completion: Not Reported Directiona: Unknown Gissymbol: AOG

Site id: CAOG11000215621

 Map ID:
 255

 District nun:
 1
 Api number:
 03723859

 Blm well:
 N
 Redrill can:
 Not Reported

Dryhole: N Well status:
Operator name: C. C. Harris Oil Co.

County name: Los Angeles Fieldname: Los Angeles City

Area name: Any Area Section: 21
Township: 01S Range: 13W

Base meridian: SB Elevation: Not Reported

Locationde: Not Reported

Gissourcec: hud

Ν

Not Reported Comments:

Leasename: Unknown Wellnumber: 2 Epawell: Ν Hydraulica: Ν

Confidenti: Ν Spuddate: Not Reported

0 Welldeptha: Redrillfoo: 0

Not Reported Abandonedd: Completion: Not Reported

Directiona: Unknown Gissymbol: POG

Site id: CAOG11000215155

Map ID: 256

District nun: 03725441 Api number: 1 Blm well: Ν Redrill can: Not Reported

Dryhole: Well status: В Ν

Operator name: C. C. Harris Oil Co. County name: Los Angeles Fieldname: Los Angeles City

Area name: Any Area Section: 21 Township: 01S Range: 13W

Base meridian: SB Elevation: Not Reported

Locationde: Not Reported

hud

hud

Comments: Not Reported

Leasename: Not Reported Wellnumber: 116 Hydraulica: Epawell: Ν

Confidenti: Ν Spuddate: Not Reported

Welldeptha: 0 Redrillfoo: 0

Gissourcec:

Gissourcec:

Abandonedd: Not Reported Completion: Not Reported

AOG

Directiona: Unknown Gissymbol: CAOG11000215607 Site id:

Map ID: 257

District nun: 1 Api number: 03726151 Blm well: Redrill can: Not Reported Ν

Dryhole: Well status: В Ν

Operator name: W. S. Morgan County name: Los Angeles Fieldname: Los Angeles City

Area name: Any Area Section: 13W Township: 01S Range:

SB Elevation: Not Reported Base meridian:

Locationde: Not Reported

Not Reported Comments: Not Reported Wellnumber: 2

Leasename: Epawell: Ν Hydraulica: Ν

Confidenti: Ν Spuddate: Not Reported Welldeptha: 0

Redrillfoo: Abandonedd: Not Reported Completion: Not Reported

Directiona: Unknown Gissymbol: AOG Site id: CAOG11000216315

Map ID: 258 District nun:

1 Blm well: Ν Dryhole: Ν

Operator name: C. C. Harris Oil Co.

County name: Los Angeles Area name: Any Area

Township: 01S

SB Base meridian:

Not Reported Locationde: Gissourcec: hud

Comments: Not Reported

Leasename: Not Reported Epawell: Ν

Confidenti: Ν Welldeptha: 0 Redrillfoo:

Not Reported Abandonedd: Directiona: Unknown

Site id: CAOG11000215631 Api number:

03725465 Redrill can: Not Reported

Well status:

Fieldname: Los Angeles City

Section: 21 Range: 13W

Elevation: Not Reported

Wellnumber: 94 Hydraulica: Ν

Spuddate: Not Reported

Completion: Not Reported

Gissymbol: AOG

Map ID: 259 District nun:

Ν Blm well: Dryhole: N

Operator name: O. McKernan

County name: Los Angeles Area name: Any Area 01S Township:

Base meridian: SB

Locationde: Not Reported

hud

Gissourcec:

Not Reported Comments: Not Reported Leasename: Epawell: Ν

Confidenti: Ν Welldeptha: 0

Redrillfoo: 0

Abandonedd: Not Reported Directiona: Unknown

Site id: CAOG11000215901 Api number:

Redrill can: Well status:

Fieldname:

Section: 21 Range: 13W

Not Reported Elevation:

03725736

Not Reported

Los Angeles City

Wellnumber: 2 Hydraulica: Ν

Spuddate: Not Reported

Not Reported Completion:

AOG Gissymbol:

Map ID: 260 District nun: 1

Blm well: Ν Dryhole: Ν

Operator name: O. McKernan

County name: Los Angeles Area name: Any Area

01S Township: Base meridian:

Not Reported Locationde:

Gissourcec: hud Api number:

Redrill can:

Well status:

Elevation:

Fieldname: Section: Range:

13W Not Reported

21

03725735

Not Reported

Los Angeles City

Comments: Not Reported Leasename: Not Reported

Leasename:Not ReportedWellnumber:3Epawell:NHydraulica:N

Confidenti: N Spuddate: Not Reported

Welldeptha: 0
Redrillfoo: 0

Abandonedd: Not Reported Completion: Not Reported

Directiona: Unknown Gissymbol: AOG

Site id: CAOG11000215900

Map ID: 261

District nun: 1 Api number: 03726153
Blm well: N Redrill can: Not Reported

Dryhole: N Well status: B

Operator name: W. S. Morgan
County name: Los Angeles Fieldname: Los Angeles City

Area name: Any Area Section: 21
Township: 01S Range: 13W

Base meridian: SB Elevation: Not Reported

Locationde: Not Reported Gissourcec: hud

Comments: Not Reported

Leasename: Not Reported Wellnumber: 3
Epawell: N Hydraulica: N

Confidenti: N Spuddate: Not Reported

Welldeptha: 0
Redrillfoo: 0

Abandonedd: Not Reported Completion: Not Reported

Directiona: Unknown Gissymbol: AOG

Site id: CAOG11000216317

Map ID: 262

District nun: 1 Api number: 03725628
Blm well: N Redrill can: Not Reported

Dryhole: N Well status: B Operator name: E. A. Doran Oil Co.

County name: Los Angeles Fieldname: Los Angeles City

Area name: Any Area Section: 21
Township: 01S Range: 13W

Base meridian: SB Elevation: Not Reported

Locationde: Not Reported
Gissourcec: hud

Comments: Not Reported

Leasename: Mc Cue Wellnumber: 8

Leasename: Mc Cue Wellnumber: 8
Epawell: N Hydraulica: N

Confidenti: N Spuddate: Not Reported

Welldeptha: 0

Redrillfoo: 0
Abandonedd: Not Reported Completion: Not Reported

Directiona: Unknown Gissymbol: AOG
Site id: CAOG11000215794

Api number:

Redrill can:

Well status:

Fieldname:

Section:

Range:

Elevation:

Wellnumber:

Hydraulica:

Completion:

Gissymbol:

Api number:

Redrill can:

Well status:

Fieldname:

Wellnumber:

Hydraulica:

Spuddate:

Spuddate:

03725884

21

2

Ν

AOG

13W

Not Reported

Los Angeles City

Not Reported

Not Reported

Not Reported

03725472

89

Ν

Not Reported

Not Reported AOG

Not Reported

Map ID: 263 District nun: 1

Blm well: Ν Dryhole: Ν

M. & M. Oil Co. Operator name:

County name: Los Angeles Area name: Any Area Township: 01S

SB Base meridian:

Not Reported Locationde:

Gissourcec: hud

Comments: Not Reported Leasename: Not Reported

Epawell: Ν Confidenti: Ν Welldeptha: 0

Redrillfoo:

Not Reported Abandonedd: Directiona: Unknown

Site id: CAOG11000216049

Map ID: 264

District nun: Ν Blm well: Dryhole: N

C. C. Harris Oil Co. Operator name:

County name: Los Angeles

Los Angeles City Area name: Any Area Section: 21 01S Township: Range: 13W Not Reported Elevation:

Base meridian: SB

Locationde: Not Reported

Gissourcec: hud

Not Reported Comments: Not Reported Leasename: Epawell: Ν

Confidenti: Ν Welldeptha: 0

Redrillfoo: 0

Abandonedd: Not Reported Completion: Directiona: Unknown Gissymbol:

Site id: CAOG11000215638

Map ID: 265

District nun: 03726052 1 Api number: Blm well: Ν Redrill can: Not Reported Dryhole: Ν Well status:

Operator name: A. D. Reese

County name: Los Angeles Fieldname: Los Angeles City

Area name: Any Area Section: 21 Township: 01S Range: 13W Elevation: Not Reported

Base meridian: Not Reported Locationde:

Gissourcec: hud

Comments: Not Reported Leasename: Not Reported

Leasename:Not ReportedWellnumber:2Epawell:NHydraulica:N

Confidenti: N Spuddate: Not Reported

Welldeptha: 0
Redrillfoo: 0

Abandonedd: Not Reported Completion: Not Reported

Directiona: Unknown Gissymbol: AOG
Site id: CAOG11000216217

 Map ID:
 266

 District nun:
 1
 Api number:
 03725958

 Blm well:
 N
 Redrill can:
 Not Reported

Dryhole: N Well status: B

Operator name: Oceanic Oil Co.
County name: Los Angeles Fieldname: Los Angeles City

Area name: Any Area Section: 21
Township: 01S Range: 13W

Base meridian: SB Elevation: Not Reported

Locationde: Not Reported
Gissourcec: hud

Comments: Not Reported

Leasename: Not Reported Wellnumber: 7
Epawell: N Hydraulica: N

Confidenti: N Spuddate: Not Reported

Welldeptha: 0
Redrillfoo: 0

Abandonedd: Not Reported Completion: Not Reported

Directiona: Unknown Gissymbol: AOG

Site id: CAOG11000216123

Map ID: 267

District nun: 1 Api number: 03725463
Blm well: N Redrill can: Not Reported

Dryhole: N Well status: B Operator name: C. C. Harris Oil Co.

County name: Los Angeles Fieldname: Los Angeles City

Area name: Any Area Section: 21
Township: 01S Range: 13W
Base meridian: SB Elevation: Not Reported

Base meridian: SB Elevation: Not Reported Locationde: Not Reported

Gissourcec: hud
Comments: Not Reported

Leasename: Not Reported Wellnumber: 92
Epawell: N Hydraulica: N

Confidenti: N Spuddate: Not Reported

Welldeptha: 0
Redrillfoo: 0

Abandonedd: Not Reported Completion: Not Reported

Directiona: Unknown Gissymbol: AOG Site id: CAOG11000215629

Map ID: 268

District nun: 1 Api number: 03725956 Blm well: Ν Redrill can: Not Reported Dryhole: Ν Well status:

Oceanic Oil Co. Operator name:

County name: Los Angeles Fieldname: Los Angeles City

Area name: Any Area Section: 21 Township: 01S Range: 13W

SB Elevation: Base meridian:

Not Reported Locationde: Gissourcec: hud

Comments: Not Reported

Leasename: Not Reported Wellnumber: 5 Epawell: Ν Hydraulica: Ν

Confidenti: Ν Spuddate: Not Reported

Welldeptha: 0 Redrillfoo:

Not Reported Completion: Not Reported Abandonedd:

Gissymbol: Directiona: Unknown AOG Site id: CAOG11000216121

Map ID: 269

03725468 District nun: Api number: Ν Redrill can: Not Reported Blm well: Dryhole: N Well status:

C. C. Harris Oil Co. Operator name:

County name: Los Angeles Fieldname: Los Angeles City

Area name: Any Area Section: 21 01S Township: Range: 13W

Base meridian: Not Reported SB Elevation:

Locationde: Not Reported Gissourcec: hud

Not Reported Comments:

Not Reported Wellnumber: 75 Leasename: Epawell: Ν Hydraulica: Ν

Confidenti: Ν Spuddate: Not Reported

Welldeptha: 0 Redrillfoo: 0

Gissourcec:

Abandonedd: Not Reported Completion: Not Reported AOG Directiona: Unknown Gissymbol:

Site id: CAOG11000215634

hud

270 Map ID: District nun: 03723858 1 Api number: Blm well: Ν Redrill can: Not Reported

Dryhole: Well status: Ν Operator name: C. C. Harris Oil Co.

County name: Los Angeles Fieldname: Los Angeles City

Area name: Any Area Section: 21 01S Township: Range: 13W

Base meridian: Elevation: Not Reported

Not Reported Locationde:

Not Reported

Comments: Not Reported

Leasename:UnknownWellnumber:1Epawell:NHydraulica:N

Confidenti: N Spuddate: Not Reported

Welldeptha: 0 Redrillfoo: 0

Abandonedd: Not Reported Completion: Not Reported

Directiona: Unknown Gissymbol: POG

Site id: CAOG11000215154

Map ID: 271

District nun: 1 Api number: 03725482
Blm well: N Redrill can: Not Reported

Dryhole: N Well status: B

Operator name: C. C. Harris Oil Co.
County name: Los Angeles Fieldname: Los Angeles City

Area name: Any Area Section: 21
Township: 01S Range: 13W

Base meridian: SB Elevation: Not Reported

Locationde: Not Reported

Gissourcec: hud
Comments: Not Reported

Leasename: Not Reported Wellnumber: 66

Epawell: N Hydraulica: N Confidenti: N Spuddate: Not Reported

Welldeptha: 0
Redrillfoo: 0

Abandonedd: Not Reported Completion: Not Reported

Directiona: Unknown Gissymbol: AOG

Site id: CAOG11000215648

Map ID: 272

District nun: 1 Api number: 03725883
Blm well: N Redrill can: Not Reported

Dryhole: N Well status: B Operator name: M. & M. Oil Co.

County name: Los Angeles Fieldname: Los Angeles City

Area name: Any Area Section: 21
Township: 01S Range: 13W

Base meridian: SB Elevation: Not Reported

Locationde: Not Reported Gissourcec: hud

Comments: Not Reported

Leasename:Not ReportedWellnumber:3Epawell:NHydraulica:N

Confidenti: N Spuddate: Not Reported

Welldeptha: 0

Redrillfoo: 0

Abandonedd: Not Reported Completion: Not Reported

Directiona: Unknown Gissymbol: AOG Site id: CAOG11000216048

Api number:

Redrill can:

Api number:

Redrill can:

Well status:

Fieldname:

Wellnumber:

Hydraulica:

Spuddate:

Map ID: 273 District nun: 1

Blm well: Ν Dryhole: Ν

Operator name: E. A. Doran Oil Co.

County name: Los Angeles Area name: Any Area Township: 01S

SB Base meridian:

Not Reported Locationde:

Gissourcec: hud

Comments: Not Reported Leasename: Mc Cue

Epawell: Ν Confidenti: Ν

Welldeptha: 0 Redrillfoo:

Not Reported Abandonedd: Directiona: Unknown

Site id: CAOG11000215793

Well status:

Fieldname: Los Angeles City

03725627

03725471

21

80

Ν

13W

Not Reported

Los Angeles City

Not Reported

Not Reported

03725470

Not Reported

Not Reported

Section: 21 Range: 13W

Elevation: Not Reported

Wellnumber: Hydraulica: Ν

Spuddate: Not Reported

Completion: Not Reported

Gissymbol: AOG

Map ID: 274 District nun:

Ν Blm well: Dryhole: N

C. C. Harris Oil Co. Operator name:

County name: Los Angeles

Area name: Any Area Section: 01S Township: Range: Elevation:

Base meridian: SB

Locationde: Not Reported

Gissourcec: hud

Not Reported Comments: Not Reported Leasename: Epawell: Ν

Confidenti: Ν Welldeptha: 0

Redrillfoo: 0

Abandonedd: Not Reported Completion: Not Reported AOG Directiona: Unknown Gissymbol:

Site id: CAOG11000215637

Map ID: 275

District nun: 1 Blm well: Ν Dryhole: Ν

Operator name: C. C. Harris Oil Co.

County name: Los Angeles

Any Area Area name: 01S Township: Base meridian:

Not Reported Locationde:

Gissourcec: hud

Api number: Redrill can:

Well status:

Fieldname: Los Angeles City Section: 21

Range: 13W

Elevation: Not Reported

Comments: Not Reported

Leasename: Not Reported Wellnumber: 90 Epawell: Ν Hydraulica: Ν

Confidenti: Not Reported Ν Spuddate:

0 Welldeptha: Redrillfoo: 0

Not Reported Abandonedd: Completion: Not Reported

Directiona: Unknown Gissymbol: AOG

Site id: CAOG11000215636

Map ID: 276

District nun: 03726137 Api number: 1 Blm well: Ν Redrill can: Not Reported

Dryhole: Well status: В Ν

Union Consolidated Crude Oil Co. Operator name:

County name: Los Angeles Fieldname: Los Angeles City

Area name: Any Area Section: 21 Township: 01S Range: 13W

Base meridian: SB Elevation: Not Reported

Locationde: Not Reported

Gissourcec: hud

Comments: Not Reported

12 Leasename: Not Reported Wellnumber: Epawell: Ν Hydraulica: Ν

Confidenti: Ν Spuddate: Not Reported

Welldeptha: 0 Redrillfoo: 0

Abandonedd: Not Reported Completion: Not Reported

AOG Directiona: Unknown Gissymbol:

CAOG11000216301 Site id:

Map ID: 277

District nun: 1 Api number: 03719155 Not Reported Blm well: Redrill can: Ν Dryhole: Well status:

C. C. Harris Oil Co. Operator name:

County name: Los Angeles Fieldname: Los Angeles City

Area name: Any Area Section: 13W Township: 01S Range:

SB Elevation: Not Reported Base meridian:

Locationde: Not Reported Gissourcec: hud

Not Reported Comments:

Wellnumber: 95 Leasename: Not Reported Epawell: Ν Hydraulica:

Confidenti: Ν Spuddate: Not Reported

Welldeptha: 0

Redrillfoo:

Abandonedd: Not Reported Completion: Not Reported

Directiona: Unknown Gissymbol: **POG**

Site id: CAOG11000213905

Api number:

Redrill can:

Well status:

Fieldname:

Api number:

Redrill can:

Well status:

Fieldname:

Section:

Range:

Elevation:

Wellnumber:

Hydraulica:

Spuddate:

Section:

Range:

Map ID: 278 District nun: 1

Blm well: Ν Dryhole: Ν

Operator name: C. C. Harris Oil Co.

County name: Los Angeles Area name: Any Area

Township: 01S SB Base meridian:

Locationde:

Gissourcec: hud

Comments: Not Reported

Leasename: Not Reported Epawell: Ν

Confidenti: Ν Welldeptha: 0

Redrillfoo:

Not Reported Abandonedd: Directiona: Unknown

Site id: CAOG11000215628

Elevation: Not Reported

> Wellnumber: 96 Hydraulica: Ν

Spuddate: Not Reported

03725462

21

13W

Not Reported

Los Angeles City

Not Reported

03725957

21

6

Ν

13W

Not Reported

Los Angeles City

Not Reported

Not Reported

Not Reported AOG

Completion: Not Reported

Gissymbol: AOG

Map ID: 279

District nun: Ν Blm well: Dryhole: N

Oceanic Oil Co. Operator name:

County name: Los Angeles Area name: Any Area

01S Township: Base meridian: SB

Locationde: Not Reported

Gissourcec: hud

Not Reported Comments: Not Reported Leasename: Epawell: Ν

Confidenti: Ν Welldeptha: 0

Redrillfoo: 0

Abandonedd: Directiona: Unknown

Site id: CAOG11000216122

Not Reported Completion:

Gissymbol:

Map ID: 280 District nun: 1

Blm well: Ν Dryhole: Ν

Operator name: Nate Bray (G. N.)

County name: Los Angeles Area name: Any Area 01S

Township: Base meridian:

Not Reported Locationde:

Gissourcec: hud

03719077 Api number: Redrill can: Not Reported

Well status:

Fieldname: Los Angeles City

Section: 21 Range: 13W

Elevation: Not Reported

Comments: Not Reported

Leasename:Not ReportedWellnumber:3Epawell:NHydraulica:N

Confidenti: N Spuddate: Not Reported

Welldeptha: 0 Redrillfoo: 0

Abandonedd: Not Reported Completion: Not Reported

Directiona: Unknown Gissymbol: POG

Site id: CAOG11000213827

Map ID: 281

District nun: 1 Api number: 03725636
Blm well: N Redrill can: Not Reported

Dryhole: N Well status: B Operator name: E. A. Doran Oil Co.

County name: Los Angeles Fieldname: Los Angeles City

Area name: Any Area Section: 21
Township: 01S Range: 13W

Base meridian: SB Elevation: Not Reported

Locationde: Not Reported

Gissourcec: hud
Comments: Not Reported

Leasename: Mc Cue Wellnumber: 4
Epawell: N Hydraulica: N

Confidenti: N Spuddate: Not Reported

Welldeptha: 0
Redrillfoo: 0

Abandonedd: Not Reported Completion: Not Reported

Directiona: Unknown Gissymbol: AOG

Site id: CAOG11000215802

Map ID: 282

District nun: 1 Api number: 03725888
Blm well: N Redrill can: Not Reported

Dryhole: N Well status: B Operator name: Maier & Zoblein Brewing Co.

County name: Los Angeles Fieldname: Los Angeles City

Area name: Any Area Section: 21
Township: 01S Range: 13W

Base meridian: SB Elevation: Not Reported

Locationde: Not Reported
Gissourcec: hud

Comments: Not Reported
Leasename: Not Reported Wellnumber: 2

Epawell: N Hydraulica: N

Confidenti: N Spuddate: Not Reported

Welldeptha: 0
Redrillfoo: 0

Abandonedd: Not Reported Completion: Not Reported

Directiona: Unknown Gissymbol: AOG
Site id: CAOG11000216053

Map ID: 283

District nun: 1 Blm well: Ν

Dryhole: Ν Operator name: E. A. Doran Oil Co.

County name: Los Angeles

Area name: Any Area Township: 01S SB Base meridian:

Not Reported Locationde:

Gissourcec: hud

Comments: Not Reported Leasename: Mc Cue

Epawell: Ν Confidenti: Ν

Welldeptha: 0 Redrillfoo:

Not Reported Abandonedd: Directiona: Unknown

Site id: CAOG11000215799 Redrill can: Well status:

Api number:

Fieldname: Los Angeles City

03725633

Not Reported

Section: 21 Range: 13W

Elevation: Not Reported

Wellnumber: 5 Hydraulica: Ν

Spuddate: Not Reported

Completion: Not Reported

Gissymbol: AOG

Map ID: 284 District nun:

Ν Blm well: Dryhole: N

C. C. Harris Oil Co. Operator name:

County name: Los Angeles

Area name: Any Area Section: 21 01S Township:

Base meridian: SB

Locationde: Not Reported

Gissourcec: hud

Not Reported Comments: Not Reported Leasename:

Epawell: Ν Confidenti: Ν

Welldeptha: 0 Redrillfoo: 0

Abandonedd: Not Reported Completion: Directiona: Unknown Gissymbol:

Site id: CAOG11000213891

Map ID: 285 District nun: 1

Blm well: Ν Dryhole: Ν

Operator name: M. & M. Oil Co.

County name: Los Angeles Area name: Any Area 01S Township:

Base meridian:

Not Reported Locationde:

Gissourcec: hud Api number: 03719141 Redrill can: Not Reported

Well status:

Fieldname: Los Angeles City

Range: 13W

Not Reported Elevation:

Wellnumber: 63 Hydraulica: Ν

Spuddate: Not Reported

Not Reported

POG

Redrill can: Not Reported

Api number:

Well status:

Fieldname: Los Angeles City Section: 21

Range: Elevation: Not Reported

TC4614905.5w Page 118 of 155

03725886

13W

Comments: Not Reported Leasename: Not Reported

Leasename:Not ReportedWellnumber:4Epawell:NHydraulica:N

Confidenti: N Spuddate: Not Reported

Welldeptha: 0 Redrillfoo: 0

Abandonedd: Not Reported Completion: Not Reported

Directiona: Unknown Gissymbol: AOG

Site id: CAOG11000216051

Map ID: 286

District nun: 1 Api number: 03725734
Blm well: N Redrill can: Not Reported

Dryhole: N Well status: B

Operator name: O. McKernan
County name: Los Angeles Fieldname: Los Angeles City

Area name: Any Area Section: 21
Township: 01S Range: 13W

Base meridian: SB Elevation: Not Reported

Locationde: Not Reported Gissourcec: hud

Comments: Not Reported

Leasename: Not Reported Wellnumber: 1
Epawell: N Hydraulica: N

Epawell: N Hydraulica: N Confidenti: N Spuddate: Not Reported

Welldeptha: 0
Redrillfoo: 0

Abandonedd: Not Reported Completion: Not Reported

Directiona: Unknown Gissymbol: AOG

Site id: CAOG11000215899

Map ID: 287

District nun: 1 Api number: 03719190
Blm well: N Redrill can: Not Reported

Dryhole: N Well status:
Operator name: E. A. Doran Oil Co.

County name: Los Angeles Fieldname: Los Angeles City

Area name: Any Area Section: 21
Township: 01S Range: 13W

Base meridian: SB Elevation: Not Reported

Locationde: Not Reported
Gissourcec: hud

Comments: Not Reported
Leasename: Regal Wellnumber: 3

Epawell: N Hydraulica: N

Confidenti: N Spuddate: Not Reported

Welldeptha: 0

Redrillfoo: 0
Abandonedd: Not Reported Completion: Not Reported

Directiona: Unknown Gissymbol: POG
Site id: CAOG11000213940

Map ID: 288

District nun: 1 Api number: 03725469
Blm well: N Redrill can: Not Reported
Dryhole: N Well status: B

Operator name: C. C. Harris Oil Co.

County name: Los Angeles Fieldname: Los Angeles City

Area name: Any Area Section: 21
Township: 01S Range: 13W

Base meridian: SB Elevation: Not Reported

Locationde: Not Reported Gissourcec: hud

Comments: Not Reported

Leasename: Not Reported Wellnumber: 71 Epawell: N Hydraulica: N

Confidenti: N Spuddate: Not Reported Welldeptha: 0

Redrillfoo: 0

Abandonedd: Not Reported Completion: Not Reported Directiona: Unknown Gissymbol: AOG

Directiona: Unknown Gissymbol: AOC Site id: CAOG11000215635

Map ID: 289

Gissourcec:

District nun: 1 Api number: 03719076

Blm well: N Redrill can: Not Reported

Dryhole: N Well status: P

Dryhole: N Well status: Operator name: Nate Bray (G. N.)

County name: Los Angeles Fieldname: Los Angeles City

Area name: Any Area Section: 21
Township: 01S Range: 13W

Base meridian: SB Elevation: Not Reported

Locationde: Not Reported

Comments: Not Reported
Leasename: Not Reported Wellnumber: 2

Epawell: N Hydraulica: N

Confidenti: N Spuddate: Not Reported Welldeptha: 0 Redrillfoo: 0

Abandonedd: Not Reported Completion: Not Reported

Directiona: Unknown Gissymbol: POG
Site id: CAOG11000213826

Site id. CAOG 1 10002 13020

hud

Map ID: 290 District nun: 1

District nun: 1 Api number: 03725968
Blm well: N Redrill can: Not Reported

Dryhole: N Well status: E

Operator name: Parker Morrell Oil Co.

County name:Los AngelesFieldname:Los Angeles CityArea name:Any AreaSection:21Township:01SRange:13W

Base meridian: SB Elevation: Not Reported

Locationde: Not Reported

Gissourcec: hud

Comments: Not Reported

Leasename: Not Reported Wellnumber: 1
Epawell: N Hydraulica: N

Confidenti: N Spuddate: Not Reported

Welldeptha: 0
Redrillfoo: 0

Abandonedd: Not Reported Completion: Not Reported

Directiona: Unknown Gissymbol: AOG

Site id: CAOG11000216133

Map ID: 291

District nun: 1 Api number: 03725885
Blm well: N Redrill can: Not Reported

Dryhole: N Well status: B

Operator name: M. & M. Oil Co.
County name: Los Angeles Fieldname: Los Angeles City

Area name: Any Area Section: 21
Township: 01S Range: 13W

Base meridian: SB Elevation: Not Reported

Locationde: Not Reported

Gissourcec: hud
Comments: Not Reported

Leasename: Not Reported Wellnumber: 6
Epawell: N Hydraulica: N

Confidenti: N Spuddate: Not Reported

Welldeptha: 0
Redrillfoo: 0

Abandonedd: Not Reported Completion: Not Reported

Directiona: Unknown Gissymbol: AOG

Site id: CAOG11000216050

Map ID: 292

District nun: 1 Api number: 03725461
Blm well: N Redrill can: Not Reported

Dryhole: N Well status: B Operator name: C. C. Harris Oil Co.

County name: Los Angeles Fieldname: Los Angeles City

Area name: Any Area Section: 21
Township: 01S Range: 13W

Base meridian: SB Elevation: Not Reported

Locationde: Not Reported
Gissourcec: hud

Comments: Not Reported
Leasename: Not Reported Wellnumber: 9

Leasename:Not ReportedWellnumber:97Epawell:NHydraulica:N

Confidenti: N Spuddate: Not Reported

Welldeptha: 0

Redrillfoo: 0
Abandonedd: Not Reported Completion: Not Reported

Directiona: Unknown Gissymbol: AOG
Site id: CAOG11000215627

Map ID: 293

District nun: 1 Api number: 03725459
Blm well: N Redrill can: Not Reported
Dryhole: N Well status: B

Operator name: C. C. Harris Oil Co.

County name: Los Angeles Fieldname: Los Angeles City

Elevation:

Not Reported

Area name: Any Area Section: 21
Township: 01S Range: 13W

Base meridian: SB
Locationde: Not Reported

Gissourcec: hud

Comments: Not Reported

Leasename: Not Reported Wellnumber: 99

Epawell: N Hydraulica: N

Confidenti: N Spuddate: Not Reported

Welldeptha: 0 Redrillfoo: 0

Abandonedd: Not Reported Completion: Not Reported Directiona: Unknown Gissymbol: AOG

Site id: CAOG11000215625

Map ID: 294

District nun: 1 Api number: 03725887

Blm well: N Redrill can: Not Reported

Dryhole: N Well status: B

Operator name: Maier & Zoblein Brewing Co.

County name: Los Angeles Fieldname: Los Angeles City

Area name: Any Area Section: 21
Township: 01S Range: 13W

Base meridian: SB Elevation: Not Reported

Locationde: Not Reported Gissourcec: hud

Comments: Not Reported

Leasename: Eastern Area Drilled 1696 Wellnumber: 1
Epawell: N Hydraulica: N

Confidenti: N Spuddate: Not Reported Welldeptha: 0

Welldeptha: 0 Redrillfoo: 0

Abandonedd: Not Reported Completion: Not Reported Directiona: Unknown Gissymbol: AOG

Nectional Official Office Offi

Site id: CAOG11000216052

Map ID: 295 District nun: 1

District nun: 1 Api number: 03725629
Blm well: N Redrill can: Not Reported

Dryhole: N Well status: E

Operator name: E. A. Doran Oil Co.

County name: Los Angeles Fieldname: Los Angeles City

Area name: Any Area Section: 21
Township: 01S Range: 13W

Base meridian: SB Elevation: Not Reported

Locationde: Not Reported

Gissourcec: hud

Not Reported Comments:

Leasename: Mc Cue Wellnumber: 9 Epawell: Ν Hydraulica: Ν

Confidenti: Ν Spuddate: Not Reported

0 Welldeptha: Redrillfoo: 0

Not Reported Abandonedd: Completion: Not Reported

Directiona: Unknown Gissymbol: AOG

Site id: CAOG11000215795

Map ID: 296

District nun: 03726141 1 Api number: Blm well: Ν Redrill can: Not Reported

Dryhole: Well status: В Ν Union Consolidated Crude Oil Co. Operator name:

County name: Los Angeles Fieldname: Los Angeles City

Area name: Any Area Section: 21 Township: 01S Range: 13W

Base meridian: SB Elevation: Not Reported

Locationde: Not Reported

Gissourcec: hud Comments: Not Reported

13 Leasename: Not Reported Wellnumber: Epawell: Ν Hydraulica: Ν

Confidenti: Ν Spuddate: Not Reported

Welldeptha: 0 Redrillfoo: 0

Abandonedd: Not Reported Completion: Not Reported

AOG Directiona: Unknown Gissymbol:

CAOG11000216305 Site id:

Map ID: 297

District nun: 1 Api number: 03725466 Blm well: Redrill can: Not Reported Ν

Dryhole: Well status: В C. C. Harris Oil Co. Operator name:

County name: Los Angeles Fieldname: Los Angeles City

Area name: Any Area Section: 13W Township: 01S Range:

SB Elevation: Not Reported Base meridian:

Locationde: Not Reported Gissourcec: hud

Not Reported Comments:

Wellnumber: 83 Leasename: Not Reported Epawell: Ν Hydraulica:

Confidenti: Ν Spuddate: Not Reported

Welldeptha: 0

Redrillfoo:

Abandonedd: Not Reported Completion: Not Reported

Directiona: Unknown Gissymbol: AOG

Site id: CAOG11000215632

Map ID: 298

District nun: 1 Api number: 03726767

Blm well: N Redrill can: Not Reported

Dryhole: N Well status: P

Operator name: Robst

County name: Los Angeles Fieldname: Los Angeles City

Area name:Any AreaSection:21Township:01SRange:13WBase meridian:SBElevation:Not Reported

Base meridian: SB
Locationde: Not Reported

Gissourcec: hud

Comments: Not Reported

Leasename:Not ReportedWellnumber:1Epawell:NHydraulica:N

Confidenti: N Spuddate: Not Reported

Welldeptha: 0
Redrillfoo: 0

Abandonedd: Not Reported Completion: Not Reported Directiona: Unknown Gissymbol: POG

Site id: CAOG11000216914

Map ID: 299

Gissourcec:

District nun: 1 Api number: 03725640
Blm well: N Redrill can: Not Reported

Dryhole: N Well status:
Operator name: George Ford

County name: Los Angeles Fieldname: Los Angeles City

Area name: Any Area Section: 21
Township: 01S Range: 13W

Base meridian: SB Elevation: Not Reported

Locationde: Not Reported
Gissourcec: hud

Comments: Not Reported
Leasename: Not Reported Wellnumber: 1

Epawell: N Hydraulica: N
Confidentia N Souddeto: Net Reported

Confidenti: N Spuddate: Not Reported Welldeptha: 0 Redrillfoo: 0

Abandonedd: Not Reported Completion: Not Reported

Directiona: Unknown Gissymbol: AOG
Site id: CAOG11000215805

hud

 Map ID:
 300

 District nun:
 1
 Api number:
 03725882

 Blm well:
 N
 Redrill can:
 Not Reported

Dryhole: N Well status: B

Operator name: M. & M. Oil Co.
County name: Los Angeles Fieldname: Los Angeles City

Area name: Any Area Section: 21
Township: 01S Range: 13W

Base meridian: SB Elevation: Not Reported

Locationde: Not Reported

Comments: Not Reported

Leasename: Not Reported Wellnumber: Epawell: Ν Hydraulica: Ν

Confidenti: Ν Spuddate: Not Reported

0 Welldeptha: Redrillfoo: 0

Not Reported Abandonedd: Completion: Not Reported

Directiona: Unknown Gissymbol: AOG

CAOG11000216047 Site id:

Map ID: 301

District nun: 03726139 Api number: 1 Blm well: Ν Redrill can: Not Reported

Dryhole: Well status: В Ν

Union Consolidated Crude Oil Co. Operator name:

County name: Los Angeles Fieldname: Los Angeles City

Area name: Any Area Section: 21 Township: 01S Range: 13W

Base meridian: SB Elevation: Not Reported

Locationde: Not Reported

Gissourcec: hud

Comments: Not Reported

15 Leasename: Not Reported Wellnumber: Epawell: Ν Hydraulica: Ν

Confidenti: Ν Spuddate: Not Reported

Welldeptha: 0 Redrillfoo: 0

Abandonedd: Not Reported Completion: Not Reported

AOG Directiona: Unknown Gissymbol:

CAOG11000216303 Site id:

Map ID: 302

District nun: 1 Api number: 03725460 Blm well: Redrill can: Not Reported Ν

Dryhole: Well status: В C. C. Harris Oil Co. Operator name:

County name: Los Angeles Fieldname: Los Angeles City

Area name: Any Area Section: 13W Township: 01S Range:

SB Elevation: Not Reported Base meridian:

Locationde: Not Reported Gissourcec: hud

Not Reported Comments:

Wellnumber: 98 Leasename: Not Reported Epawell: Ν Hydraulica:

Confidenti: Ν Spuddate: Not Reported

Welldeptha: 0

Redrillfoo:

Abandonedd: Not Reported Completion: Not Reported

Directiona: Unknown Gissymbol: AOG

Site id: CAOG11000215626

Map ID: 303

District nun: 1 Api number: 03725630

Blm well: N Redrill can: Not Reported

Dryhole: N Well status: B

Operator name: E. A. Doran Oil Co.

County name: Los Angeles Fieldname: Los Angeles City

Area name: Any Area Section: 21
Township: 01S Range: 13W

Base meridian: SB Elevation: Not Reported

Locationde: Not Reported Gissourcec: hud

Comments: Not Reported

Leasename:Mc CueWellnumber:7Epawell:NHydraulica:N

Confidenti: N Spuddate: Not Reported

Welldeptha: 0
Redrillfoo: 0

Abandonedd: Not Reported Completion: Not Reported

Directiona: Unknown Gissymbol: AOG Site id: CAOG11000215796

Map ID: 304

District nun: 1 Api number: 03725970

Blm well: N Redrill can: Not Reported

Dryhole: N Well status: B

Operator name: Parker Morrell Oil Co.

County name: Los Angeles Fieldname: Los Angeles City

Area name: Any Area Section: 21
Township: 01S Range: 13W

Base meridian: SB Elevation: Not Reported

Locationde: Not Reported Gissourcec: hud

Comments: Not Reported

Leasename: Not Reported Wellnumber: 2
Epawell: N Hydraulica: N

Confidenti: N Spuddate: Not Reported

Welldeptha: 0
Redrillfoo: 0

Abandonedd: Not Reported Completion: Not Reported Directiona: Unknown Gissymbol: AOG

Steelide CACCAAOOOAACASE

Site id: CAOG11000216135

Map ID: 305

District nun: 1 Api number: 03706322
Blm well: N Redrill can: Not Reported

Dryhole: Y Well status:

Operator name: Chevron U.S.A. Inc.
County name: Los Angeles Fieldname:

County name:Los AngelesFieldname:Any FieldArea name:Any AreaSection:23Township:01SRange:13W

Base meridian: SB Elevation: Not Reported

Locationde: Not Reported

Gissourcec: hud

Comments: Not Reported

Leasename: Edison Corehole Wellnumber: 1
Epawell: N Hydraulica: N

Confidenti: N Spuddate: Not Reported

Welldeptha: 0
Redrillfoo: 0

Abandonedd: Not Reported Completion: Not Reported

Directiona: Directionally drilled Gissymbol: PDH

Site id: CAOG11000205248

Map ID: 306

District nun: 1 Api number: 03725422
Blm well: N Redrill can: Not Reported

Dryhole: N Well status: B

Operator name: Bayers & Roberts

County name: Los Angeles Fieldname: Los Angeles City
Area name: Section: 21

Area name: Any Area Section: 21
Township: 01S Range: 13W

Base meridian: SB Elevation: Not Reported

Locationde: Not Reported Gissourcec: hud

Comments: Not Reported

Leasename: Not Reported Wellnumber: 2

Epawell: N Hydraulica: N Confidenti: N Spuddate: Not Reported

Welldeptha: 0
Redrillfoo: 0

Abandonedd: Not Reported Completion: Not Reported

Directiona: Unknown Gissymbol: AOG

Site id: CAOG11000215588

Map ID: 307

District nun: 1 Api number: 03725634
Blm well: N Redrill can: Not Reported

Dryhole: N Well status: B Operator name: E. A. Doran Oil Co.

County name: Los Angeles Fieldname: Los Angeles City

Area name: Any Area Section: 21
Township: 01S Range: 13W

Base meridian: SB Elevation: Not Reported

Locationde: Not Reported
Gissourcec: hud

Comments: Not Reported
Leasename: Mc Cue Wellnumber: 6

Leasename: Mc Cue Wellnumber: 6
Epawell: N Hydraulica: N

Confidenti: N Spuddate: Not Reported

Welldeptha: 0

Redrillfoo: 0

Abandonedd: Not Reported Completion: Not Reported

Directiona: Unknown Gissymbol: AOG

Site id: CAOG11000215800

Map ID: 308

District nun: 1 Api number: 03726154 Blm well: Ν Redrill can: Not Reported Dryhole: Well status:

Operator name: W. S. Morgan

County name: Los Angeles Fieldname: Los Angeles City

Any Area Area name: Section: 21 Township: 01S Range: 13W

SB Elevation: Not Reported Base meridian:

Not Reported Locationde: Gissourcec: hud

Comments: Not Reported

Gissourcec:

Gissourcec:

Leasename: Not Reported Wellnumber: Epawell: Ν Hydraulica: Ν

Confidenti: Ν Spuddate: Not Reported

Welldeptha: 0 Redrillfoo:

hud

hud

Not Reported Completion: Not Reported Abandonedd:

Gissymbol: Directiona: Unknown AOG Site id: CAOG11000216318

Map ID: 309 03726152 District nun: Api number: Ν Redrill can: Blm well: Not Reported Dryhole: N Well status:

Operator name: W. S. Morgan

County name: Los Angeles Fieldname: Los Angeles City Area name: Any Area Section: 21

01S Township: Range: 13W Base meridian: Not Reported SB Elevation:

Locationde: Not Reported

Not Reported Comments: Not Reported Wellnumber: Leasename: 5

Epawell: Ν Hydraulica: Ν Confidenti: Ν Spuddate:

Not Reported Welldeptha: 0 Redrillfoo: 0

Abandonedd: Not Reported Not Reported Completion:

AOG Directiona: Unknown Gissymbol: Site id: CAOG11000216316

Map ID: 310 District nun: 03725641 1 Api number: Blm well: Ν Redrill can: Not Reported

Dryhole: Ν Well status: Operator name: George Ford

County name: Los Angeles Fieldname: Los Angeles City

Area name: Any Area Section: 21 01S Township: Range: 13W

Base meridian: Elevation: Not Reported

Not Reported Locationde:

Comments: Not Reported Leasename: Not Reported

Leasename:Not ReportedWellnumber:2Epawell:NHydraulica:N

Confidenti: N Spuddate: Not Reported

Welldeptha: 0
Redrillfoo: 0

Abandonedd: Not Reported Completion: Not Reported

Directiona: Unknown Gissymbol: AOG

Site id: CAOG11000215806

Map ID: 311

District nun: 1 Api number: 03719075
Blm well: N Redrill can: Not Reported

Dryhole: N Well status: P Operator name: G. N. Bray

County name: Los Angeles Fieldname: Los Angeles City

Area name: Any Area Section: 21
Township: 01S Range: 13W

Base meridian: SB Elevation: Not Reported

Locationde: Not Reported Gissourcec: hud

Comments: Not Reported

Leasename:Not ReportedWellnumber:1Epawell:NHydraulica:N

Confidenti: N Spuddate: Not Reported

Welldeptha: 0
Redrillfoo: 0

Abandonedd: Not Reported Completion: Not Reported Directiona: Unknown Gissymbol: POG

Directiona: Unknown Gissymbol: POG Site id: CAOG11000213825

Map ID: 312

District nun: 1 Api number: 03725624
Blm well: N Redrill can: Not Reported

Dryhole: N Well status: B Operator name: E. Huntley

County name: Los Angeles Fieldname: Los Angeles City

Area name: Any Area Section: 21
Township: 01S Range: 13W

Base meridian: SB Elevation: Not Reported

Locationde: Not Reported Gissourcec: hud

Comments: Not Reported

Leasename:Not ReportedWellnumber:5Epawell:NHydraulica:N

Confidenti: N Spuddate: Not Reported

Welldeptha: 0
Redrillfoo: 0

Abandonedd: Not Reported Completion: Not Reported

Directiona: Unknown Gissymbol: AOG

Site id: CAOG11000215790

Map ID: 313 District nun:

1 Blm well: Ν

Dryhole: Ν Parker Oil Col Operator name:

County name: Los Angeles Area name: Any Area

Township: 01S SB Base meridian:

Not Reported Locationde:

Gissourcec: hud

Comments: Not Reported Leasename: Not Reported

Epawell: Ν Confidenti: Ν

Welldeptha: 0 Redrillfoo:

Not Reported Abandonedd: Directiona: Unknown

Site id: CAOG11000216183 Api number: Redrill can:

Not Reported

03726018

03723895

Well status:

Fieldname: Los Angeles City

Section: 21 Range: 13W

Elevation: Not Reported

Wellnumber: 5 Hydraulica: Ν

Spuddate: Not Reported

Completion: Not Reported

Gissymbol: AOG

Map ID: 314 District nun:

Ν Blm well: Dryhole: N

Richard E. Viertel Operator name:

County name: Los Angeles

Area name: Any Area 01S Township:

Base meridian: SB

Locationde: Not Reported

Gissourcec: hud

Not Reported Comments: Not Reported Leasename:

Epawell: Ν Confidenti: Ν

Welldeptha: 0 Redrillfoo: 0

Abandonedd: Not Reported Directiona: Unknown

Site id: CAOG11000215191 Api number:

Redrill can: Not Reported Well status:

Fieldname: Los Angeles City

Section: 21 Range: 13W

Not Reported Elevation:

Wellnumber: Hydraulica: Ν

Spuddate: Not Reported

Not Reported Completion:

POG Gissymbol:

Map ID: 315

District nun: 1 Blm well: Ν Dryhole: Ν

Operator name: Marland Co.

County name: Los Angeles Area name: Any Area

01S Township: Base meridian:

Not Reported Locationde:

Gissourcec: hud

Api number: 03723921 Redrill can: Not Reported

Well status:

Fieldname: Los Angeles City

Section: 21 Range: 13W

Elevation: Not Reported

Comments: Not Reported

Leasename: Not Reported Wellnumber: Unknown Epawell: Ν Hydraulica:

Confidenti: Ν Spuddate: Not Reported

0 Welldeptha: Redrillfoo: 0

Not Reported Abandonedd: Completion: Not Reported Directiona: Unknown Gissymbol: POG

Site id: CAOG11000215212

Map ID: 316

District nun: 03725969 Api number: 1 Blm well: Ν Redrill can: Not Reported

Dryhole: Well status: В Ν

Operator name: Parker Morrell Oil Co.

County name: Los Angeles Fieldname: Los Angeles City Area name: Any Area Section: 21

Township: 01S Range: 13W

Base meridian: SB Elevation: Not Reported

Locationde: Not Reported Gissourcec: hud

Comments: Not Reported

E. Huntley

hud

3 Leasename: Not Reported Wellnumber: Ν Epawell: Ν Hydraulica:

Confidenti: Ν Spuddate: Not Reported

Welldeptha: 0 Redrillfoo: 0

Abandonedd: Not Reported Completion: Not Reported

AOG Directiona: Unknown Gissymbol:

CAOG11000216134 Site id:

Map ID: 317

Operator name:

Gissourcec:

District nun: 1 Api number: 03725622 Blm well: Redrill can: Not Reported Ν

Dryhole: Ν Well status: В

County name: Los Angeles Fieldname: Los Angeles City

Area name: Any Area Section: 13W Township: 01S Range:

SB Elevation: Not Reported Base meridian:

Locationde: Not Reported

Not Reported Comments: Not Reported Wellnumber:

Leasename: 6 Epawell: Ν Hydraulica: Ν

Confidenti: Ν Spuddate: Not Reported Welldeptha: 0

Redrillfoo: Abandonedd: Not Reported Completion: Not Reported

Directiona: Unknown Gissymbol: AOG Site id: CAOG11000215788

Map ID: 318

District nun: 1 Api number: 03726140

Blm well: N Redrill can: Not Reported

Dryhole: N Well status: B

Dryhole: N V
Operator name: Union Consolidated Crude Oil Co.

County name: Los Angeles Fieldname: Los Angeles City

Area name: Any Area Section: 21
Township: 01S Range: 13W

Base meridian: SB Elevation: Not Reported

Locationde: Not Reported

Gissourcec: hud
Comments: Not Reported

Leasename: Not Reported Wellnumber: 14
Epawell: N Hydraulica: N

Confidenti: N Spuddate: Not Reported

Welldeptha: 0
Redrillfoo: 0

Abandonedd: Not Reported Completion: Not Reported

Directiona: Unknown Gissymbol: AOG

Site id: CAOG11000216304

Map ID: 319

District nun: 1 Api number: 03725599
Blm well: N Redrill can: Not Reported

Dryhole: N Well status:

Operator name: Doran Oil Co.
County name: Los Angeles Fieldname:

Area name: Any Area Section: 21
Township: 01S Range: 13W

Base meridian: SB Elevation: Not Reported

Locationde: Not Reported Gissourcec: hud

Comments: Not Reported

Leasename: Not Reported Wellnumber: 1
Epawell: N Hydraulica: N

Confidenti: N Spuddate: Not Reported

Welldeptha: 0
Redrillfoo: 0

Abandonedd: Not Reported Completion: Not Reported Directiona: Unknown Gissymbol: AOG

Site id. CAOCALOOOSETSE

Site id: CAOG11000215765

Map ID: 320

District nun: 1 Api number: 03725623
Blm well: N Redrill can: Not Reported

Dryhole: N Well status: E

Operator name: E. Huntley
County name: Los Angeles Fieldname: Los Angeles City

Area name: Any Area Section: 21
Township: 01S Range: 13W

Base meridian: SB Elevation: Not Reported

Locationde: Not Reported

Gissourcec: hud

Los Angeles City

Comments: Not Reported

Leasename: Not Reported Wellnumber: Epawell: Ν Hydraulica: Ν

Confidenti: Ν Spuddate: Not Reported

0 Welldeptha: Redrillfoo: 0

Abandonedd: Not Reported Completion: Not Reported

Directiona: Unknown Gissymbol: AOG

Site id: CAOG11000215789

Map ID: 321

District nun: 03719001 Api number: 1 Blm well: Ν Redrill can: Not Reported

Dryhole: Well status: Ν LA Land Co.

Operator name: County name: Los Angeles Fieldname: Los Angeles City

Area name: Any Area Section: 21 Township: 01S Range: 13W

Base meridian: SB Elevation: Not Reported

Locationde: Not Reported Gissourcec: hud

Comments: Not Reported

Leasename: Not Reported Wellnumber: Epawell: Ν Hydraulica: Ν

Confidenti: Ν Spuddate: Not Reported

Welldeptha: 0 Redrillfoo: 0

Abandonedd: Not Reported Completion: Not Reported

POG Directiona: Unknown Gissymbol:

CAOG11000213801 Site id:

Map ID: 322

District nun: 1 Api number: 03718975 Not Reported Blm well: Redrill can: Ν

Dryhole: Ν Well status:

Kenneth & Katherine Manley Operator name: County name: Los Angeles Fieldname: Los Angeles City

Area name: Any Area Section: 13W Township: 01S Range:

SB Elevation: Not Reported Base meridian:

Locationde: Not Reported Gissourcec: hud

Not Reported Comments: Beaudry Plaza Co Wellnumber: Leasename: 2

Epawell: Ν Hydraulica: Ν

Confidenti: Ν Spuddate: Not Reported

Welldeptha: 0 Redrillfoo:

Abandonedd: Not Reported Completion: Not Reported

Directiona: Unknown Gissymbol: **POG** Site id: CAOG11000213782

Map ID: 323

District nun: 1 Api number: 03725048
Blm well: N Redrill can: Not Reported
Dryhole: N Well status: P

Operator name: Dividend Oil Co.

County name: Los Angeles Fieldname: Los Angeles City

Area name:Any AreaSection:21Township:01SRange:13WBase meridian:SBElevation:Not Reported

Base meridian: SB
Locationde: Not Reported

Gissourcec: Not Reported

Comments: Not Reported Leasename: Not Reported

Leasename:Not ReportedWellnumber:1Epawell:NHydraulica:N

Confidenti: N Spuddate: Not Reported Welldeptha: 0

Redrillfoo: 0
Abandonedd: Not Reported Completion: Not Reported
Directiona: Unknown Gissymbol: POG

Directiona: Unknown Gis Site id: CAOG11000215293

Map ID: 324

District nun: 1 Api number: 03725064

Blm well: N Redrill can: Not Reported

Dryhole: N Well status: P

Operator name: Dividend Oil Co.

County name: Los Angeles Fieldname: Los Angeles City

Area name: Any Area Section: 21
Township: 01S Range: 13W

Base meridian: SB Elevation: Not Reported

Locationde: Not Reported

Gissourcec: hud
Comments: Not Reported

Leasename: Not Reported Wellnumber: 2
Epawell: N Hydraulica: N

Confidenti: N Spuddate: Not Reported Welldeptha: 0

Welldeptha: 0 Redrillfoo: 0

Abandonedd: Not Reported Completion: Not Reported Directiona: Unknown Gissymbol: POG

Site id: CAOG11000215302

 Map ID:
 325

 District nun:
 1
 Api number:
 03725099

 Blm well:
 N
 Redrill can:
 Not Reported

Dryhole: N Well status: I Operator name: Dividend Oil Co.

County name: Los Angeles Fieldname: Los Angeles City

Area name: Any Area Section: 21
Township: 01S Range: 13W

Base meridian: SB Elevation: Not Reported

Locationde: Not Reported

Gissourcec: hud

Comments: Not Reported

Leasename:Not ReportedWellnumber:3Epawell:NHydraulica:N

Confidenti: N Spuddate: Not Reported

Welldeptha: 0
Redrillfoo: 0

Abandonedd: Not Reported Completion: Not Reported

Directiona: Unknown Gissymbol: POG

Site id: CAOG11000215315

Map ID: 326

District nun: 1 Api number: 03725043
Blm well: N Redrill can: Not Reported

Dryhole: N Well status: P

Operator name: L. A. Unified School Dist.

County name: Los Angeles Fieldname: Los Angeles City

Area name:Any AreaSection:21Township:01SRange:13WBase meridian:SBElevation:365.626

Locationde: Not Reported

Gissourcec: gps Comments: 42208049.ssf

Leasename: LAUSD Wellnumber: 1B Epawell: N Hydraulica: N

Confidenti: N Spuddate: Not Reported

Welldeptha: 1029 Redrillfoo: 0

Abandonedd: Not Reported Completion: Not Reported

Directiona: Directionally drilled Gissymbol: AOB

Site id: CAOG11000194210

Map ID: 327

District nun: 1 Api number: 03725043
Blm well: N Redrill can: Not Reported

Dryhole: N Well status: F Operator name: L. A. Unified School Dist.

County name: Los Angeles Fieldname: Los Angeles City

Area name:Any AreaSection:21Township:01SRange:13WBase meridian:SBElevation:365.626

Locationde: Not Reported

Gissourcec: gps

Comments: 42208049.ssf
Leasename: LAUSD Wellnumber: 1B
Epawell: N Hydraulica: N

Confidenti: N Spuddate: Not Reported

Welldeptha: 1029 Redrillfoo: 0

Abandonedd: Not Reported Completion: Not Reported

Directiona: Directionally drilled Gissymbol: AOB

Site id: CAOG11000194211

Map ID: 328

District nun: 1 Api number: 03720503 Blm well: Ν Redrill can: Not Reported Dryhole: Υ Well status:

Operator name: Chevron U.S.A. Inc.

County name: Los Angeles Fieldname: Any Field Area name: Any Area Section: 27 Township: 01S Range: 13W SB Elevation: Not Reported Base meridian:

Locationde: Not Reported

Gissourcec: hud

Comments: Not Reported Leasename: Miller Corehole

Wellnumber: Epawell: Ν Hydraulica: Ν Ν Spuddate: Not Reported

Confidenti: Welldeptha: 0 Redrillfoo:

Not Reported Completion: Not Reported Abandonedd: Gissymbol: PDH

Directionally drilled Directiona: Site id: CAOG11000214097

Elevation:

Map ID: 329 03705144 District nun: Api number: Ν Redrill can: Blm well: Not Reported Dryhole: Υ Well status:

Atlantic Oil Company Operator name:

County name: Los Angeles Fieldname: Any Field Area name: Any Area Section: 26 01S Township: Range: 13W

Base meridian: SB Locationde: Not Reported

Gissourcec: hud Comments:

Not Reported Leasename: Atlantic-Sunray L.A. Shops Wellnumber:

Epawell: Hydraulica: Ν Spuddate: Confidenti: Ν Not Reported

Welldeptha: 0 Redrillfoo: 0

Abandonedd: Not Reported Not Reported Completion: PDH Directiona: Unknown Gissymbol:

Site id: CAOG11000204478

330 Map ID: District nun: 1

03720785 Api number: Blm well: Ν Redrill can: Not Reported

Dryhole: Well status: Ν

Operator name: Phillips Petroleum Co.

County name: Los Angeles Fieldname: Los Angeles City

Area name: Any Area Section: 28 01S Township: Range: 13W

Base meridian: Elevation: Not Reported

Not Reported Locationde:

Gissourcec: hud Not Reported

Comments: Not Reported

Leasename: Civic Center Wellnumber: Epawell: Ν Hydraulica: Ν

Confidenti: Ν Spuddate: Not Reported

0 Welldeptha: Redrillfoo: 0

Abandonedd: Not Reported Completion: Not Reported

Directiona: Directionally drilled Gissymbol: AOG

Site id: CAOG11000214315

Map ID: 331

District nun: 03705846 Api number: 1 Blm well: Ν Redrill can: Not Reported

Dryhole: Well status: Ν Α

Santa Fe Springs Mutual Oil Syndicate Operator name:

County name: Los Angeles Fieldname: Any Field Area name: Any Area Section: 26 Township: 01S Range: 13W

Base meridian: SB Elevation: Not Reported

Locationde: Not Reported

Gissourcec: hud

Comments: Not Reported

Leasename: Not Reported Wellnumber: Epawell: Ν Hydraulica: Ν

Confidenti: Ν Spuddate: Not Reported

Welldeptha: 0 Redrillfoo: 0

Abandonedd: Not Reported Completion: Not Reported

AOG Directiona: Unknown Gissymbol:

CAOG11000204960 Site id:

Map ID: 332

District nun: 1 Api number: 03706277 Blm well: Redrill can: Not Reported Ν

Dryhole: Ν Well status: В F. F. Hoard

Operator name: County name: Los Angeles Fieldname: Any Field Area name: Any Area Section: 13W Township: 01S Range:

SB Elevation: Not Reported Base meridian:

Locationde: Not Reported Gissourcec: hud

Not Reported Comments:

Wellnumber: Leasename: Not Reported Epawell: Ν Hydraulica:

Confidenti: Ν Spuddate: Not Reported

Welldeptha: 0

Redrillfoo:

Abandonedd: Not Reported Completion: Not Reported

Directiona: Unknown Gissymbol: AOG

Site id: CAOG11000205228

Api number:

Redrill can:

Well status:

Fieldname:

Api number:

Redrill can:

Well status:

Elevation:

Wellnumber:

Hydraulica:

Spuddate:

Completion:

Fieldname:

Section:

Range:

Section:

Range:

Map ID: 333 District nun: 1

Blm well: Ν Dryhole: Ν

Operator name: Joseph L. Herron

County name: Los Angeles Area name: Any Area Township: 01S

SB Base meridian:

Not Reported Locationde:

Gissourcec: hud

Comments: Not Reported Leasename: Not Reported

Epawell: Ν Confidenti: Ν

Welldeptha: 0 Redrillfoo:

Not Reported Abandonedd: Directiona: Unknown

Site id: CAOG11000204699

Elevation:

Wellnumber: Hydraulica:

Spuddate: Not Reported

03705474

Any Field

26

Ν

03706212

Any Field

26

Ν

AOG

Any Field

25

13W

13W

Not Reported

Not Reported

Not Reported

Not Reported

13W

Not Reported

Not Reported

Completion: Not Reported

Gissymbol: AOG

Map ID: 334 District nun:

Ν Blm well: Dryhole: N

Ventura Oil syndicate #1 Operator name:

County name: Los Angeles Fieldname: Area name: Any Area Section: 01S Township: Range:

Base meridian: SB

Locationde: Not Reported

Gissourcec: hud

Not Reported Comments: Not Reported Leasename:

Epawell: Ν Confidenti: Ν

Welldeptha: 0 Redrillfoo: 0

Map ID:

Blm well:

Dryhole:

District nun:

Abandonedd: Not Reported Directiona: Unknown

Site id: CAOG11000205186

335

1

Ν

Ν

Gissymbol:

03705189 Api number: Redrill can: Not Reported

Well status:

Operator name: C. Bell County name: Los Angeles Area name: Any Area Township: 01S

Base meridian:

Not Reported Locationde:

Gissourcec: hud Elevation: Not Reported

Comments: Not Reported

Leasename: Not Reported Wellnumber: 1
Epawell: N Hydraulica: N

Confidenti: N Spuddate: Not Reported

Welldeptha: 0 Redrillfoo: 0

Abandonedd: Not Reported Completion: Not Reported

Directiona: Unknown Gissymbol: AOG

Site id: CAOG11000204511

Map ID: 336

District nun: 1 Api number: 03720373
Blm well: N Redrill can: Not Reported

Dryhole: Y Well status: P

Operator name: Chevron U.S.A. Inc.

County name:Los AngelesFieldname:Any FieldArea name:Any AreaSection:26Township:01SRange:13W

Base meridian: SB Elevation: Not Reported

Locationde: Not Reported

Gissourcec: hud

Comments: Not Reported

Leasename: Seventh Day Adventist Church C Wellnumber: 1
Epawell: N Hydraulica: N

Confidenti: N Spuddate: Not Reported

Welldeptha: 0
Redrillfoo: 0

Abandonedd: Not Reported Completion: Not Reported

Directiona: Directionally drilled Gissymbol: PDH

Site id: CAOG11000214062

Map ID: 337

District nun: 1 Api number: 03725060
Blm well: N Redrill can: Not Reported

Dryhole: Y Well status: F

Operator name: Southern California Rapid Transit Dist.

County name:Los AngelesFieldname:Any FieldArea name:Any AreaSection:27Township:01SRange:13W

Base meridian: SB Elevation: Not Reported

Locationde: Not Reported

Gissourcec: hud

Comments: Not Reported

Leasename: Metrorail Unknown Wellnumber: 1
Epawell: N Hydraulica: N

Confidenti: N Spuddate: Not Reported

Welldeptha: 0

Redrillfoo: 0

Abandonedd: Not Reported Completion: Not Reported

Directiona: Unknown Gissymbol: PDH

Site id: CAOG11000215299

Map ID: 338

District nun: 1 Api number: 03720537 Blm well: Ν Redrill can: Not Reported Dryhole: Ν Well status:

Operator name: St. James Oil Corp.

County name: Los Angeles Fieldname: Union Station (ABD)

Area name: Any Area Section: 27 Township: 01S Range: 13W

SB Elevation: Not Reported Base meridian:

Not Reported Locationde: Gissourcec: hud

Comments: Not Reported

Leasename: Garey Wellnumber: 2 Epawell: Ν Hydraulica: Ν

Confidenti: Ν Spuddate: Not Reported

Welldeptha: 0 Redrillfoo:

Not Reported Completion: Not Reported Abandonedd: **POG**

Directionally drilled Gissymbol: Directiona: Site id: CAOG11000214107

Map ID: 339

03720646 District nun: Api number: Ν Redrill can: Blm well: Not Reported Dryhole: Ν Well status:

Megatoys Property, LLC Operator name:

County name: Los Angeles Fieldname: Union Station (ABD)

Area name: Any Area Section: 27 01S Township: Range: 13W Base meridian: 277' DF SB Elevation:

Locationde: DF = 10Gissourcec: opr

Not Reported Comments:

Leasename: Garey Wellnumber: 4-A Epawell: Ν Hydraulica: Ν

Confidenti: Ν Spuddate: Not Reported

Welldeptha: 0 Redrillfoo: 0

Abandonedd: Not Reported Not Reported Completion: Directionally drilled POG Directiona: Gissymbol:

Site id: CAOG11000193156

340 Map ID:

District nun: 03730254 1 Api number: Blm well: Ν Redrill can: Not Reported

Dryhole: Well status: Ν

Operator name: Megatoys Property, LLC Fieldname:

Union Station (ABD) County name: Los Angeles Area name: Any Area Section: 27 01S Township: Range: 13W Base meridian: Elevation: 254.20

Not Reported Locationde:

Gissourcec: opr

Comments: Not Reported

Leasename:GareyWellnumber:8Epawell:NHydraulica:N

Confidenti: N Spuddate: Not Reported

Welldeptha: 0
Redrillfoo: 0

Abandonedd: Not Reported Completion: Not Reported

Directiona: Unknown Gissymbol: POG

Site id: CAOG11000301684

Map ID: 341

District nun: 1 Api number: 03720640
Blm well: N Redrill can: Not Reported

Dryhole: N Well status: P

Operator name: Megatoys Property, LLC

County name: Los Angeles Fieldname: Union Station (ABD)

Area name:Any AreaSection:27Township:01SRange:13WBase meridian:SBElevation:277' DF

Locationde: DF = 10'
Gissourcec: opr

Comments: Not Reported
Leasename: Garey Wellnumber: 3

Epawell: N Hydraulica: N

Confidenti: N Spuddate: Not Reported

Welldeptha: 0
Redrillfoo: 0

Abandonedd: Not Reported Completion: Not Reported

Directiona: Directionally drilled Gissymbol: POG

Site id: CAOG11000193154

Map ID: 342

District nun: 1 Api number: 03730255
Blm well: N Redrill can: Not Reported

Dryhole: N Well status: P
Operator name: Megatoys Property, LLC

County name: Los Angeles Fieldname: Union Station (ABD)

Area name: Any Area Section: 27
Township: 01S Range: 13W
Base meridian: SB Elevation: 254.39

Locationde: Not Reported

Gissourcec: opr

Comments: Not Reported
Leasename: Garey Wellnumber:

Leasename:GareyWellnumber:9Epawell:NHydraulica:N

Confidenti: N Spuddate: Not Reported

Welldeptha: 0
Redrillfoo: 0

Abandonedd: Not Reported Completion: Not Reported Directiona: Unknown Gissymbol: POG

Directiona: Unknown Gissymbol: POG Site id: CAOG11000301685

Map ID: 343

District nun: 1 Api number: 03720722

Blm well: N Redrill can: Not Reported

Dryhole: N Well status: P

Operator name: Megatoys Property, LLC

County name: Los Angeles Fieldname: Union Station (ABD)

Area name: Any Area Section: 27
Township: 01S Range: 13W
Base meridian: SB Elevation: 277' DF

Locationde: DF=10' Gissourcec: opr

Comments: Not Reported

Leasename:GareyWellnumber:5Epawell:NHydraulica:N

Confidenti: N Spuddate: Not Reported

Welldeptha: 0 Redrillfoo: 0

Abandonedd: Not Reported Completion: Not Reported Directiona: Directionally drilled Gissymbol: POG

Directiona: Directionally drilled Gissymbol: POC Site id: CAOG11000193164

Map ID: 344

District nun: 1 Api number: 03730256

Blm well: N Redrill can: Not Reported

Dryhole: N Well status: C

Operator name: Megatoys Property, LLC

County name: Los Angeles Fieldname: Union Station (ABD)

Area name: Any Area Section: 27
Township: 01S Range: 13W
Base meridian: SB Elevation: 254.24

Locationde: Not Reported

Gissourcec: opr

Comments: Not Reported

Leasename: Garey Wellnumber: 10 Epawell: N Hydraulica: N

Confidenti: N Spuddate: Not Reported Welldeptha: 0

Redrillfoo: 0

Abandonedd: Not Reported Completion: Not Reported

Directiona: Unknown Gissymbol: POG
Site id: CAOG11000301686

Map ID: 345

District nun: 1 Api number: 03720207
Blm well: N Redrill can: Not Reported

Dryhole: N Well status:

Operator name: Megatoys Property, LLC
County name: Los Angeles Fieldname: Union Station (ABD)

Area name: Any Area Section: 27
Township: 01S Range: 13W
Base meridian: SB Elevation: 276' DF

Locationde: DF=9'
Gissourcec: opr

Comments: Not Reported

Leasename: Garey Wellnumber: 1-C Epawell: N Hydraulica: N

Confidenti: N Spuddate: Not Reported

Welldeptha: 0 Redrillfoo: 0

Abandonedd: Not Reported Completion: Not Reported

Directiona: Directionally drilled Gissymbol: POG

Site id: CAOG11000193058

Map ID: 346

District nun: 1 Api number: 03720787
Blm well: N Redrill can: Not Reported

Dryhole: N Well status: P

Operator name: Megatoys Property, LLC

County name: Los Angeles Fieldname: Union Station (ABD)

Area name:Any AreaSection:27Township:01SRange:13WBase meridian:SBElevation:277' DF

Locationde: DF = 10'
Gissourcec: opr

Comments: 80409099.ssf
Leasename: Garey Wellnumber: 6

Epawell: N Hydraulica: N Confidenti: N Spuddate: Not Reported

Welldeptha: 0

Redrillfoo: 0
Abandonedd: Not Reported Completion: Not Reported

Directiona: Directionally drilled Gissymbol: POG Site id: CAOG11000193171

Map ID: 347

District nun: 1 Api number: 03721078
Blm well: N Redrill can: Not Reported

Dryhole: N Well status:
Operator name: Megatoys Property, LLC

County name: Los Angeles Fieldname: Union Station (ABD)

Area name: Any Area Section: 27
Township: 01S Range: 13W
Base meridian: SB Elevation: 277' DF

Base meridian: SB
Locationde: DF = 11'
Gissourcec: opr

Comments: 80409099.ssf
Leasename: Garey Wellnumber: 7

Epawell: N Hydraulica: N

Confidenti: N Spuddate: Not Reported Welldeptha: 0

Redrillfoo: 0
Abandonedd: Not Reported Completion: Not Reported

Directiona: Directionally drilled Gissymbol: POG
Site id: CAOG11000193245

Map ID: 348

District nun: 1 Api number: 03700508 Blm well: Ν Redrill can: Not Reported Dryhole: Υ Well status:

Operator name: Chevron U.S.A. Inc.

County name: Los Angeles Fieldname: Any Field Area name: Any Area Section: 34 Township: 01S Range: 13W

SB Elevation: Not Reported Base meridian:

Not Reported Locationde: Gissourcec: hud

Comments:

Not Reported

Leasename: Dept. Of Recreation/Parks Core Wellnumber: 2 Epawell: Hydraulica: Ν

Confidenti: Ν Spuddate: Not Reported

Welldeptha: 0 Redrillfoo:

Not Reported Completion: Not Reported Abandonedd:

Gissymbol: PDH Directiona: Unknown

Site id: CAOG11000200864

Map ID: 349

03706327 District nun: Api number: Redrill can: Blm well: Ν Not Reported Dryhole: Υ Well status:

Industrial Royalties Co. Operator name:

County name: Los Angeles Fieldname: Any Field Area name: Any Area Section: 34 01S 13W Township: Range:

Base meridian: SB

Locationde: Not Reported

Gissourcec: hud Not Reported Comments:

Core Hole Leasename: Wellnumber: Epawell: Ν Hydraulica: Ν

Spuddate: Confidenti: Ν Not Reported

Elevation:

Welldeptha: 0 Redrillfoo: 0

Abandonedd: Not Reported Not Reported Completion: PDH Directiona: Unknown Gissymbol:

Site id: CAOG11000205253

350 Map ID:

District nun: 03720494 1 Api number: Blm well: Ν Redrill can: Not Reported

Dryhole: Well status:

Operator name: Chevron U.S.A. Inc.

County name: Los Angeles Fieldname: Any Field Area name: Any Area Section: 33 01S Township: Range: 13W Base meridian: SB Elevation: Not Reported

Not Reported Locationde:

Gissourcec: hud Not Reported

Comments: Not Reported

Leasename: Greyhound Corehole Wellnumber: 1

Epawell: N Hydraulica: N Confidenti: N Spuddate: Not Reported

Confidenti: N
Welldeptha: 0
Redrillfoo: 0

Abandonedd: Not Reported Completion: Not Reported

Directiona: Directionally drilled Gissymbol: PDH

Site id: CAOG11000214096

Map ID: 351

District nun: 1 Api number: 03720645
Blm well: N Redrill can: Not Reported

Dryhole: N Well status: P

Operator name: Chalmers-Santa Fe LLC

County name: Los Angeles Fieldname: Union Station (ABD)

Area name:Any AreaSection:34Township:01SRange:13WBase meridian:SBElevation:252.388

Locationde: Not Reported

Gissourcec: gps Comments: 80409099.ssf

Leasename: SFRR Unit Wellnumber: 2
Epawell: N Hydraulica: N

Confidenti: N Spuddate: Not Reported

Welldeptha: 0
Redrillfoo: 0

Abandonedd: Not Reported Completion: Not Reported

Directiona: Directionally drilled Gissymbol: POG

Site id: CAOG11000193155

Map ID: 352

District nun: 1 Api number: 03720432
Blm well: N Redrill can: Not Reported

Dryhole: N Well status: F Operator name: Chalmers-Santa Fe LLC

County name: Los Angeles Fieldname: Union Station (ABD)

Area name:Any AreaSection:34Township:01SRange:13WBase meridian:SBElevation:258.076

Locationde: Not Reported

Gissourcec: gps

Comments: 80409099.ssf
Leasename: SFRR Unit Wellnumber: 1
Epawell: N Hydraulica: N

Confidenti: N Spuddate: Not Reported

Welldeptha: 0
Redrillfoo: 0

Abandonedd: Not Reported Completion: Not Reported

Directiona: Directionally drilled Gissymbol: POG

Site id: CAOG11000193109

Map ID: 353

District nun: 1 Api number: 03705161 Blm well: Ν Redrill can: Not Reported Dryhole: Ν Well status:

Operator name: Atlantic Richfield Company

County name: Los Angeles Fieldname: Union Station (ABD)

Area name: Any Area Section: 34 Township: 01S Range: 13W Not Reported

SB Elevation: Base meridian:

Not Reported Locationde: Gissourcec: hud

Comments: Not Reported

Leasename: L.A. River Fee Wellnumber: Epawell: Ν Hydraulica: Ν

Confidenti: Ν Spuddate: Not Reported

Welldeptha: 0 Redrillfoo:

Not Reported Completion: Not Reported Abandonedd:

Directionally drilled Gissymbol: PDH Directiona: Site id: CAOG11000204490

Map ID: 354

District nun: Api number: 03701125 Ν Redrill can: Blm well: Not Reported Dryhole: N Well status:

Atlantic Richfield Company Operator name:

County name: Los Angeles Fieldname: Boyle Heights (ABD)

Area name: Any Area Section: 35 01S 13W Township: Range:

Base meridian: Not Reported SB Elevation:

Locationde: Not Reported

Gissourcec: hud

Not Reported Comments:

Leasename: Industrial Community Wellnumber: 1-1 Epawell: Hydraulica: Ν Ν

Confidenti: Ν Spuddate: Not Reported

Welldeptha: 0 Redrillfoo: 0

Abandonedd: Not Reported Not Reported Completion: Directionally drilled POG Directiona: Gissymbol:

Site id: CAOG11000201099

355 Map ID: District nun: 1 Api number: 03701152 Blm well: Ν Redrill can: Not Reported

Dryhole: Well status: Ν

Operator name: Atlantic Richfield Company

County name: Los Angeles Fieldname: Boyle Heights (ABD) Area name: Any Area Section: 35

01S Township: Range: 13W

Base meridian: SB Elevation: Not Reported

Locationde: Not Reported

Gissourcec: hud

Comments: Not Reported

Leasename: Industrial Community Wellnumber: 1-4 Epawell: Ν Hydraulica: Ν

Confidenti: Ν Spuddate: Not Reported

0 Welldeptha: Redrillfoo: 0

Abandonedd: Not Reported Completion: Not Reported

Directiona: Directionally drilled Gissymbol: POG

CAOG11000201101 Site id:

Map ID: 356

District nun: 03701153 Api number: 1 Blm well: Ν Redrill can: Not Reported

Dryhole: Ν Well status:

Atlantic Richfield Company Operator name:

County name: Los Angeles Fieldname: Boyle Heights (ABD)

Area name: Any Area Section: Township: 01S Range: 13W

Base meridian: SB Elevation: Not Reported

Locationde: Not Reported

Gissourcec: hud Comments: Not Reported

Leasename: Industrial Community Wellnumber:

1A-5 Epawell: Ν Hydraulica: Spuddate: Not Reported

Confidenti: Ν Welldeptha: 0

Redrillfoo: 0

Abandonedd: Not Reported Completion: Not Reported POG

Directionally drilled Directiona: Gissymbol: CAOG11000201102 Site id:

Map ID: 357

District nun: 1 Api number: 03720600 Not Reported Blm well: Redrill can: Ν

Dryhole: Well status:

Phillips Petroleum Company Operator name:

County name: Los Angeles Fieldname: Any Field Area name: Any Area Section: 13W 01S Range: Township:

SB Elevation: Not Reported Base meridian:

Locationde: Not Reported

Gissourcec: hud

Not Reported Comments:

Leasename: Signal-Standard-Exley Wellnumber: Epawell: Ν Hydraulica:

Confidenti: Ν Spuddate: Not Reported

Welldeptha: 0 Redrillfoo: 0

Abandonedd: Not Reported Completion: Not Reported

Directiona: Directionally drilled Gissymbol: PDH

Site id: CAOG11000214140

Map ID: 358

District nun: 1 Api number: 03705160 Blm well: Ν Redrill can: Not Reported Υ Dryhole: Well status:

Operator name: Atlantic Richfield Company

County name: Los Angeles Fieldname: Any Field Area name: Any Area Section: 34 Township: 01S Range: 13W

SB Elevation: Not Reported Base meridian:

Not Reported Locationde:

Gissourcec: hud

Comments: Not Reported

Leasename: L.A. River Community Wellnumber: 1-1 Epawell: Ν Hydraulica: Ν

Confidenti: Ν Spuddate: Not Reported

Welldeptha: 0 Redrillfoo:

Not Reported Completion: Not Reported Abandonedd: PDH

Directionally drilled Gissymbol: Directiona: Site id: CAOG11000204489

Map ID: 359

03706324 District nun: Api number: Ν Redrill can: Blm well: Not Reported Dryhole: Υ Well status:

Chevron U.S.A. Inc. Operator name:

County name: Los Angeles Fieldname: Any Field Area name: Any Area Section: 33 01S 13W Township: Range:

Elevation:

Base meridian: SB Locationde: Not Reported

Gissourcec: hud Not Reported Comments:

Kohler Corehole Leasename: Wellnumber: Epawell: Ν Hydraulica: Ν

Confidenti: Ν Spuddate: Not Reported

Welldeptha: 0 Redrillfoo: 0

Abandonedd: Not Reported Not Reported Completion: PDH Directiona: Unknown Gissymbol:

Site id: CAOG11000205250

360 Map ID:

District nun: 03705996 1 Api number: Blm well: Ν Redrill can: Not Reported Dryhole: Well status:

Operator name: Chevron U.S.A. Inc.

County name: Los Angeles Fieldname: Any Field Area name: Any Area Section: 34 01S Township: Range: 13W Base meridian: SB Elevation: Not Reported

Not Reported Locationde:

Gissourcec: hud Not Reported

Spuddate:

Not Reported

Comments: Not Reported

Leasename: Southern Pacific 57 Wellnumber: 1

Epawell: N Hydraulica: N

Confidenti: N Welldeptha: 0

Redrillfoo: 0

Abandonedd: Not Reported Completion: Not Reported

Directiona: Unknown Gissymbol: PDH

Site id: CAOG11000205061

Map ID: 361

District nun: 1 Api number: 03705484
Blm well: N Redrill can: Not Reported

Dryhole: Y Well status: P

Operator name: D. Herbert Hostetter

County name:Los AngelesFieldname:Any FieldArea name:Any AreaSection:3Township:02SRange:13W

Base meridian: SB Elevation: Not Reported

Locationde: Not Reported

Gissourcec: hud
Comments: Not Reported

Leasename: Not Reported Wellnumber: 1

Epawell: N Hydraulica: N Confidenti: N Spuddate: Not Reported

Welldeptha: 0
Redrillfoo: 0

Abandonedd: Not Reported Completion: Not Reported

Directiona: Unknown Gissymbol: PDH

Site id: CAOG11000204706

Map ID: 362

District nun: 1 Api number: 03725218

Blm well: N Redrill can: Not Reported

Dryhole: Y Well status: I Operator name: Dynamic Builders Inc.

County name: Los Angeles Fieldname: Any Field
Area name: Any Area Section: 3
Township: 02S Range: 13W

Base meridian: SB Elevation: Not Reported

Locationde: Not Reported

Gissourcec: hud
Comments: Not Reported

Leasename: Unknown Wellnumber:
Epawell: N Hydraulica:

Confidenti: N Spuddate: Not Reported

Welldeptha: 0

Redrillfoo: 0

Abandonedd: Not Reported Completion: Not Reported Directiona: Unknown Gissymbol: PDH

Site id: CAOG11000215412

4

Map ID: 363

District nun: 1 Api number: 03721126 Blm well: Ν Redrill can: Not Reported Υ Dryhole: Well status:

Operator name: Chevron U.S.A. Inc.

County name: Los Angeles Fieldname: Any Field Any Area Area name: Section: Township: 02S Range: 13W Not Reported

SB Elevation: Base meridian:

Not Reported Locationde: Gissourcec:

hud Comments: Not Reported

Leasename: Blue Diamond Wellnumber: Epawell: Ν Hydraulica: Ν

Confidenti: Ν Spuddate: Not Reported

Welldeptha: 0 Redrillfoo:

Not Reported Completion: Not Reported Abandonedd:

PDH Directionally drilled Gissymbol: Directiona: CAOG11000214580 Site id:

Map ID: 364

03720287 District nun: Api number: Blm well: Ν Redrill can: Not Reported Dryhole: Υ Well status:

Phillips Petroleum Company Operator name:

County name: Los Angeles Fieldname: Any Field Area name: Any Area Section: 02S 13W Township: Range:

Base meridian: SB Elevation: Not Reported

Locationde: Not Reported

Gissourcec: hud

Not Reported Comments:

Signal-Union-Budd E.H. Wellnumber: Leasename: Epawell: Ν Hydraulica: Ν

Spuddate: Confidenti: Ν Not Reported Welldeptha: 0

Redrillfoo: 0

Abandonedd: Not Reported Completion: Not Reported Directiona: Directionally drilled Gissymbol: PDH

Site id: CAOG11000214036

GEOCHECK VERSION 2.1 PUBLIC WATER SUPPLY SYSTEM INFORMATION

PWS SUMMARY:

Map ID:

1

PWS Water Well Information:

Epa region: 09 State: CA

Pwsid: CA1910005

Pwsname: LOS ANGELES CO WW DIST 40 REG 38 LAKE LA

City served:Not ReportedState served:CAZip served:Not ReportedFips county:06037Status:ActivePop srvd:12867

Pwssvcconn: 3516 Source: Purch_surface_water

Pws type: CWS Owner: Local_Govt

Contact: ARIKI, ADAM Contactor gname: ARIKI, ADAM

Contact phone: 626-300-3300 Contact address1: P.O. BOX 1460
Contact address2: Not Reported Contact city: ALHAMBRA
Contact state: CA Contact zip: 91802-1460

Activity code: A

Facid: 6180

Facname: CL2 - WELL 38-4 & -3 XCLD

Facility type: Treatment_plant Activity code: A

Treatment obj: disinfection Treatment process: gaseous chlorination, post

Location Information:

Name: LOS ANGELES CO WW DIST 40 REG 38 LAKE LA

Pwstypcd: CWS Primsrccd: SWP

Popserved: 12867

Add1: P.O. BOX 1460 Add2: Not Reported

City: ALHAMBRA State: CA

 Zip:
 91802-1460
 Phone:
 626-300-3300

 Cityserv:
 Not Reported
 Cntyserv:
 Los Angeles

 Stateserv:
 CA
 Zipserv:
 Not Reported

PWS ID: CA1910005

Date Initiated: Not Reported Date Deactivated: Not Reported

PWS Name: LOS ANGELES CO WW DIST 38-LAKE L.A.

ALHAMBRA, CA 91803

Addressee / Facility: Not Reported

Facility Latitude: 34 03 36 Facility Longitude: 118 14 54

City Served: LAKE LOS ANGELE

Treatment Class: Mixed (treated and untreated) Population: 11166

Violations information not reported.

Map ID: 2

Epa region: 09 State: CA

Pwsid: CA2210927

Pwsname: YOSEMITE BUG HOSTEL

City served:Not ReportedState served:CAZip served:Not ReportedFips county:06043Status:ActivePop srvd:120

Pwssvcconn:21Source:GroundwaterPws type:TNCWSOwner:Private

Contact: SHAW, DOUGLAS Contactor gname: SHAW, DOUGLAS

Contact phone: 209-966-6666 Contact address1: P.O. BOX 81
Contact address2: Not Reported Contact city: MIDPINES
Contact state: CA Contact zip: 95345

Activity code: A

Facid: 2

Facname: TREATED WELL 01 - HYPOCL

Facility type: Treatment_plant Activity code: A

Treatment obj: disinfection Treatment process: hypochlorination, post

Facid: 4023

Facname: TREATED WELL 01 - HYPOCL

Facility type: Treatment_plant Activity code: A

Treatment obj: disinfection Treatment process: hypochlorination, post

Location Information:

Name: YOSEMITE BUG HOSTEL

Pwstypcd: TNCWS Primsrccd: GW

Popserved: 120
Add1: P.O. BOX 81
Add2: Not Reported

City: MIDPINES State: CA

Zip:95345Phone:209-966-6666Cityserv:Not ReportedCntyserv:MariposaStateserv:CAZipserv:Not Reported

Enforcement Information:

Violation id: 911002 Orig cd: S

Enf fy: 2009 Enf act date: 02/25/2009 Enf act detail: St Violation/Reminder Notice Enf act cat: Informal

Enforcement Information:

Violation id: 711001 Orig cd: S

Enf fy: 2008 Enf act date: 04/07/2008 Enf act detail: St Compliance achieved Enf act cat: Resolving

Enforcement Information:

Violation id: 711001 Orig cd: S

Enf fy: 2008 Enf act date: 04/07/2008 Enf act detail: St AO (w/o penalty) issued Enf act cat: Formal

Violations Information:

 Violation id:
 911002
 Orig cd:
 S

 State:
 CA
 Viol fy:
 2008

Contamcd: 3100

Contamnm: Coliform (TCR)

Viol code: 23

Viol name: Monitoring, Routine Major (TCR)

Rule code: 110

Rule name: TCR

Violmeasur: Not Reported Unitmeasur: Not Reported

10/01/2008 State mcl: Not Reported Cmpbdt:

Cmpedt: 12/31/2008

Violations Information:

711001 S Violation id: Orig cd: 2007 State: CA Viol fy:

Contamcd: 1040 Contamnm: Nitrate Viol code: 03

Monitoring, Regular Viol name:

Rule code: 331 **Nitrates** Rule name:

Violmeasur: Not Reported Unitmeasur: Not Reported Not Reported Cmpbdt: 01/01/2007 State mcl: 12/31/2007 Cmpedt:

PWS ID: CA2210927

Date Deactivated: Not Reported Date Initiated: 9205

WHISPERING PINES RECOVERY CENTER PWS Name:

LOS ANGELES, CA 90053

Addressee / Facility: Not Reported

Facility Latitude: 34 03 12 Facility Longitude: 118 14 18

City Served: NC NEVADA FALLS

Treatment Class Not Reported Population: Not Reported

Violations information not reported.

ENFORCEMENT INFORMATION:

Truedate: 03/31/2009 Pwsid: CA2210927

Pwsname: Yosemite Bug Hostel

Retpopsrvd: 120 NC: Pwstypecod:

Vioid: 0711001 Contaminant: **NITRATE**

Viol. Type:

Complperbe: 1/1/2007 0:00:00 Complperen: 12/31/2007 0:00:00

4/7/2008 0:00:00 Enfdate:

Enf action: State Compliance Achieved

Not Reported Violmeasur:

Truedate: 03/31/2009 Pwsid: CA2210927

Yosemite Bug Hostel Pwsname:

NC Retpopsrvd: 120 Pwstypecod: Vioid: 0711001 Contaminant: **NITRATE**

Viol. Type:

Complperbe: 1/1/2007 0:00:00

Complperen: 12/31/2007 0:00:00 Enfdate: 4/7/2008 0:00:00

Enf action: State AO (w/o Penalty) Issued

Violmeasur: Not Reported

WHISPERING PINES RECOVERY System Name: Violation Type: Initial Tap Sampling for Pb and Cu

LEAD & COPPER RULE Contaminant: Compliance Period: 1993-07-01 - 2015-12-31

Violation ID: 95V0001

Enforcement Date: Not Reported Enf. Action: Not Reported

GEOCHECK VERSION 2.1 PUBLIC WATER SUPPLY SYSTEM INFORMATION

PWS SUMMARY:

ENFORCEMENT INFORMATION:

System Name: Yosemite Bug Hostel

Violation Type: Initial Tap Sampling for Pb and Cu

Contaminant: LEAD & COPPER RULE

Compliance Period: 7/1/1993 0:00:00 - 12/31/2025 0:00:00

Violation ID: 95V0001

Enforcement Date: No Enf Action as of Enf. Action: 10/17/2006 0:00:00

System Name: Yosemite Bug Hostel

Violation Type: Initial Tap Sampling for Pb and Cu

Contaminant: LEAD & COPPER RULE

Compliance Period: 7/1/1993 0:00:00 - 12/31/2025 0:00:00

Violation ID: 95V0001

Enforcement Date: 4/12/2007 0:00:00 Enf. Action: Not Reported

System Name: YOSEMITE BUG HOSTEL
Violation Type: Initial Tap Sampling for Pb and Cu

Contaminant: LEAD & COPPER RULE Compliance Period: 1993-07-01 - 2015-12-31

Violation ID: 95V0001

Enforcement Date: Not Reported Enf. Action: Not Reported

CONTACT INFORMATION:

Name: Yosemite Bug Hostel

Population: 120

Contact: Douglas Shaw Phone: Not Reported

Address: P.O. Box 81 Address 2: Midpines

CA, 95 20996

CALIFORNIA GOVERNMENT WELL RECORDS SEARCHED

PWS: Public Water Systems

Source: EPA/Office of Drinking Water

Telephone: 202-564-3750

Public Water System data from the Federal Reporting Data System. A PWS is any water system which provides water to at

least 25 people for at least 60 days annually. PWSs provide water from wells, rivers and other sources.

PWS ENF: Public Water Systems Violation and Enforcement Data

Source: EPA/Office of Drinking Water

Telephone: 202-564-3750

Violation and Enforcement data for Public Water Systems from the Safe Drinking Water Information System (SDWIS) after

August 1995. Prior to August 1995, the data came from the Federal Reporting Data System (FRDS).

USGS Water Wells: USGS National Water Inventory System (NWIS)

This database contains descriptive information on sites where the USGS collects or has collected data on surface water and/or groundwater. The groundwater data includes information on wells, springs, and other sources of groundwater.

State Wetlands Data: Wetland Inventory Source: Department of Fish & Game

Telephone: 916-445-0411

Water Well Database

Source: Department of Public Health

Telephone: 916-651-9648

California Drinking Water Quality Database Source: Department of Health Services

Telephone: 916-324-2319

The database includes all drinking water compliance and special studies monitoring for the state of California since 1984. It consists of over 3,200,000 individual analyses along with well and water system information.

California Oil and Gas Well Locations Source: Department of Conservation

Telephone: 916-323-1779

Oil and Gas well locations in the state.

STREET AND ADDRESS INFORMATION

© 2015 TomTom North America, Inc. All rights reserved. This material is proprietary and the subject of copyright protection and other intellectual property rights owned by or licensed to Tele Atlas North America, Inc. The use of this material is subject to the terms of a license agreement. You will be held liable for any unauthorized copying or disclosure of this material.

Appendix C EDR Report Governmental Database Search Results





(THIS PAGE INTENTIONALLY LEFT BLANK)

LA Union Station 800 N Alameda St Los Angeles, CA 90012

Inquiry Number: 4611575.2s

May 06, 2016

The EDR Radius Map™ Report with GeoCheck®

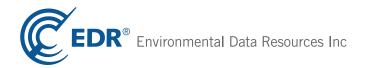


TABLE OF CONTENTS

SECTION	PAGE
Executive Summary	ES1
Overview Map.	2
Detail Map.	
Map Findings Summary.	4
Map Findings	8
Orphan Summary	
Government Records Searched/Data Currency Tracking.	GR-1
GEOCHECK ADDENDUM	
Physical Setting Source Addendum	A-1
Physical Setting Source Summary	A-2
Physical Setting Source Map	A-7
Physical Setting Source Map Findings.	A-8
Physical Setting Source Records Searched.	PSGR-1

Thank you for your business.
Please contact EDR at 1-800-352-0050
with any questions or comments.

Disclaimer - Copyright and Trademark Notice

This Report contains certain information obtained from a variety of public and other sources reasonably available to Environmental Data Resources, Inc. It cannot be concluded from this Report that coverage information for the target and surrounding properties does not exist from other sources. NO WARRANTY EXPRESSED OR IMPLIED, IS MADE WHATSOEVER IN CONNECTION WITH THIS REPORT. ENVIRONMENTAL DATA RESOURCES, INC. SPECIFICALLY DISCLAIMS THE MAKING OF ANY SUCH WARRANTIES, INCLUDING WITHOUT LIMITATION, MERCHANTABILITY OR FITNESS FOR A PARTICULAR USE OR PURPOSE. ALL RISK IS ASSUMED BY THE USER. IN NO EVENT SHALL ENVIRONMENTAL DATA RESOURCES, INC. BE LIABLE TO ANYONE, WHETHER ARISING OUT OF ERRORS OR OMISSIONS, NEGLIGENCE, ACCIDENT OR ANY OTHER CAUSE, FOR ANY LOSS OF DAMAGE, INCLUDING, WITHOUT LIMITATION, SPECIAL, INCIDENTAL, CONSEQUENTIAL, OR EXEMPLARY DAMAGES. ANY LIABILITY ON THE PART OF ENVIRONMENTAL DATA RESOURCES, INC. IS STRICTLY LIMITED TO A REFUND OF THE AMOUNT PAID FOR THIS REPORT. Purchaser accepts this Report "AS IS". Any analyses, estimates, ratings, environmental risk levels or risk codes provided in this Report are provided for illustrative purposes only, and are not intended to provide, nor should they be interpreted as providing any facts regarding, or prediction or forecast of, any environmental risk for any property. Only a Phase I Environmental Site Assessment performed by an environmental professional can provide information regarding the environmental risk for any property. Additionally, the information provided in this Report is not to be construed as legal advice.

Copyright 2016 by Environmental Data Resources, Inc. All rights reserved. Reproduction in any media or format, in whole or in part, of any report or map of Environmental Data Resources, Inc., or its affiliates, is prohibited without prior written permission.

EDR and its logos (including Sanborn and Sanborn Map) are trademarks of Environmental Data Resources, Inc. or its affiliates. All other trademarks used herein are the property of their respective owners.

EXECUTIVE SUMMARY

A search of available environmental records was conducted by Environmental Data Resources, Inc (EDR). The report was designed to assist parties seeking to meet the search requirements of EPA's Standards and Practices for All Appropriate Inquiries (40 CFR Part 312), the ASTM Standard Practice for Environmental Site Assessments (E 1527-13) or custom requirements developed for the evaluation of environmental risk associated with a parcel of real estate.

TARGET PROPERTY INFORMATION

ADDRESS

800 N ALAMEDA ST LOS ANGELES, CA 90012

COORDINATES

Latitude (North): 34.0561540 - 34° 3′ 22.15" Longitude (West): 118.2359610 - 118° 14′ 9.45"

Universal Tranverse Mercator: Zone 11 UTM X (Meters): 385930.9 UTM Y (Meters): 3768876.8

Elevation: 283 ft. above sea level

USGS TOPOGRAPHIC MAP ASSOCIATED WITH TARGET PROPERTY

Target Property Map: 5630795 LOS ANGELES, CA

Version Date: 2012

West Map: 5630741 HOLLYWOOD, CA

Version Date: 2012

AERIAL PHOTOGRAPHY IN THIS REPORT

Portions of Photo from: 20120505 Source: USDA

MAPPED SITES SUMMARY

Target Property Address: 800 N ALAMEDA ST LOS ANGELES, CA 90012

Click on Map ID to see full detail.

MAP ID	SITE NAME	ADDRESS	DATABASE ACRONYMS	RELATIVE ELEVATION	DIST (ft. & mi.) DIRECTION
A1		LA UPT UNION STATION	CHMIRS		TP
A2	SOUTHERN CALIFORNIA	800 N ALAMEDA ST	HAZNET		TP
A3	AMTRAK	800 N ALAMEDA ST	HAZNET		TP
A4	LOS ANGELES UNION ST	800 N ALAMEDA ST	FINDS, ECHO		TP
A5	AMTRAK	800 N ALAMEDA ST	HAZNET		TP
A6		800 N ALAMEDA BLVD	ERNS		TP
A7	METROPOLITAN WATER D	800 N ALAMEDA ST	HAZNET		TP
A8	UNION STATION	800 NORTH ALAMEDA ST	SEMS-ARCHIVE		TP
A9	LOS ANGELES UNION ST	800 N ALAMEDA ST	RCRA-LQG		TP
A10		LOS ANGELES UNION ST	CHMIRS		TP
A11		LOS ANGELES UNION TE	CHMIRS		TP
A12	NATIONAL RAILROAD PA	800 ALAMEDA	NPDES, LA Co. Site Mitigation		TP
A13		800 N ALAMEDA BLVD	ERNS		TP
A14	NATIONAL RAILROAD PA	800 N ALAMEDA ST	HAZNET		TP
A15		800 N ALAMEDA	ERNS		TP
A16	L A UNION PASSENGER	800 N ALAMEDA ST	SWEEPS UST, HIST UST, CA FID UST, EMI, WDS		TP
A17		800 N ALAMEDA	ERNS		TP
A18		UNION STATION PASSEN	ERNS		TP
A19	CATELLUS DEVELOPMENT	800 N ALAMEDA	HAZNET, NPDES		TP
A20		800 NORTH ALAMEDA ST	ERNS		TP
A21	LOS ANGELES UNION ST	800 N ALAMEDA ST	NPDES		TP
22	LA TO PASADENA METRO		SLIC	Lower	1 ft.
B23	GOLDEN NATURAL CO	934 AVILA ST	RCRA-LQG	Higher	19, 0.004, ENE
C24	REHN W L	496 MACY	EDR Hist Auto	Lower	32, 0.006, ENE
D25		880 N ALAMEDA ST	EDR Hist Auto	Lower	32, 0.006, NW
E26	L A UNION PASSENGER	726 N ALAMEDA ST	SWEEPS UST, CA FID UST	Lower	34, 0.006, WSW
E27	LEE HONG	714 N ALAMEDA ST	EDR Hist Auto	Lower	36, 0.007, WSW
E28	METROPOLITAN WATER D	700 N ALAMEDA STREET	UST, FINDS, ECHO	Lower	36, 0.007, SW
29	METRO RAIL	UNION STATION	SLIC	Lower	46, 0.009, West
B30	GOLDEN LUBRICANTS IN	505 MACY	EDR Hist Auto	Lower	65, 0.012, ENE
E31	SAM MUN	719 N ALAMEDA ST	EDR Hist Cleaner	Lower	75, 0.014, WSW
E32	PACIFIC COAST SERVIC	701 N ALAMEDA ST	EDR Hist Auto	Lower	76, 0.014, SW
C33	PALETTA BARI	520 MACY	EDR Hist Auto	Lower	82, 0.016, ENE
C34	MAHMOUD M KOBAISSI	530 MACY ST	SWEEPS UST, CA FID UST	Lower	104, 0.020, ENE
F35	ABREGO JOSE	414 BAUCHET ST	EDR Hist Cleaner	Higher	113, 0.021, NE
D36	U.S. POSTAL SERVICE	900 ALAMEDA ST N	LUST	Higher	129, 0.024, NNW
D37	TERMINAL ANNEX	900 N ALAMEDA	HIST UST	Higher	129, 0.024, NNW
D38	USPS	900 N ALAMEDA ST	RCRA NonGen / NLR, FINDS, ECHO	Higher	129, 0.024, NNW
D39	U S POST OFFICE	900 N ALAMEDA ST	SWEEPS UST, CA FID UST	Higher	129, 0.024, NNW

Target Property Address: 800 N ALAMEDA ST LOS ANGELES, CA 90012

MAP ID	SITE NAME	ADDRESS	DATABASE ACRONYMS	RELATIVE ELEVATION	DIST (ft. & mi.) DIRECTION
C40	RENALDO GUSTAV	546 MACY	EDR Hist Auto	Lower	139, 0.026, East
D41	JEFFRIES G W	853 N ALAMEDA ST	EDR Hist Auto	Higher	156, 0.030, NNW
G42	SO CAL GAS/ALISO MGP	KELLER ST., VIGNES S	ENVIROSTOR, VCP	Lower	169, 0.032, SE
H43	CHEVRON STATION NO.	901 ALAMEDA ST N	LUST	Higher	200, 0.038, NNW
H44		901 N ALAMEDA ST	EDR Hist Auto	Higher	200, 0.038, NNW
H45	JOE BEZERRA CHEVRON	901 N ALAMEDA ST	SWEEPS UST, HIST UST	Higher	200, 0.038, NNW
H46	CHEVRON STATION #9-8	901 N ALAMEDA ST	UST	Higher	200, 0.038, NNW
147	HYDRILL INC	1000 ALHAMBRA AVE	SWEEPS UST, CA FID UST	Higher	215, 0.041, NNE
148	THE CALIFORNIA ENDOW	1000 ALAMEDA ST. N.	LUST	Higher	215, 0.041, NNE
149		1020 N VIGNES ST	EDR Hist Auto	Higher	221, 0.042, NNE
F50	MOGUL CORPORATION	967 VIGNES	HIST CORTESE	Higher	281, 0.053, NE
F51	MOGUL CORP WESTERN D	967 N VIGNES ST	SEMS-ARCHIVE, RCRA-SQG, FINDS, ECHO	Higher	281, 0.053, NE
F52	MOGUL CORPORATION	967 VIGNES	ENVIROSTOR, LA Co. Site Mitigation	Higher	281, 0.053, NE
J53	B M SERVIE	620 N ALAMEDA ST	EDR Hist Auto	Lower	290, 0.055, SW
54	MUN SAM	518 N LOS ANGELES ST	EDR Hist Cleaner	Higher	306, 0.058, West
H55	ARCO SERVICE STATION	701 N MAIN ST	SWEEPS UST, CA FID UST	Higher	316, 0.060, NNW
K56	SO CAL GAS/ALISO A M	KELLER ST., VIGNES S	EDR MGP	Lower	325, 0.062, ESE
L57	MIKA CORP.	712 VIGNES ST	SWEEPS UST, CA FID UST	Higher	328, 0.062, ESE
L58	LA LYON STREET STORA	735 LYON ST	RCRA-SQG, FINDS, ECHO	Higher	346, 0.066, ESE
M59	ENCINAS FRANK	651 N MAINE AVE	EDR Hist Auto	Higher	360, 0.068, NW
N60	S/P CO	501 COMMERCIAL ST	SWEEPS UST, CA FID UST	Lower	361, 0.068, SSE
N61	CALTRANS - COMMERCIA	501 E. COMMERCIAL ST	SLIC	Lower	361, 0.068, SSE
N62	CALTRANS - COMMERCIA	501 COMMERCIAL	SLIC, HIST CORTESE	Lower	361, 0.068, SSE
M63	WEST COAST AUTO PART	649 N MAINE AVE	EDR Hist Auto	Higher	363, 0.069, NW
H64	GIBBS REALTY	739 N MAIN ST	SWEEPS UST, CA FID UST	Higher	365, 0.069, NNW
O65	LA COMMERCIAL ST TRA	444 COMMERCIAL ST	RCRA-SQG, FINDS, ECHO	Lower	381, 0.072, South
O66	COMMERCIAL STREET TR	430 COMMERCIAL STREE	RCRA-LQG	Lower	384, 0.073, South
O67	DEPT OF TRANSPORTATI	430 COMMERCIAL ST	CA FID UST	Lower	384, 0.073, South
O68	RASMUSSEN A M	418 ALISO ST	EDR Hist Auto	Lower	390, 0.074, South
G69	PBR REALTY LLC	531 COMMERCIAL ST	LUST, SLIC	Lower	401, 0.076, SSE
N70	PROPERTY	510 E COMMERCIAL ST	HIST UST	Lower	406, 0.077, SSE
71	JOHN PETTIT	1028 N ALAMEDA ST	CA FID UST	Higher	437, 0.083, North
K72	SO CAL GAS/ALISO SIT	TEMPLE/VIGNES/LYON/K	ENVIROSTOR, VCP	Lower	455, 0.086, SE
P73	LOS ANGELES POLICE D	620 COMMERCIAL ST	RCRA-CESQG	Lower	457, 0.087, SSE
N74	XEPLATES NICHOLAS	1151/2 COMMERCIAL ST	EDR Hist Cleaner	Lower	460, 0.087, SSE
N75	WIRICHAGA FRANCISCO	1151/2 E COMMERCIAL	EDR Hist Cleaner	Lower	462, 0.087, SSE
N76	LEE ON	1111/2 E COMMERCIAL	EDR Hist Cleaner	Lower	462, 0.087, SSE
Q77	HOP YUN	219 ALISO ST	EDR Hist Cleaner	Lower	465, 0.088, WSW
78	UNG HENRY	426 N LOS ANGELES ST	EDR Hist Auto	Higher	465, 0.088, WSW

Target Property Address: 800 N ALAMEDA ST LOS ANGELES, CA 90012

MAP ID	SITE NAME	ADDRESS	DATABASE ACRONYMS	RELATIVE ELEVATION	DIST (ft. & mi.) DIRECTION
Q79	YICK SAM	217 ALISO ST	EDR Hist Cleaner	Lower	474, 0.090, WSW
R80	RIVERA T M	610 N MAINE AVE	EDR Hist Auto	Higher	479, 0.091, WNW
K81	ALISO SECTOR A DENNY	530 RAMIREZ STREET	ENVIROSTOR, VCP, LA Co. Site Mitigation	Lower	481, 0.091, ESE
K82	SO CAL GAS/ALISO MGP	KELLER ST, VIGNES ST	ENVIROSTOR, VCP	Lower	488, 0.092, ESE
Q83	YICK L	213 ALISO ST	EDR Hist Cleaner	Lower	494, 0.094, WSW
J84	USDOJ BP MDC LA	535 N ALAMEDA	RCRA-SQG, FINDS, ECHO	Lower	494, 0.094, SSW
J85	METROPOLITAN DETENTI	535 N ALAMEDA ST	UST	Lower	494, 0.094, SSW
Q86	GEE LUNG CO	209 ALISO ST	EDR Hist Cleaner	Lower	516, 0.098, WSW
R87	TERRAZAS MANUEL	608 N MAINE AVE	EDR Hist Cleaner	Higher	525, 0.099, WNW
88	1060 NORTH VIGNES ST	1060 NORTH VIGNES ST	RCRA-LQG	Higher	534, 0.101, NNE
S 89	SO CAL GAS/ALISO SEC	NORTHWEST CORNER OF	ENVIROSTOR, VCP	Lower	540, 0.102, SE
T90	L.A. COUNTY MENS CEN	429 BAUCHET ST	SWEEPS UST, CA FID UST	Higher	545, 0.103, NE
P91	S & P COMPANY	706 COMMERCIAL ST	SWEEPS UST, CA FID UST	Lower	551, 0.104, SE
Q92	KATZ BARNEY	410 N LOS ANGELES ST	EDR Hist Auto	Lower	553, 0.105, WSW
U93	C ERWIN PIPER TECHNI	555 RAMIREZ STREET	RCRA-LQG	Lower	605, 0.115, ESE
U94	PIPER TECH CENTER	555 RAMIREZ ST	SWEEPS UST, CA FID UST	Lower	605, 0.115, ESE
U95	C. ERWIN PIPER TECHN	555 RAMIREZ STREET	RCRA-SQG	Lower	605, 0.115, ESE
U96	SO CAL GAS/ALISO B M	555 RAMIREZ STREET	EDR MGP	Lower	605, 0.115, ESE
U97	C. ERWIN PIPER TECHN	555 RAMIREZ STREET	RCRA-SQG	Lower	605, 0.115, ESE
U98	LOS ANGELES POLICE D	555 RAMIREZ STREET	RCRA-LQG	Lower	605, 0.115, ESE
U99	PIPER TECHNICAL CENT	555 RAMIREZ ST	LUST, UST	Lower	605, 0.115, ESE
U100	PIPER TECH CENTER	555 RAMIREZ ST	HIST UST	Lower	605, 0.115, ESE
U101	SO CAL GAS/ALISO B M	555 RAMIREZ STREET	ENVIROSTOR, LUST, VCP, HIST CORTESE	Lower	605, 0.115, ESE
V102	ALISO MANUFACTURING	600 EAST CEASAR CHAV	SLIC	Higher	615, 0.116, East
V103	LA CO., METROPOLITAN	900 LYON ST	SLIC, CHMIRS, EMI, WDS	Higher	645, 0.122, East
V104	METRO DIVISION 30	900 LYON ST	LUST, NPDES	Higher	645, 0.122, East
V105	LACMTA	900 LYON ST	UST	Higher	645, 0.122, East
V106	RTD-LOCATION 30	900 LYON ST	SWEEPS UST, CA FID UST	Higher	645, 0.122, East
V107	LA COUNTY METROPOLIT	900 LYON ST	RCRA-LQG, US AIRS	Higher	645, 0.122, East
V108	SOUTHERN CALIFORNIA	900 LYON STREET, SUI	RCRA-LQG	Higher	645, 0.122, East
W109	CENTRAL DISTRICT HQ	410 E DUCOMMUN ST	SWEEPS UST, HIST UST, CA FID UST	Lower	649, 0.123, SSW
W110	CENTRAL DISTRICT HQ	410 DUCOMMUN ST	UST, EMI	Lower	649, 0.123, SSW
T111	TWIN TOWERS CORRECTI	450 BAUCHET ST	UST	Higher	653, 0.124, NE
X112	EXXONMOBIL OIL CORPO	520 N. ALAMEDA ST	RCRA-SQG	Lower	655, 0.124, SSW
X113		520 N ALAMEDA ST	EDR Hist Auto	Lower	655, 0.124, SSW
X114	MOBIL #18-HDH	520 ALAMEDA ST N	LUST	Lower	655, 0.124, SSW
X115	MOBIL #11-HDH	520 ALAMEDA ST N	LUST, HIST CORTESE	Lower	655, 0.124, SSW
X116	MOBIL SERVICE STATIO	520 N ALAMEDA ST	UST	Lower	655, 0.124, SSW
X117	ALAMEDA MOBIL SERVIC	520 N ALAMEDA ST	SWEEPS UST, CA FID UST, CHMIRS	Lower	655, 0.124, SSW

Target Property Address: 800 N ALAMEDA ST LOS ANGELES, CA 90012

	MAP D	SITE NAME	ADDRESS	DATABASE ACRONYMS	RELATIVE ELEVATION	DIST (ft. & mi.) DIRECTION
>		RICHARDS FRIENDLY SE	520 N ALAMEDA ST	RCRA-SQG, HIST UST, FINDS, ECHO	Lower	655, 0.124, SSW
1	119	EL PUEBLO PLAZA	501 N. MAIN ST	RCRA-LQG	Higher	693, 0.131, West
`	Y120	UNITED STATES POST O	760 N MAIN ST	SWEEPS UST, CA FID UST	Higher	696, 0.132, North
1	121	FIRST CENTRAL BANK	686 N SPRING ST	UST	Higher	699, 0.132, NNW
5	S122	SO CAL GAS/ALISO SEC	CENTER ST @ COMMERCI	ENVIROSTOR, VCP, DEED	Lower	709, 0.134, SE
`	Y123	LA FIRE STATION 4	800 N MAIN ST	RCRA-LQG, FINDS, ECHO	Higher	740, 0.140, North
`	Y124	FIRE STATION 4	800 N MAIN ST	HIST UST	Higher	740, 0.140, North
`	Y125	LA CITY FIRE STATION	800 MAIN ST N	LUST	Higher	740, 0.140, North
`	Y126	LOS ANGELES FIRE STA	800 N MAIN ST	SWEEPS UST, CA FID UST	Higher	740, 0.140, North
1	T127	LA COUNTY MENS CENTR	441 BAUCHET ST	RCRA-SQG	Higher	776, 0.147, NE
1	T128	LA CO., SHERIFF'S DE	441 BAUCHET ST	LUST, HIST UST, EMI	Higher	776, 0.147, NE
1	T129	MEN'S CENTRAL JAIL	441 BAUCHET ST	UST	Higher	776, 0.147, NE
1	T130	MEN'S CENTRAL JAIL	441 E BAUCHET ST	SWEEPS UST, CA FID UST	Higher	776, 0.147, NE
1	T131	LA COUNTY CENTRAL JA	441 BAUCHET ST	LUST, CHMIRS, HIST CORTESE	Higher	776, 0.147, NE
`	Y132	MAGNUS COMPANY, INC	860 NORTH MAIN STREE	ENVIROSTOR, LA Co. Site Mitigation	Higher	783, 0.148, North
`	Y133	MAGNUS CO INC	860 N MAIN ST	SEMS-ARCHIVE	Higher	783, 0.148, North
١	V134	COLTON METALEX INC	805 E MACY ST	RCRA-SQG, FINDS, ECHO	Higher	819, 0.155, East
1	135	CITY OF LOS ANGELES	255 TEMPLE ST	SLIC	Lower	825, 0.156, SW
)	X136	VETERANS ADMINISTRAT	461 N ALAMEDA ST	SWEEPS UST, CA FID UST	Lower	826, 0.156, SSW
2	Z137	FANSTEEL CA DROP FOR	1033 ALHAMBRA AVE	RCRA-SQG, FINDS, EMI, HIST CORTESE, NPDES, WD	S, Higher	832, 0.158, North
`	Y138	LA CO PARKING GARAGE	1035 ALAMEDA ST N	LUST, HIST CORTESE	Higher	836, 0.158, North
1	4A139	DEPARTMENT OF WATER	433 TEMPLE ST	SWEEPS UST	Lower	837, 0.159, SSE
1	4A140	CENTRAL DISTRICT YAR	433 TEMPLE STREET	RCRA-LQG, FINDS, ECHO	Lower	837, 0.159, SSE
1	4A141	DEPARTMENT OF WATER	433 E TEMPLE ST	CA FID UST	Lower	837, 0.159, SSE
1	4A142	LA DEPT OF WATER AND	433 E TEMPLE ST	UST	Lower	837, 0.159, SSE
1	AB143	FRIEDMAN BAG COMPANY	706 DUCOMMOM ST	RCRA-LQG	Lower	855, 0.162, SSE
`	Y144	LA VEHICLE STORAGE L	901 N MAIN ST	RCRA-SQG, FINDS, ECHO	Higher	869, 0.165, North
`	Y145	ALAMEDA STREET GARAG	1055 N ALAMEDA ST	SWEEPS UST, CA FID UST, LOS ANGELES CO. HMS	Higher	892, 0.169, North
`	Y146	LA COUNTY PARKING SE	1055 N ALAMEDA ST	UST	Higher	892, 0.169, North
`	Y147	LA COUNTY - ISD ALAM	1055 N ALAMEDA ST	RCRA-SQG, FINDS, ECHO	Higher	892, 0.169, North
1	AC148	SO CAL GAS/ALISO E M	SECTOR E EXTENDS FRO	ENVIROSTOR, VCP, DEED	Higher	921, 0.174, NE
1	AD149)	501 CENTER	AST	Lower	932, 0.177, SE
1	AD150)	501 CENTER ST	AST	Lower	932, 0.177, SE
1	AD151	TOSCO REFINING CO/CE	501 CENTER ST	SLIC, HIST UST, EMI	Lower	932, 0.177, SE
1	AD152	TOSCO CENTER STREET	501 CENTER STREET	RCRA-LQG	Lower	932, 0.177, SE
1	AD153	CENTER STREET TERMIN	501 CENTER ST	SWEEPS UST, CA FID UST	Lower	932, 0.177, SE
1	154	SO CAL GAS/ALISO D M	CESAR CHAVEZ AND LYO	EDR MGP	Higher	932, 0.177, ENE
1	AE155	FRIEDMAN BAG CO INC	801 E COMMERCIAL ST	RCRA-SQG, LUST, SWEEPS UST, CA FID UST, FINDS,	Lower	955, 0.181, SE
1	AE156	HRSE-TMG I, LLC	801 E COMMERCIAL ST	HIST UST, HAZNET	Lower	955, 0.181, SE

Target Property Address: 800 N ALAMEDA ST LOS ANGELES, CA 90012

MAP ID SITE NAME	ADDRESS	DATABASE ACRONYMS	RELATIVE ELEVATION	DIST (ft. & mi.) DIRECTION
AF157 SO CAL GAS/ALISO D M	CESAR CHAVEZ AND LYO	ENVIROSTOR, VCP	Higher	957, 0.181, East
AB158 SO CAL GAS/ALISO C M	CENTER ST @ COMMERCI	EDR MGP	Lower	957, 0.181, SE
AD159A & H GREENFIELD SHE	830 E COMMERCIAL ST	SEMS-ARCHIVE	Lower	986, 0.187, SE
160 CATHAY MANOR	600 N BROADWAY	SWEEPS UST, CA FID UST	Higher	991, 0.188, NW
Z161 INTERNATIONAL BANK P	943 MAIN	SLIC	Higher	1027, 0.195, North
Z162 INTERNATIONAL BANK P	943 N. MAIN ST	SLIC	Higher	1027, 0.195, North
AG1631X FEDERAL BUILDING	300 N LOS ANGELES ST	HIST UST, HAZNET	Higher	1047, 0.198, SW
AG164FEDERAL BUILDING	300 N LOS ANGELES ST	SWEEPS UST, CA FID UST, EMI	Higher	1047, 0.198, SW
AA165 LOS ANGELES UNITED S	611 JACKSON STREET	RCRA-LQG, FINDS, ECHO	Lower	1059, 0.201, SSE
AB166 SO CAL GAS/ALISO SEC	SOUTHWEST CORNER OF	ENVIROSTOR, VCP	Lower	1070, 0.203, SSE
AD167SO CAL GAS/ALISO SEC	NORTHEAST CORNER OF	ENVIROSTOR, VCP	Lower	1078, 0.204, SE
AH168FREIGHT SHEDS B&C	117 COLLEGE ST	SWEEPS UST, HIST UST, CA FID UST	Higher	1094, 0.207, NNE
AG169CVS PHARMACY NO 9603	201 N LOS ANGELES ST	RCRA-LQG	Higher	1118, 0.212, WSW
AG170LA LOS ANGELES HALL	201 N LOS ANGELES	RCRA-SQG, FINDS, ECHO	Higher	1118, 0.212, WSW
171 PARKER CENTER	151 JUDGE JOHN AISO	LUST	Lower	1131, 0.214, SW
AC172INTERNAL SERVICES DE	488 S BAUCHET ST	SWEEPS UST, CA FID UST	Higher	1151, 0.218, NE
AC173BAUCHET PARTNERS	490 BAUCHET STREET	SEMS-ARCHIVE	Higher	1154, 0.219, NE
AC174BAUCHET ST SITE	490 BAUCHET ST	ENVIROSTOR, VCP, DEED, FINDS, ECHO	Higher	1154, 0.219, NE
AC175SO CAL GAS/ALISO E	490 BAUCHET STREET A	EDR MGP	Higher	1154, 0.219, NE
AC176BAUCHET ST SITE	490 BAUCHET ST	RCRA NonGen / NLR, HAZNET	Higher	1154, 0.219, NE
AH177LOS ANGELES RECYCLIN	1000 N MAIN ST	SWRCY, NPDES, WDS	Higher	1154, 0.219, NNE
AD178LOS ANGELES COUNTY M	410 CENTER STREET	ENVIROSTOR, VCP, SWEEPS UST, CA FID UST, DEED	Lower	1156, 0.219, SE
AD179MANLEY OIL CO	410 CENTER ST	HIST UST	Lower	1156, 0.219, SE
AD180MANLEY OIL CO	410 CENTER ST	RCRA-SQG, FINDS, HAZNET, ECHO	Lower	1156, 0.219, SE
AD181	410 N CENTER ST	AST	Lower	1156, 0.219, SE
AF182 SOUTHERN CALIFORNIA		Cortese	Higher	1157, 0.219, East
AI183 USVA OUTPATIENT CLIN	351 E TEMPLE	RCRA-SQG, FINDS, ECHO	Lower	1158, 0.219, SSW
AC184VAN DE HORST CORP OF	496 BAUCHET ST	SWEEPS UST, CA FID UST, EMI	Higher	1164, 0.220, NE
AC185VAN DER HORST CORPOR	496 BAUCHET STREET	SEMS, RCRA-LQG, LIENS 2, PRP	Higher	1164, 0.220, NE
AC186BAUCHET STREET	496 BAUCHET STREET	RCRA NonGen / NLR, FINDS, ECHO	Higher	1164, 0.220, NE
AC187VAN DER HORST CORP O	496 BAUCHET ST	HIST UST, LA Co. Site Mitigation	Higher	1164, 0.220, NE
AF188 ALISO STREET INVESTI	BAUCHET STREET, TEMP	ENVIROSTOR, VCP	Higher	1166, 0.221, East
AC189LA COUNTY CENTRAL JA	498 BAUCHET	SLIC, LA Co. Site Mitigation	Higher	1167, 0.221, NE
AH190FC KINGSTON CO	1007 N MAIN ST	RCRA-SQG	Higher	1174, 0.222, NNE
AH191BINER ELLISON	1001 N MAIN ST	RCRA-SQG, FINDS, HAZNET, ECHO	Higher	1182, 0.224, NNE
Al192 VETERANS AFFAIRS OUT	351 TEMPLE ST E	LUST, HIST CORTESE	Lower	1289, 0.244, SSW

TARGET PROPERTY SEARCH RESULTS

The target property was identified in the following records. For more information on this property see page 8 of the attached EDR Radius Map report:

Site	Database(s)	EPA ID
LA UPT UNION STATION LA UPT UNION STATION LOS ANGELES, CA 90012	CHMIRS OES Incident Number: 11026	N/A
SOUTHERN CALIFORNIA 800 N ALAMEDA ST LOS ANGELES, CA 90012	HAZNET GEPAID: CAC002694223	N/A
AMTRAK 800 N ALAMEDA ST LOS ANGELES, CA 90012	HAZNET GEPAID: CAC002269665	N/A
LOS ANGELES UNION ST 800 N ALAMEDA ST LOS ANGELES, CA 90012	FINDS Registry ID:: 110060232172 ECHO	N/A
AMTRAK 800 N ALAMEDA ST LOS ANGELES, CA 90012	HAZNET GEPAID: CAC002105656	N/A
800 N ALAMEDA BLVD 800 N ALAMEDA BLVD LOS ANGELES, CA	ERNS EDR ID:: 00202048	N/A
METROPOLITAN WATER D 800 N ALAMEDA ST LOS ANGELES, CA 90012	HAZNET GEPAID: CAC000760848	N/A
UNION STATION 800 NORTH ALAMEDA ST LOS ANGELES, CA 90012	SEMS-ARCHIVE Site ID: 0900013 EPA Id: CAD983566571	CAD983566571
LOS ANGELES UNION ST 800 N ALAMEDA ST LOS ANGELES, CA 90012	RCRA-LQG EPA ID:: CAR000247015	CAR000247015
LOS ANGELES UNION ST LOS ANGELES UNION ST LOS ANGELES, CA	CHMIRS	N/A

OES Incident Number: 1-3464

LOS ANGELES UNION TE LOS ANGELES UNION TE LOS ANGELES, CA	CHMIRS OES Incident Number: 5-6548	N/A
NATIONAL RAILROAD PA 800 ALAMEDA LOS ANGELES, CA 90012	NPDES Facility Status: Terminated LA Co. Site Mitigation	N/A
800 N ALAMEDA BLVD 800 N ALAMEDA BLVD LOS ANGELES, CA 90012	ERNS EDR ID:: 00466280	N/A
NATIONAL RAILROAD PA 800 N ALAMEDA ST LOS ANGELES, CA 90012	HAZNET GEPAID: CAL000218970	N/A
800 N ALAMEDA 800 N ALAMEDA LOS ANGELES, CA 90012	ERNS EDR ID:: 00201989	N/A
L A UNION PASSENGER 800 N ALAMEDA ST LOS ANGELES, CA 90021	SWEEPS UST Status: A Tank Status: A Comp Number: 3356	N/A
	HIST UST CA FID UST Facility Id: 19004169 Status: A	
	EMI Facility Id: 4954	
	WDS Facility Status: A Facility Id: 4 191014245	
800 N ALAMEDA 800 N ALAMEDA LOS ANGELES, CA	ERNS EDR ID:: 779302	N/A
UNION STATION PASSEN UNION STATION PASSEN LOS ANGELES, CA 90012	ERNS	N/A

EDR ID:: 00333009

CATELLUS DEVELOPMENT

HAZNET

N/A

800 N ALAMEDA

LOS ANGELES, CA 90012

GEPAID: CAL000120248

NPDES

Facility Status: Active

800 NORTH ALAMEDA ST

ERNS

N/A

800 NORTH ALAMEDA ST LOS ANGELES, CA

EDR ID:: 979169

LOS ANGELES UNION ST 800 N ALAMEDA ST LOS ANGELES, CA 90012 **NPDES**

N/A

DATABASES WITH NO MAPPED SITES

No mapped sites were found in EDR's search of available ("reasonably ascertainable ") government records either on the target property or within the search radius around the target property for the following databases:

STANDARD ENVIRONMENTAL RECORDS

Federal NPL site list

NPL..... National Priority List

Proposed NPL..... Proposed National Priority List Sites

NPL LIENS..... Federal Superfund Liens

Federal Delisted NPL site list

Delisted NPL..... National Priority List Deletions

Federal CERCLIS list

FEDERAL FACILITY..... Federal Facility Site Information listing

Federal RCRA CORRACTS facilities list

CORRACTS..... Corrective Action Report

Federal RCRA non-CORRACTS TSD facilities list

RCRA-TSDF...... RCRA - Treatment, Storage and Disposal

Federal institutional controls	/ engineering contro	ols registries
--------------------------------	----------------------	----------------

LUCIS_____Land Use Control Information System US ENG CONTROLS_____Engineering Controls Sites List US INST CONTROL..... Sites with Institutional Controls

State- and tribal - equivalent NPL

RESPONSE...... State Response Sites

State and tribal landfill and/or solid waste disposal site lists

SWF/LF..... Solid Waste Information System

State and tribal leaking storage tank lists

INDIAN LUST..... Leaking Underground Storage Tanks on Indian Land

State and tribal registered storage tank lists

FEMA UST..... Underground Storage Tank Listing INDIAN UST...... Underground Storage Tanks on Indian Land

INDIAN VCP..... Voluntary Cleanup Priority Listing

State and tribal Brownfields sites

BROWNFIELDS..... Considered Brownfieds Sites Listing

ADDITIONAL ENVIRONMENTAL RECORDS

State and tribal voluntary cleanup sites

Local Brownfield lists

US BROWNFIELDS..... A Listing of Brownfields Sites

Local Lists of Landfill / Solid Waste Disposal Sites

WMUDS/SWAT..... Waste Management Unit Database HAULERS...... Registered Waste Tire Haulers Listing

INDIAN ODI...... Report on the Status of Open Dumps on Indian Lands

ODI______Open Dump Inventory
DEBRIS REGION 9_____ Torres Martinez Reservation Illegal Dump Site Locations

Local Lists of Hazardous waste / Contaminated Sites

US HIST CDL..... Delisted National Clandestine Laboratory Register

AOCONCERN..... San Gabriel Valley Areas of Concern

HIST Cal-Sites Database

SCH..... School Property Evaluation Program

CDL..... Clandestine Drug Labs Toxic Pits...... Toxic Pits Cleanup Act Sites

US CDL...... National Clandestine Laboratory Register

Local Land Records

LIENS..... Environmental Liens Listing LIENS 2..... CERCLA Lien Information

Records of Emergency Release Reports

HMIRS..... Hazardous Materials Information Reporting System

LDS..... Land Disposal Sites Listing MCS..... Military Cleanup Sites Listing SPILLS 90...... SPILLS 90 data from FirstSearch

Other Ascertainable Records

FUDS..... Formerly Used Defense Sites

US FIN ASSUR..... Financial Assurance Information

EPA WATCH LIST..... EPA WATCH LIST

2020 COR ACTION........... 2020 Corrective Action Program List TSCA..... Toxic Substances Control Act

TRIS...... Toxic Chemical Release Inventory System

SSTS..... Section 7 Tracking Systems ROD...... Records Of Decision RMP..... Risk Management Plans

RAATS......RCRA Administrative Action Tracking System

PRP..... Potentially Responsible Parties PADS...... PCB Activity Database System

ICIS...... Integrated Compliance Information System

FTTS......FIFRA/ TSCA Tracking System - FIFRA (Federal Insecticide, Fungicide, & Rodenticide

Act)/TSCA (Toxic Substances Control Act)

MLTS..... Material Licensing Tracking System COAL ASH DOE..... Steam-Electric Plant Operation Data

COAL ASH EPA..... Coal Combustion Residues Surface Impoundments List

PCB TRANSFORMER_____ PCB Transformer Registration Database

RADINFO...... Radiation Information Database

HIST FTTS..... FIFRA/TSCA Tracking System Administrative Case Listing

DOT OPS..... Incident and Accident Data

CONSENT...... Superfund (CERCLA) Consent Decrees

INDIAN RESERV......Indian Reservations

FUSRAP..... Formerly Utilized Sites Remedial Action Program

UMTRA..... Uranium Mill Tailings Sites LEAD SMELTERS..... Lead Smelter Sites

US AIRS...... Aerometric Information Retrieval System Facility Subsystem

US MINES..... Mines Master Index File CA BOND EXP. PLAN..... Bond Expenditure Plan CUPA Listings..... CUPA Resources List DRYCLEANERS..... Cleaner Facilities

ENF..... Enforcement Action Listing

Financial Assurance _____ Financial Assurance Information Listing

LOS ANGELES CO. HMS.... HMS: Street Number List

HWP EnviroStor Permitted Facilities Listing
HWT Registered Hazardous Waste Transporter Database

MINES..... Mines Site Location Listing

MWMP..... Medical Waste Management Program Listing

PEST LIC Pesticide Regulation Licenses Listing

PROC. Certified Processors Database

Notify 65..... Proposition 65 Records

UIC Listing

WASTEWATER PITS..... Oil Wastewater Pits Listing

WIP...... Well Investigation Program Case List FUELS PROGRAM..... EPA Fuels Program Registered Listing

EDR RECOVERED GOVERNMENT ARCHIVES

Exclusive Recovered Govt. Archives

RGA LF...... Recovered Government Archive Solid Waste Facilities List

RGA LUST...... Recovered Government Archive Leaking Underground Storage Tank

SURROUNDING SITES: SEARCH RESULTS

Surrounding sites were identified in the following databases.

Elevations have been determined from the USGS Digital Elevation Model and should be evaluated on a relative (not an absolute) basis. Relative elevation information between sites of close proximity should be field verified. Sites with an elevation equal to or higher than the target property have been differentiated below from sites with an elevation lower than the target property.

Page numbers and map identification numbers refer to the EDR Radius Map report where detailed data on individual sites can be reviewed.

Sites listed in **bold italics** are in multiple databases.

Unmappable (orphan) sites are not considered in the foregoing analysis.

STANDARD ENVIRONMENTAL RECORDS

Federal CERCLIS list

SEMS: SEMS (Superfund Enterprise Management System) tracks hazardous waste sites, potentially hazardous waste sites, and remedial activities performed in support of EPA's Superfund Program across the United States. The list was formerly know as CERCLIS, renamed to SEMS by the EPA in 2015. The list contains data on potentially hazardous waste sites that have been reported to the USEPA by states, municipalities, private companies and private persons, pursuant to Section 103 of the Comprehensive Environmental Response, Compensation, and Liability Act (CERCLA). This dataset also contains sites which are either proposed to or on the National Priorities List (NPL) and the sites which are in the screening and assessment phase for possible inclusion on the NPL.

A review of the SEMS list, as provided by EDR, and dated 03/07/2016 has revealed that there is 1 SEMS site within approximately 0.25 miles of the target property.

Equal/Higher Elevation	Address	Direction / Distance	Map ID	Page
VAN DER HORST CORPOR	496 BAUCHET STREET	NE 1/8 - 1/4 (0.220 mi.)	AC185	325

Federal CERCLIS NFRAP site list

SEMS-ARCHIVE: SEMS-ARCHIVE (Superfund Enterprise Management System Archive) tracks sites that have no further interest under the Federal Superfund Program based on available information. The list was formerly known as the CERCLIS-NFRAP, renamed to SEMS ARCHIVE by the EPA in 2015. EPA may perform a minimal level of assessment work at a site while it is archived if site conditions change and/or new information becomes available. Archived sites have been removed and archived from the inventory of SEMS sites. Archived status indicates that, to the best of EPA's knowledge, assessment at a site has been completed and that EPA has determined no further steps will be taken to list the site on the National Priorities List (NPL), unless information indicates this decision was not appropriate or other considerations require a recommendation for listing at a later time. The decision does not necessarily mean that there is no hazard associated with a given site; it only means that based upon available information, the location is not judged to be potential NPL site.

A review of the SEMS-ARCHIVE list, as provided by EDR, and dated 03/07/2016 has revealed that there are 4 SEMS-ARCHIVE sites within approximately 0.25 miles of the target property.

Equal/Higher Elevation	Address	Direction / Distance	Map ID	Page
MOGUL CORP WESTERN D	967 N VIGNES ST	NE 0 - 1/8 (0.053 mi.)	F51	60
MAGNUS CO INC	860 N MAIN ST	N 1/8 - 1/4 (0.148 mi.)	Y133	213
BAUCHET PARTNERS	490 BAUCHET STREET	NE 1/8 - 1/4 (0.219 mi.)	AC173	298
Lower Elevation	Address	Direction / Distance	Map ID	Page
A & H GREENFIELD SHE	830 E COMMERCIAL ST	SE 1/8 - 1/4 (0.187 mi.)	AD159	273

Federal RCRA generators list

RCRA-LQG: RCRAInfo is EPA's comprehensive information system, providing access to data supporting the Resource Conservation and Recovery Act (RCRA) of 1976 and the Hazardous and Solid Waste Amendments (HSWA) of 1984. The database includes selective information on sites which generate, transport, store, treat and/or dispose of hazardous waste as defined by the Resource Conservation and Recovery Act (RCRA). Large quantity generators (LQGs) generate over 1,000 kilograms (kg) of hazardous waste, or over 1 kg of acutely hazardous waste per month.

A review of the RCRA-LQG list, as provided by EDR, and dated 12/09/2015 has revealed that there are 15 RCRA-LQG sites within approximately 0.25 miles of the target property.

Equal/Higher Elevation	Address	Direction / Distance	Map ID	Page
GOLDEN NATURAL CO	934 AVILA ST	ENE 0 - 1/8 (0.004 mi.)	B23	33
1060 NORTH VIGNES ST	1060 NORTH VIGNES ST	NNE 0 - 1/8 (0.101 mi.)	88	96
LA COUNTY METROPOLIT	900 LYON ST	E 0 - 1/8 (0.122 mi.)	V107	147
SOUTHERN CALIFORNIA	900 LYON STREET, SUI	E 0 - 1/8 (0.122 mi.)	V108	164
EL PUEBLO PLAZA	501 N. MAIN ST	W 1/8 - 1/4 (0.131 mi.)	119	184
LA FIRE STATION 4	800 N MAIN ST	N 1/8 - 1/4 (0.140 mi.)	Y123	192
CVS PHARMACY NO 9603	201 N LOS ANGELES ST	WSW 1/8 - 1/4 (0.212 mi.)	AG169	290
VAN DER HORST CORPOR	496 BAUCHET STREET	NE 1/8 - 1/4 (0.220 mi.)	AC185	325
Lower Elevation	Address	Direction / Distance	Map ID	Page
COMMERCIAL STREET TR	430 COMMERCIAL STREE	S 0 - 1/8 (0.073 mi.)	O66	72
C ERWIN PIPER TECHNI	555 RAMIREZ STREET	ESE 0 - 1/8 (0.115 mi.)	U93	103
LOS ANGELES POLICE D	555 RAMIREZ STREET	ESE 0 - 1/8 (0.115 mi.)	U98	117
CENTRAL DISTRICT YAR	433 TEMPLE STREET	SSE 1/8 - 1/4 (0.159 mi.)	AA140	234

Lower Elevation	Address	Direction / Distance	Map ID	Page
FRIEDMAN BAG COMPANY	706 DUCOMMOM ST	SSE 1/8 - 1/4 (0.162 mi.)	AB143	240
TOSCO CENTER STREET	501 CENTER STREET	SE 1/8 - 1/4 (0.177 mi.)	AD152	255
LOS ANGELES UNITED S	611 JACKSON STREET	SSE 1/8 - 1/4 (0.201 mi.)	AA165	278

RCRA-SQG: RCRAInfo is EPA's comprehensive information system, providing access to data supporting the Resource Conservation and Recovery Act (RCRA) of 1976 and the Hazardous and Solid Waste Amendments (HSWA) of 1984. The database includes selective information on sites which generate, transport, store, treat and/or dispose of hazardous waste as defined by the Resource Conservation and Recovery Act (RCRA). Small quantity generators (SQGs) generate between 100 kg and 1,000 kg of hazardous waste per month.

A review of the RCRA-SQG list, as provided by EDR, and dated 12/09/2015 has revealed that there are 19 RCRA-SQG sites within approximately 0.25 miles of the target property.

Equal/Higher Elevation	Address	Direction / Distance	Map ID	Page
MOGUL CORP WESTERN D	967 N VIGNES ST	NE 0 - 1/8 (0.053 mi.)	F51	60
LA LYON STREET STORA	735 LYON ST	ESE 0 - 1/8 (0.066 mi.)	L58	66
LA COUNTY MENS CENTR	441 BAUCHET ST	NE 1/8 - 1/4 (0.147 mi.)	T127	198
COLTON METALEX INC	805 E MACY ST	E 1/8 - 1/4 (0.155 mi.)	V134	214
FANSTEEL CA DROP FOR	1033 ALHAMBRA AVE	N 1/8 - 1/4 (0.158 mi.)	Z137	217
LA VEHICLE STORAGE L	901 N MAIN ST	N 1/8 - 1/4 (0.165 mi.)	Y144	241
LA COUNTY - ISD ALAM	1055 N ALAMEDA ST	N 1/8 - 1/4 (0.169 mi.)	Y147	244
LA LOS ANGELES HALL	201 N LOS ANGELES	WSW 1/8 - 1/4 (0.212 mi.)	AG170	292
FC KINGSTON CO	1007 N MAIN ST	NNE 1/8 - 1/4 (0.222 mi.)	AH190	338
BINER ELLISON	1001 N MAIN ST	NNE 1/8 - 1/4 (0.224 mi.)	AH191	339
Lower Elevation	Address	Direction / Distance	Map ID	Page
LA COMMERCIAL ST TRA	444 COMMERCIAL ST	S 0 - 1/8 (0.072 mi.)	O65	71
USDOJ BP MDC LA	535 N ALAMEDA	SSW 0 - 1/8 (0.094 mi.)	J84	93
C. ERWIN PIPER TECHN	555 RAMIREZ STREET	ESE 0 - 1/8 (0.115 mi.)	U95	114
C. ERWIN PIPER TECHN	555 RAMIREZ STREET	ESE 0 - 1/8 (0.115 mi.)	U97	116
EXXONMOBIL OIL CORPO	520 N. ALAMEDA ST	SSW 0 - 1/8 (0.124 mi.)	X112	171
RICHARDS FRIENDLY SE	520 N ALAMEDA ST	SSW 0 - 1/8 (0.124 mi.)	X118	182
FRIEDMAN BAG CO INC	801 E COMMERCIAL ST	SE 1/8 - 1/4 (0.181 mi.)	AE155	258
MANLEY OIL CO	410 CENTER ST	SE 1/8 - 1/4 (0.219 mi.)	AD180	319
USVA OUTPATIENT CLIN	351 E TEMPLE	SSW 1/8 - 1/4 (0.219 mi.)	AI183	322

RCRA-CESQG: RCRAInfo is EPA's comprehensive information system, providing access to data supporting the Resource Conservation and Recovery Act (RCRA) of 1976 and the Hazardous and Solid Waste Amendments (HSWA) of 1984. The database includes selective information on sites which generate, transport, store, treat and/or dispose of hazardous waste as defined by the Resource Conservation and Recovery Act (RCRA). Conditionally exempt small quantity generators (CESQGs) generate less than 100 kg of hazardous waste, or less than 1 kg of acutely hazardous waste per month.

A review of the RCRA-CESQG list, as provided by EDR, and dated 12/09/2015 has revealed that there is 1 RCRA-CESQG site within approximately 0.25 miles of the target property.

Lower Elevation	Address	Direction / Distance	Map ID	Page
LOS ANGELES POLICE D	620 COMMERCIAL ST	SSE 0 - 1/8 (0.087 mi.)	P73	83

State- and tribal - equivalent CERCLIS

ENVIROSTOR: The Department of Toxic Substances Control's (DTSC's) Site Mitigation and Brownfields Reuse Program's (SMBRP's) EnviroStor database identifes sites that have known contamination or sites for which there may be reasons to investigate further. The database includes the following site types: Federal Superfund sites (National Priorities List (NPL)); State Response, including Military Facilities and State Superfund; Voluntary Cleanup; and School sites. EnviroStor provides similar information to the information that was available in CalSites, and provides additional site information, including, but not limited to, identification of formerly-contaminated properties that have been released for reuse, properties where environmental deed restrictions have been recorded to prevent inappropriate land uses, and risk characterization information that is used to assess potential impacts to public health and the environment at contaminated sites.

A review of the ENVIROSTOR list, as provided by EDR, and dated 02/01/2016 has revealed that there are 16 ENVIROSTOR sites within approximately 0.25 miles of the target property.

Equal/Higher Elevation	Address	Direction / Distance	Map ID	Page
MOGUL CORPORATION Facility Id: 19510059 Status: No Further Action	967 VIGNES	NE 0 - 1/8 (0.053 mi.)	F52	62
MAGNUS COMPANY, INC Facility Id: 19370356 Status: No Further Action	860 NORTH MAIN STREE	N 1/8 - 1/4 (0.148 mi.)	Y132	212
SO CAL GAS/ALISO E M Facility Id: 70000159 Status: Active	SECTOR E EXTENDS FRO	NE 1/8 - 1/4 (0.174 mi.)	AC148	246
SO CAL GAS/ALISO D M Facility Id: 19490243 Status: Active	CESAR CHAVEZ AND LYO	E 1/8 - 1/4 (0.181 mi.)	AF157	266
BAUCHET ST SITE Facility Id: 19490241 Status: Active	490 BAUCHET ST	NE 1/8 - 1/4 (0.219 mi.)	AC174	299
ALISO STREET INVESTI Facility Id: 60001142 Status: Active	BAUCHET STREET, TEMP	E 1/8 - 1/4 (0.221 mi.)	AF188	335
Lower Elevation	Address	Direction / Distance	Map ID	Page
SO CAL GAS/ALISO MGP Facility Id: 19490240 Status: Active	KELLER ST., VIGNES S	SE 0 - 1/8 (0.032 mi.)	G42	47
SO CAL GAS/ALISO SIT Facility Id: 19490248 Status: Active	TEMPLE/VIGNES/LYON/K	SE 0 - 1/8 (0.086 mi.)	K72	77
ALISO SECTOR A DENNY Facility Id: 60001379 Status: Certified / Operation & Mair	530 RAMIREZ STREET	ESE 0 - 1/8 (0.091 mi.)	K81	86
SO CAL GAS/ALISO MGP Facility Id: 19490235 Status: Active	KELLER ST, VIGNES ST	ESE 0 - 1/8 (0.092 mi.)	K82	89
SO CAL GAS/ALISO SEC	NORTHWEST CORNER OF	SE 0 - 1/8 (0.102 mi.)	S89	98

Facility Id: 60000173 Status: Active				
SO CAL GAS/ALISO B M Facility Id: 19490244 Status: Active	555 RAMIREZ STREET	ESE 0 - 1/8 (0.115 mi.)	U101	127
SO CAL GAS/ALISO SEC Facility Id: 19490242 Status: Certified O&M - Land Use Restrict	CENTER ST @ COMMERCI	SE 1/8 - 1/4 (0.134 mi.)	S122	187
SO CAL GAS/ALISO SEC Facility Id: 60000169 Status: Active	SOUTHWEST CORNER OF	SSE 1/8 - 1/4 (0.203 mi.)	AB166	282
SO CAL GAS/ALISO SEC Facility Id: 60000171 Status: Active	NORTHEAST CORNER OF	SE 1/8 - 1/4 (0.204 mi.)	AD167	285
LOS ANGELES COUNTY M Facility Id: 60000170 Status: Certified O&M - Land Use Restrict	410 CENTER STREET ions Only	SE 1/8 - 1/4 (0.219 mi.)	AD178	311

State and tribal leaking storage tank lists

LUST: The Leaking Underground Storage Tank Incident Reports contain an inventory of reported leaking underground storage tank incidents. The data come from the State Water Resources Control Board Leaking Underground Storage Tank Information System.

A review of the LUST list, as provided by EDR, and dated 12/14/2015 has revealed that there are 16 LUST sites within approximately 0.25 miles of the target property.

Equal/Higher Elevation	Address	Direction / Distance	Map ID	Page
U.S. POSTAL SERVICE Status: Completed - Case Closed Facility Id: 900120316 Status: Case Closed Global Id: T0603700527 Global ID: T0603700527	900 ALAMEDA ST N	NNW 0 - 1/8 (0.024 mi.)	D36	40
CHEVRON STATION NO. Status: Completed - Case Closed Global Id: T0603708220	901 ALAMEDA ST N	NNW 0 - 1/8 (0.038 mi.)	H43	53
THE CALIFORNIA ENDOW Status: Completed - Case Closed Global Id: T0603790166	1000 ALAMEDA ST. N.	NNE 0 - 1/8 (0.041 mi.)	I48	58
METRO DIVISION 30 Facility Id: 900120461 Status: Preliminary site assessment under Global ID: T0603799304	900 LYON ST erway	E 0 - 1/8 (0.122 mi.)	V104	142
LA CITY FIRE STATION Status: Completed - Case Closed Facility Id: 900120443 Status: Leak being confirmed Global Id: T0603793074	800 MAIN ST N	N 1/8 - 1/4 (0.140 mi.)	Y125	195

Olah al ID: T0002702074				
Global ID: T0603793074 LA CO., SHERIFF'S DE Facility Id: 900120298 Status: Case Closed	441 BAUCHET ST	NE 1/8 - 1/4 (0.147 mi.)	T128	199
Global ID: T0603700525				
LA COUNTY CENTRAL JA Status: Completed - Case Closed Global Id: T0603700525	441 BAUCHET ST	NE 1/8 - 1/4 (0.147 mi.)	T131	208
LA CO PARKING GARAGE Status: Completed - Case Closed Facility Id: 900120161 Status: Case Closed Global Id: T0603700513 Global ID: T0603700513	1035 ALAMEDA ST N	N 1/8 - 1/4 (0.158 mi.)	Y138	228
Lower Elevation	Address	Direction / Distance	Map ID	Page
PBR REALTY LLC Facility Id: 900120270 Status: Post remedial action monitoring Global ID: T0603700523	531 COMMERCIAL ST	SSE 0 - 1/8 (0.076 mi.)	G69	75
PIPER TECHNICAL CENT Facility Id: 900120398 Status: Leak being confirmed Global ID: T0603700534	555 RAMIREZ ST	ESE 0 - 1/8 (0.115 mi.)	U99	122
SO CAL GAS/ALISO B M Status: Open - Site Assessment Global Id: T0603700534	555 RAMIREZ STREET	ESE 0 - 1/8 (0.115 mi.)	U101	127
MOBIL #18-HDH Facility Id: 900120243A Status: Pollution Characterization Global ID: T0603700520	520 ALAMEDA ST N	SSW 0 - 1/8 (0.124 mi.)	X114	172
MOBIL #11-HDH Status: Completed - Case Closed Facility Id: 900120243 Status: Case Closed Global Id: T0603700519 Global Id: T0603700520 Global ID: T0603700519	520 ALAMEDA ST N	SSW 0 - 1/8 (0.124 mi.)	X115	174
FRIEDMAN BAG CO INC Status: Completed - Case Closed Facility Id: 900120407 Status: Case Closed Global Id: T0603700535 Global ID: T0603700535	801 E COMMERCIAL ST	SE 1/8 - 1/4 (0.181 mi.)	AE155	258
PARKER CENTER Status: Completed - Case Closed Facility Id: 900120352 Status: Preliminary site assessment unde Global Id: T0603700531 Global ID: T0603700531	151 JUDGE JOHN AISO erway	SW 1/8 - 1/4 (0.214 mi.)	171	293
VETERANS AFFAIRS OUT	351 TEMPLE ST E	SSW 1/8 - 1/4 (0.244 mi.)	AI192	342

Status: Completed - Case Closed

Facility Id: 900120261 Status: Case Closed Global Id: T0603700522 Global ID: T0603700522

SLIC: SLIC Region comes from the California Regional Water Quality Control Board.

A review of the SLIC list, as provided by EDR, and dated 12/14/2015 has revealed that there are 12 SLIC sites within approximately 0.25 miles of the target property.

Equal/Higher Elevation	Address	Direction / Distance	Map ID	Page
ALISO MANUFACTURING Facility Status: Open - Inactive Facility Status: Site Assessment Global Id: SLT4L9651903	600 EAST CEASAR CHAV	E 0 - 1/8 (0.116 mi.)	V102	133
LA CO., METROPOLITAN Facility Status: Open - Site Assessment Global Id: T0603799304	900 LYON ST	E 0 - 1/8 (0.122 mi.)	V103	134
INTERNATIONAL BANK P Facility Status: No further action required	943 MAIN	N 1/8 - 1/4 (0.195 mi.)	Z161	275
INTERNATIONAL BANK P Facility Status: Completed - Case Closed Global Id: SLT43653651	943 N. MAIN ST	N 1/8 - 1/4 (0.195 mi.)	Z162	275
LA COUNTY CENTRAL JA Facility Status: Completed - Case Closed Facility Status: No further action required Global Id: SLT4303735	498 BAUCHET	NE 1/8 - 1/4 (0.221 mi.)	AC189	337
Lower Elevation	Address	Direction / Distance	Map ID	Page
LA TO PASADENA METRO Facility Status: Completed - Case Closed Global Id: SL204EG2409		0 - 1/8 (0.000 mi.)	22	32
METRO RAIL Facility Status: Completed - Case Closed Facility Status: No further action required Global Id: SLT43207205	UNION STATION	W 0 - 1/8 (0.009 mi.)	29	37
CALTRANS - COMMERCIA Facility Status: Open - Site Assessment Global Id: SLT43720718	501 E. COMMERCIAL ST	SSE 0 - 1/8 (0.068 mi.)	N61	69
CALTRANS - COMMERCIA Facility Status: Site Assessment	501 COMMERCIAL	SSE 0 - 1/8 (0.068 mi.)	N62	70
PBR REALTY LLC Facility Status: Open - Inactive Global Id: T0603700523	531 COMMERCIAL ST	SSE 0 - 1/8 (0.076 mi.)	G69	75
CITY OF LOS ANGELES Facility Status: Completed - Case Closed Global Id: SLT4305856	255 TEMPLE ST	SW 1/8 - 1/4 (0.156 mi.)	135	215
TOSCO REFINING CO/CE	501 CENTER ST	SE 1/8 - 1/4 (0.177 mi.)	AD151	252

Facility Status: Open - Inactive Global Id: SL376402463

State and tribal registered storage tank lists

UST: The Underground Storage Tank database contains registered USTs. USTs are regulated under Subtitle I of the Resource Conservation and Recovery Act (RCRA). The data come from the State Water Resources Control Board's Hazardous Substance Storage Container Database.

A review of the UST list, as provided by EDR, and dated 03/14/2016 has revealed that there are 12 UST sites within approximately 0.25 miles of the target property.

Equal/Higher Elevation	Address	Direction / Distance	Map ID	Page
CHEVRON STATION #9-8 Facility ld: 23803	901 N ALAMEDA ST	NNW 0 - 1/8 (0.038 mi.)	H46	57
LACMTA Facility ld: 23715	900 LYON ST	E 0 - 1/8 (0.122 mi.)	V105	146
TWIN TOWERS CORRECTI Facility ld: 24166	450 BAUCHET ST	NE 0 - 1/8 (0.124 mi.)	T111	170
FIRST CENTRAL BANK Facility Id: 24437	686 N SPRING ST	NNW 1/8 - 1/4 (0.132 mi.)	121	186
MEN'S CENTRAL JAIL Facility Id: 25485	441 BAUCHET ST	NE 1/8 - 1/4 (0.147 mi.)	T129	206
LA COUNTY PARKING SE Facility Id: 25492	1055 N ALAMEDA ST	N 1/8 - 1/4 (0.169 mi.)	Y146	244
Lower Elevation	Address	Direction / Distance	Map ID	Page
Lower Elevation METROPOLITAN WATER D Facility Id: 25526	Address 700 N ALAMEDA STREET	Direction / Distance SW 0 - 1/8 (0.007 mi.)	Map ID	Page 36
METROPOLITAN WATER D				
METROPOLITAN WATER D Facility Id: 25526 METROPOLITAN DETENTI	700 N ALAMEDA STREET	SW 0 - 1/8 (0.007 mi.)	E28	36
METROPOLITAN WATER D Facility Id: 25526 METROPOLITAN DETENTI Facility Id: 25504 PIPER TECHNICAL CENT	700 N ALAMEDA STREET 535 N ALAMEDA ST	SW 0 - 1/8 (0.007 mi.) SSW 0 - 1/8 (0.094 mi.)	E28 J85	36 95
METROPOLITAN WATER D Facility Id: 25526 METROPOLITAN DETENTI Facility Id: 25504 PIPER TECHNICAL CENT Facility Id: 24163 CENTRAL DISTRICT HQ	700 N ALAMEDA STREET 535 N ALAMEDA ST 555 RAMIREZ ST	SW 0 - 1/8 (0.007 mi.) SSW 0 - 1/8 (0.094 mi.) ESE 0 - 1/8 (0.115 mi.)	E28 J85 U99	36 95 122

AST: A listing of aboveground storage tank petroleum storage tank locations.

A review of the AST list, as provided by EDR, and dated 08/01/2009 has revealed that there are 3 AST sites within approximately 0.25 miles of the target property.

Lower Elevation	Address	Direction / Distance	Map ID	Page
Not reported	501 CENTER	SE 1/8 - 1/4 (0.177 mi.)	AD149	251

Lower Elevation	Address	Direction / Distance	Map ID	Page
Not reported	501 CENTER ST	SE 1/8 - 1/4 (0.177 mi.)	AD150	251
Not reported	410 N CENTER ST	SE 1/8 - 1/4 (0.219 mi.)	AD181	321

State and tribal voluntary cleanup sites

VCP: Contains low threat level properties with either confirmed or unconfirmed releases and the project proponents have request that DTSC oversee investigation and/or cleanup activities and have agreed to provide coverage for DTSC's costs.

A review of the VCP list, as provided by EDR, and dated 02/01/2016 has revealed that there are 14 VCP sites within approximately 0.25 miles of the target property.

Equal/Higher Elevation	Address	Direction / Distance	Map ID	Page
SO CAL GAS/ALISO E M Status: Active Facility Id: 70000159	SECTOR E EXTENDS FRO	NE 1/8 - 1/4 (0.174 mi.)	AC148	246
SO CAL GAS/ALISO D M Status: Active Facility Id: 19490243	CESAR CHAVEZ AND LYO	E 1/8 - 1/4 (0.181 mi.)	AF157	266
BAUCHET ST SITE Status: Active Facility Id: 19490241	490 BAUCHET ST	NE 1/8 - 1/4 (0.219 mi.)	AC174	299
ALISO STREET INVESTI Status: Active Facility Id: 60001142	BAUCHET STREET, TEMP	E 1/8 - 1/4 (0.221 mi.)	AF188	335
Lower Elevation	Address	Direction / Distance	Map ID	Page
SO CAL GAS/ALISO MGP Status: Active Facility Id: 19490240	KELLER ST., VIGNES S	SE 0 - 1/8 (0.032 mi.)	G42	47
SO CAL GAS/ALISO SIT Status: Active Facility Id: 19490248	TEMPLE/VIGNES/LYON/K	SE 0 - 1/8 (0.086 mi.)	K72	77
ALISO SECTOR A DENNY Status: Certified / Operation & Mainten Facility Id: 60001379	530 RAMIREZ STREET ance	ESE 0 - 1/8 (0.091 mi.)	K81	86
SO CAL GAS/ALISO MGP Status: Active Facility Id: 19490235	KELLER ST, VIGNES ST	ESE 0 - 1/8 (0.092 mi.)	K82	89
SO CAL GAS/ALISO SEC Status: Active Facility Id: 60000173	NORTHWEST CORNER OF	SE 0 - 1/8 (0.102 mi.)	S89	98
SO CAL GAS/ALISO B M Status: Active Facility Id: 19490244	555 RAMIREZ STREET	ESE 0 - 1/8 (0.115 mi.)	U101	127
SO CAL GAS/ALISO SEC	CENTER ST @ COMMERCI	SE 1/8 - 1/4 (0.134 mi.)	S122	187

Status: Certified O&M - Land Use Restrictions Only

Facility Id: 19490242

SO CAL GAS/ALISO SEC Status: Active Facility Id: 60000169	SOUTHWEST CORNER OF	SSE 1/8 - 1/4 (0.203 mi.)	AB166	282
SO CAL GAS/ALISO SEC Status: Active Facility Id: 60000171	NORTHEAST CORNER OF	SE 1/8 - 1/4 (0.204 mi.)	AD167	285
LOS ANGELES COUNTY M	410 CENTER STREET	SE 1/8 - 1/4 (0.219 mi.)	AD178	311

Status: Certified O&M - Land Use Restrictions Only

Facility Id: 60000170

ADDITIONAL ENVIRONMENTAL RECORDS

Local Lists of Landfill / Solid Waste Disposal Sites

SWRCY: A listing of recycling facilities in California.

A review of the SWRCY list, as provided by EDR, and dated 12/14/2015 has revealed that there is 1 SWRCY site within approximately 0.25 miles of the target property.

Equal/Higher Elevation	Address	Direction / Distance	Map ID	Page
LOS ANGELES RECYCLIN	1000 N MAIN ST	NNE 1/8 - 1/4 (0.219 mi.)	AH177	307
Cert Id: RC188182.001				

Local Lists of Registered Storage Tanks

SWEEPS UST: Statewide Environmental Evaluation and Planning System. This underground storage tank listing was updated and maintained by a company contacted by the SWRCB in the early 1990's. The listing is no longer updated or maintained. The local agency is the contact for more information on a site on the SWEEPS list.

A review of the SWEEPS UST list, as provided by EDR, and dated 06/01/1994 has revealed that there are 29 SWEEPS UST sites within approximately 0.25 miles of the target property.

Equal/Higher Elevation	Address	Direction / Distance	Map ID	Page
U S POST OFFICE Comp Number: 7700	900 N ALAMEDA ST	NNW 0 - 1/8 (0.024 mi.)	D39	46
JOE BEZERRA CHEVRON Status: A Tank Status: A Comp Number: 5489	901 N ALAMEDA ST	NNW 0 - 1/8 (0.038 mi.)	H45	55
HYDRILL INC Comp Number: 7073	1000 ALHAMBRA AVE	NNE 0 - 1/8 (0.041 mi.)	147	57
ARCO SERVICE STATION Comp Number: 4634	701 N MAIN ST	NNW 0 - 1/8 (0.060 mi.)	H55	64
MIKA CORP.	712 VIGNES ST	ESE 0 - 1/8 (0.062 mi.)	L57	65

Comp Number: 7887				
GIBBS REALTY Comp Number: 6714	739 N MAIN ST	NNW 0 - 1/8 (0.069 mi.)	H64	70
L.A. COUNTY MENS CEN Status: A Tank Status: A Comp Number: 1700 Comp Number: 12620	429 BAUCHET ST	NE 0 - 1/8 (0.103 mi.)	T90	101
RTD-LOCATION 30 Status: A Comp Number: 3769	900 LYON ST	E 0 - 1/8 (0.122 mi.)	V106	146
UNITED STATES POST O Comp Number: 4399	760 N MAIN ST	N 1/8 - 1/4 (0.132 mi.)	Y120	186
LOS ANGELES FIRE STA Status: A Tank Status: A Comp Number: 2637	800 N MAIN ST	N 1/8 - 1/4 (0.140 mi.)	Y126	197
MEN'S CENTRAL JAIL Status: A Comp Number: 1469	441 E BAUCHET ST	NE 1/8 - 1/4 (0.147 mi.)	T130	206
ALAMEDA STREET GARAG Status: A Tank Status: A Comp Number: 1466	1055 N ALAMEDA ST	N 1/8 - 1/4 (0.169 mi.)	Y145	242
CATHAY MANOR Comp Number: 6459	600 N BROADWAY	NW 1/8 - 1/4 (0.188 mi.)	160	274
FEDERAL BUILDING Comp Number: 3763	300 N LOS ANGELES ST	SW 1/8 - 1/4 (0.198 mi.)	AG164	277
FREIGHT SHEDS B&C Comp Number: 2290	117 COLLEGE ST	NNE 1/8 - 1/4 (0.207 mi.)	AH168	289
INTERNAL SERVICES DE Comp Number: 7579	488 S BAUCHET ST	NE 1/8 - 1/4 (0.218 mi.)	AC172	297
VAN DE HORST CORP OF Status: A Comp Number: 3761	496 BAUCHET ST	NE 1/8 - 1/4 (0.220 mi.)	AC184	324
Lower Elevation	Address	Direction / Distance	Map ID	Page
L A UNION PASSENGER Comp Number: 7170	726 N ALAMEDA ST	WSW 0 - 1/8 (0.006 mi.)	E26	35
MAHMOUD M KOBAISSI Comp Number: 500	530 MACY ST	ENE 0 - 1/8 (0.020 mi.)	C34	38
S/P CO Comp Number: 5849	501 COMMERCIAL ST	SSE 0 - 1/8 (0.068 mi.)	N 60	68
S & P COMPANY Comp Number: 6841	706 COMMERCIAL ST	SE 0 - 1/8 (0.104 mi.)	P91	102
PIPER TECH CENTER Status: A Tank Status: A	555 RAMIREZ ST	ESE 0 - 1/8 (0.115 mi.)	U94	106

Comp Number: 2435				
CENTRAL DISTRICT HQ Status: A Comp Number: 6104	410 E DUCOMMUN ST	SSW 0 - 1/8 (0.123 mi.)	W109	167
ALAMEDA MOBIL SERVIC Status: A Tank Status: A Comp Number: 2336	520 N ALAMEDA ST	SSW 0 - 1/8 (0.124 mi.)	X117	179
VETERANS ADMINISTRAT Comp Number: 7364	461 N ALAMEDA ST	SSW 1/8 - 1/4 (0.156 mi.)	X136	216
DEPARTMENT OF WATER Status: A Tank Status: A Comp Number: 6586	433 TEMPLE ST	SSE 1/8 - 1/4 (0.159 mi.)	AA139	231
CENTER STREET TERMIN Status: A Tank Status: A Comp Number: 777	501 CENTER ST	SE 1/8 - 1/4 (0.177 mi.)	AD153	256
FRIEDMAN BAG CO INC Comp Number: 1539	801 E COMMERCIAL ST	SE 1/8 - 1/4 (0.181 mi.)	AE155	258
LOS ANGELES COUNTY M Comp Number: 1030	410 CENTER STREET	SE 1/8 - 1/4 (0.219 mi.)	AD178	311

HIST UST: Historical UST Registered Database.

A review of the HIST UST list, as provided by EDR, and dated 10/15/1990 has revealed that there are 14 HIST UST sites within approximately 0.25 miles of the target property.

Equal/Higher Elevation	Address	Direction / Distance	Map ID	Page
TERMINAL ANNEX Facility Id: 00000041175	900 N ALAMEDA	NNW 0 - 1/8 (0.024 mi.)	D37	43
JOE BEZERRA CHEVRON Facility Id: 00000063148	901 N ALAMEDA ST	NNW 0 - 1/8 (0.038 mi.)	H45	55
FIRE STATION 4 Facility Id: 00000047468	800 N MAIN ST	N 1/8 - 1/4 (0.140 mi.)	Y124	194
LA CO., SHERIFF'S DE 1X FEDERAL BUILDING FREIGHT SHEDS B&C VAN DER HORST CORP O Facility Id: 00000029179	441 BAUCHET ST 300 N LOS ANGELES ST 117 COLLEGE ST 496 BAUCHET ST	NE 1/8 - 1/4 (0.147 mi.) SW 1/8 - 1/4 (0.198 mi.) NNE 1/8 - 1/4 (0.207 mi.) NE 1/8 - 1/4 (0.220 mi.)	T128 AG163 AH168 AC187	199 276 289 334
Lower Elevation	Address	Direction / Distance	Map ID	Page
PROPERTY Facility Id: 00000005491	510 E COMMERCIAL ST	SSE 0 - 1/8 (0.077 mi.)	N70	76
PIPER TECH CENTER Facility Id: 00000047074	555 RAMIREZ ST	ESE 0 - 1/8 (0.115 mi.)	U100	123
CENTRAL DISTRICT HQ RICHARDS FRIENDLY SE	410 E DUCOMMUN ST 520 N ALAMEDA ST	SSW 0 - 1/8 (0.123 mi.) SSW 0 - 1/8 (0.124 mi.)	W109 X118	167 182

Facility Id: 00000041708				
TOSCO REFINING CO/CE Facility ld: 00000006616	501 CENTER ST	SE 1/8 - 1/4 (0.177 mi.)	AD151	252
HRSE-TMG I, LLC	801 E COMMERCIAL ST	SE 1/8 - 1/4 (0.181 mi.)	AE156	265
MANLEY OIL CO	410 CENTER ST	SE 1/8 - 1/4 (0.219 mi.)	AD179	318
Facility Id: 00000016800				

CA FID UST: The Facility Inventory Database contains active and inactive underground storage tank locations. The source is the State Water Resource Control Board.

A review of the CA FID UST list, as provided by EDR, and dated 10/31/1994 has revealed that there are 30 CA FID UST sites within approximately 0.25 miles of the target property.

Equal/Higher Elevation	Address	Direction / Distance	Map ID	Page
U S POST OFFICE Facility Id: 19004917 Status: I	900 N ALAMEDA ST	NNW 0 - 1/8 (0.024 mi.)	D39	46
HYDRILL INC Facility Id: 19054578 Status: I	1000 ALHAMBRA AVE	NNE 0 - 1/8 (0.041 mi.)	147	57
ARCO SERVICE STATION Facility Id: 19007215 Status: I	701 N MAIN ST	NNW 0 - 1/8 (0.060 mi.)	H55	64
MIKA CORP. Facility Id: 19056532 Status: A	712 VIGNES ST	ESE 0 - 1/8 (0.062 mi.)	L57	65
GIBBS REALTY Facility Id: 19056319 Status: A	739 N MAIN ST	NNW 0 - 1/8 (0.069 mi.)	H64	70
JOHN PETTIT Facility Id: 19054699 Status: I	1028 N ALAMEDA ST	N 0 - 1/8 (0.083 mi.)	71	77
L.A. COUNTY MENS CEN Facility Id: 19002211 Status: A	429 BAUCHET ST	NE 0 - 1/8 (0.103 mi.)	T90	101
RTD-LOCATION 30 Facility Id: 19022046 Status: A	900 LYON ST	E 0 - 1/8 (0.122 mi.)	V106	146
UNITED STATES POST O Facility Id: 19021639 Status: A	760 N MAIN ST	N 1/8 - 1/4 (0.132 mi.)	Y120	186
LOS ANGELES FIRE STA Facility Id: 19011130 Status: A	800 N MAIN ST	N 1/8 - 1/4 (0.140 mi.)	Y126	197
MEN'S CENTRAL JAIL Facility Id: 19011148 Status: A	441 E BAUCHET ST	NE 1/8 - 1/4 (0.147 mi.)	T130	206
ALAMEDA STREET GARAG	1055 N ALAMEDA ST	N 1/8 - 1/4 (0.169 mi.)	Y145	242

Facility Id: 19030315 Status: A				
CATHAY MANOR Facility Id: 19016997 Status: A	600 N BROADWAY	NW 1/8 - 1/4 (0.188 mi.)	160	274
FEDERAL BUILDING Facility Id: 19004898 Status: I	300 N LOS ANGELES ST	SW 1/8 - 1/4 (0.198 mi.)	AG164	277
FREIGHT SHEDS B&C Facility Id: 19055493 Status: A	117 COLLEGE ST	NNE 1/8 - 1/4 (0.207 mi.)	AH168	289
INTERNAL SERVICES DE Facility Id: 19054629 Status: I	488 S BAUCHET ST	NE 1/8 - 1/4 (0.218 mi.)	AC172	297
VAN DE HORST CORP OF Facility Id: 19028839 Status: A	496 BAUCHET ST	NE 1/8 - 1/4 (0.220 mi.)	AC184	324
Lower Elevation	Address	Direction / Distance	Map ID	Page
L A UNION PASSENGER Facility Id: 19056450 Status: A	726 N ALAMEDA ST	WSW 0 - 1/8 (0.006 mi.)	E26	35
MAHMOUD M KOBAISSI Facility Id: 19054179 Status: I	530 MACY ST	ENE 0 - 1/8 (0.020 mi.)	C34	38
S/P CO Facility Id: 19003826 Status: A	501 COMMERCIAL ST	SSE 0 - 1/8 (0.068 mi.)	N60	68
DEPT OF TRANSPORTATI Facility Id: 19056053 Status: A	430 COMMERCIAL ST	S 0 - 1/8 (0.073 mi.)	O67	74
S & P COMPANY Facility Id: 19054547 Status: I	706 COMMERCIAL ST	SE 0 - 1/8 (0.104 mi.)	P91	102
PIPER TECH CENTER Facility Id: 19003889 Status: A	555 RAMIREZ ST	ESE 0 - 1/8 (0.115 mi.)	U94	106
CENTRAL DISTRICT HQ Facility Id: 19028047 Status: A	410 E DUCOMMUN ST	SSW 0 - 1/8 (0.123 mi.)	W109	167
ALAMEDA MOBIL SERVIC Facility Id: 19001184 Status: A	520 N ALAMEDA ST	SSW 0 - 1/8 (0.124 mi.)	X117	179
VETERANS ADMINISTRAT Facility Id: 19054606 Status: I	461 N ALAMEDA ST	SSW 1/8 - 1/4 (0.156 mi.)	X136	216
DEPARTMENT OF WATER Facility Id: 19010483 Status: A	433 E TEMPLE ST	SSE 1/8 - 1/4 (0.159 mi.)	AA141	239
CENTER STREET TERMIN	501 CENTER ST	SE 1/8 - 1/4 (0.177 mi.)	AD153	256

Facility Id: 19000215

Status: A

FRIEDMAN BAG CO INC 801 E COMMERCIAL ST SE 1/8 - 1/4 (0.181 mi.) AE155 258

Facility Id: 19001341

Status: I

LOS ANGELES COUNTY M 410 CENTER STREET SE 1/8 - 1/4 (0.219 mi.) AD178 311

Facility Id: 19024686

Status: I

Local Land Records

DEED: The use of recorded land use restrictions is one of the methods the DTSC uses to protect the public from unsafe exposures to hazardous substances and wastes .

A review of the DEED list, as provided by EDR, and dated 03/07/2016 has revealed that there are 4 DEED sites within approximately 0.25 miles of the target property.

Equal/Higher Elevation	Address	Direction / Distance	Map ID	Page
SO CAL GAS/ALISO E M Status: ACTIVE Envirostor ID: 70000159	SECTOR E EXTENDS FRO	NE 1/8 - 1/4 (0.174 mi.)	AC148	246
BAUCHET ST SITE Status: ACTIVE Envirostor ID: 19490241	490 BAUCHET ST	NE 1/8 - 1/4 (0.219 mi.)	AC174	299
Lower Elevation	Address	Direction / Distance	Map ID	Page
SO CAL GAS/ALISO SEC Status: CERTIFIED O&M - LAND UEnvirostor ID: 19490242	CENTER ST @ COMMERCI USE RESTRICTIONS ONLY	SE 1/8 - 1/4 (0.134 mi.)	S122	187

Other Ascertainable Records

RCRA NonGen / NLR: RCRAInfo is EPA's comprehensive information system, providing access to data supporting the Resource Conservation and Recovery Act (RCRA) of 1976 and the Hazardous and Solid Waste Amendments (HSWA) of 1984. The database includes selective information on sites which generate, transport, store, treat and/or dispose of hazardous waste as defined by the Resource Conservation and Recovery Act (RCRA). Non-Generators do not presently generate hazardous waste.

A review of the RCRA NonGen / NLR list, as provided by EDR, and dated 12/09/2015 has revealed that there are 3 RCRA NonGen / NLR sites within approximately 0.25 miles of the target property.

Equal/Higher Elevation	Address	Direction / Distance	Map ID	Page
USPS	900 N ALAMEDA ST	NNW 0 - 1/8 (0.024 mi.)	D38	45
BAUCHET ST SITE	490 BAUCHET ST	NE 1/8 - 1/4 (0.219 mi.)	AC176	304
BAUCHET STREET	496 BAUCHET STREET	NE 1/8 - 1/4 (0.220 mi.)	AC186	332

Cortese: The sites for the list are designated by the State Water Resource Control Board (LUST), the Integrated Waste Board (SWF/LS), and the Department of Toxic Substances Control (Cal-Sites).

A review of the Cortese list, as provided by EDR, and dated 12/28/2015 has revealed that there is 1 Cortese site within approximately 0.25 miles of the target property.

Equal/Higher Elevation	Address	Direction / Distance	Map ID	Page
SOUTHERN CALIFORNIA		E 1/8 - 1/4 (0.219 mi.)	AF182	321
Envirostor Id: 80001142				
Cleanup Status: ACTIVE				

HIST CORTESE: The sites for the list are designated by the State Water Resource Control Board [LUST], the Integrated Waste Board [SWF/LS], and the Department of Toxic Substances Control [CALSITES]. This listing is no longer updated by the state agency.

A review of the HIST CORTESE list, as provided by EDR, and dated 04/01/2001 has revealed that there are 9 HIST CORTESE sites within approximately 0.25 miles of the target property.

Equal/Higher Elevation	Address	Direction / Distance	Map ID	Page
MOGUL CORPORATION Reg Id: 19510059	967 VIGNES	NE 0 - 1/8 (0.053 mi.)	F50	60
LA COUNTY CENTRAL JA Reg ld: 900120298	441 BAUCHET ST	NE 1/8 - 1/4 (0.147 mi.)	T131	208
FANSTEEL CA DROP FOR Reg ld: 3181	1033 ALHAMBRA AVE	N 1/8 - 1/4 (0.158 mi.)	Z137	217
LA CO PARKING GARAGE Reg ld: 900120161	1035 ALAMEDA ST N	N 1/8 - 1/4 (0.158 mi.)	Y138	228
Lower Elevation	Address	Direction / Distance	Map ID	Page
CALTRANS - COMMERCIA Reg ld: 900120270	501 COMMERCIAL	SSE 0 - 1/8 (0.068 mi.)	N62	70
SO CAL GAS/ALISO B M Reg ld: 900120398	555 RAMIREZ STREET	ESE 0 - 1/8 (0.115 mi.)	U101	127
MOBIL #11-HDH Reg Id: 900120243 Reg Id: 900120243A	520 ALAMEDA ST N	SSW 0 - 1/8 (0.124 mi.)	X115	174
FRIEDMAN BAG CO INC Reg Id: 900120407	801 E COMMERCIAL ST	SE 1/8 - 1/4 (0.181 mi.)	AE155	258
VETERANS AFFAIRS OUT Reg ld: 900120261	351 TEMPLE ST E	SSW 1/8 - 1/4 (0.244 mi.)	AI192	342

EDR HIGH RISK HISTORICAL RECORDS

EDR Exclusive Records

EDR MGP: The EDR Proprietary Manufactured Gas Plant Database includes records of coal gas plants (manufactured gas plants) compiled by EDR's researchers. Manufactured gas sites were used in the United States from the 1800's to 1950's to produce a gas that could be distributed and used as fuel. These plants used whale oil, rosin, coal, or a mixture of coal, oil, and water that also produced a significant amount of waste. Many of the byproducts of the gas production, such as coal tar (oily waste containing volatile and non-volatile chemicals), sludges, oils and other compounds are potentially hazardous to human health and the environment. The byproduct from this process was frequently disposed of directly at the plant site and can remain or spread slowly, serving as a continuous source of soil and groundwater contamination.

A review of the EDR MGP list, as provided by EDR, has revealed that there are 5 EDR MGP sites within approximately 0.25 miles of the target property.

Equal/Higher Elevation	Address	Direction / Distance	Map ID	Page
SO CAL GAS/ALISO D M	CESAR CHAVEZ AND LYO	ENE 1/8 - 1/4 (0.177 mi.)	154	258
SO CAL GAS/ALISO E	490 BAUCHET STREET A	NE 1/8 - 1/4 (0.219 mi.)	AC175	304
Lower Elevation	Address	Direction / Distance	Map ID	Page
SO CAL GAS/ALISO A M	KELLER ST., VIGNES S	ESE 0 - 1/8 (0.062 mi.)	K56	65
SO CAL GAS/ALISO B M	555 RAMIREZ STREET	ESE 0 - 1/8 (0.115 mi.)	U96	116
SO CAL GAS/ALISO C M	CENTER ST @ COMMERCI	SE 1/8 - 1/4 (0.181 mi.)	AB158	273

EDR Hist Auto: EDR has searched selected national collections of business directories and has collected listings of potential gas station/filling station/service station sites that were available to EDR researchers. EDR's review was limited to those categories of sources that might, in EDR's opinion, include gas station/filling station/service station establishments. The categories reviewed included, but were not limited to gas, gas station, gasoline station, filling station, auto, automobile repair, auto service station, service station, etc. This database falls within a category of information EDR classifies as "High Risk Historical Records", or HRHR. EDR's HRHR effort presents unique and sometimes proprietary data about past sites and operations that typically create environmental concerns, but may not show up in current government records searches.

A review of the EDR Hist Auto list, as provided by EDR, has revealed that there are 18 EDR Hist Auto sites within approximately 0.125 miles of the target property.

Equal/Higher Elevation	Address	Direction / Distance	Map ID	Page
JEFFRIES G W	853 N ALAMEDA ST	NNW 0 - 1/8 (0.030 mi.)	D41	47
Not reported	901 N ALAMEDA ST	NNW 0 - 1/8 (0.038 mi.)	H44	54
Not reported	1020 N VIGNES ST	NNE 0 - 1/8 (0.042 mi.)	149	60
ENCINAS FRANK	651 N MAINE AVE	NW 0 - 1/8 (0.068 mi.)	M59	68
WEST COAST AUTO PART	649 N MAINE AVE	NW 0 - 1/8 (0.069 mi.)	M63	70
UNG HENRY	426 N LOS ANGELES ST	WSW 0 - 1/8 (0.088 mi.)	78	86
RIVERA T M	610 N MAINE AVE	WNW 0 - 1/8 (0.091 mi.)	R80	86
Lower Elevation	Address	Direction / Distance	Map ID	Page
REHN W L	496 MACY	ENE 0 - 1/8 (0.006 mi.)	C24	34
Not reported	880 N ALAMEDA ST	NW 0 - 1/8 (0.006 mi.)	D25	35
LEE HONG	714 N ALAMEDA ST	WSW 0 - 1/8 (0.007 mi.)	E27	36
GOLDEN LUBRICANTS IN	505 MACY	ENE 0 - 1/8 (0.012 mi.)	B30	37
PACIFIC COAST SERVIC	701 N ALAMEDA ST	SW 0 - 1/8 (0.014 mi.)	E32	38
PALETTA BARI	520 MACY	ENE 0 - 1/8 (0.016 mi.)	C33	38
RENALDO GUSTAV	546 MACY	E 0 - 1/8 (0.026 mi.)	C40	47
B M SERVIE	620 N ALAMEDA ST	SW 0 - 1/8 (0.055 mi.)	J53	64
RASMUSSEN A M	418 ALISO ST	S 0 - 1/8 (0.074 mi.)	O68	74
KATZ BARNEY	410 N LOS ANGELES ST	WSW 0 - 1/8 (0.105 mi.)	Q92	103

Lower Elevation	Address	Direction / Distance	Map ID	Page
Not reported	520 N ALAMEDA ST	SSW 0 - 1/8 (0.124 mi.)	X113	172

EDR Hist Cleaner: EDR has searched selected national collections of business directories and has collected listings of potential dry cleaner sites that were available to EDR researchers. EDR's review was limited to those categories of sources that might, in EDR's opinion, include dry cleaning establishments. The categories reviewed included, but were not limited to dry cleaners, cleaners, laundry, laundromat, cleaning/laundry, wash & dry etc. This database falls within a category of information EDR classifies as "High Risk Historical Records", or HRHR. EDR's HRHR effort presents unique and sometimes proprietary data about past sites and operations that typically create environmental concerns, but may not show up in current government records searches.

A review of the EDR Hist Cleaner list, as provided by EDR, has revealed that there are 11 EDR Hist Cleaner sites within approximately 0.125 miles of the target property.

Equal/Higher Elevation	Address	Direction / Distance	Map ID	Page	
ABREGO JOSE	414 BAUCHET ST	NE 0 - 1/8 (0.021 mi.)	F35	40	
MUN SAM	518 N LOS ANGELES ST	W 0 - 1/8 (0.058 mi.)	54	64	
TERRAZAS MANUEL	608 N MAINE AVE	WNW 0 - 1/8 (0.099 mi.)	R87	95	
Lower Elevation	Address	Direction / Distance	Map ID	Page	
SAM MUN	719 N ALAMEDA ST	WSW 0 - 1/8 (0.014 mi.)	E31	37	
XEPLATES NICHOLAS	1151/2 COMMERCIAL ST	SSE 0 - 1/8 (0.087 mi.)	N74	85	
WIRICHAGA FRANCISCO	1151/2 E COMMERCIAL	SSE 0 - 1/8 (0.087 mi.)	N75	85	
LEE ON	1111/2 E COMMERCIAL	SSE 0 - 1/8 (0.087 mi.)	N76	85	
HOP YUN	219 ALISO ST	WSW 0 - 1/8 (0.088 mi.)	Q77	85	
YICK SAM	217 ALISO ST	WSW 0 - 1/8 (0.090 mi.)	Q79	86	
YICK L	213 ALISO ST	WSW 0 - 1/8 (0.094 mi.)	Q83	93	
GEE LUNG CO	209 ALISO ST	WSW 0 - 1/8 (0.098 mi.)	Q86	95	

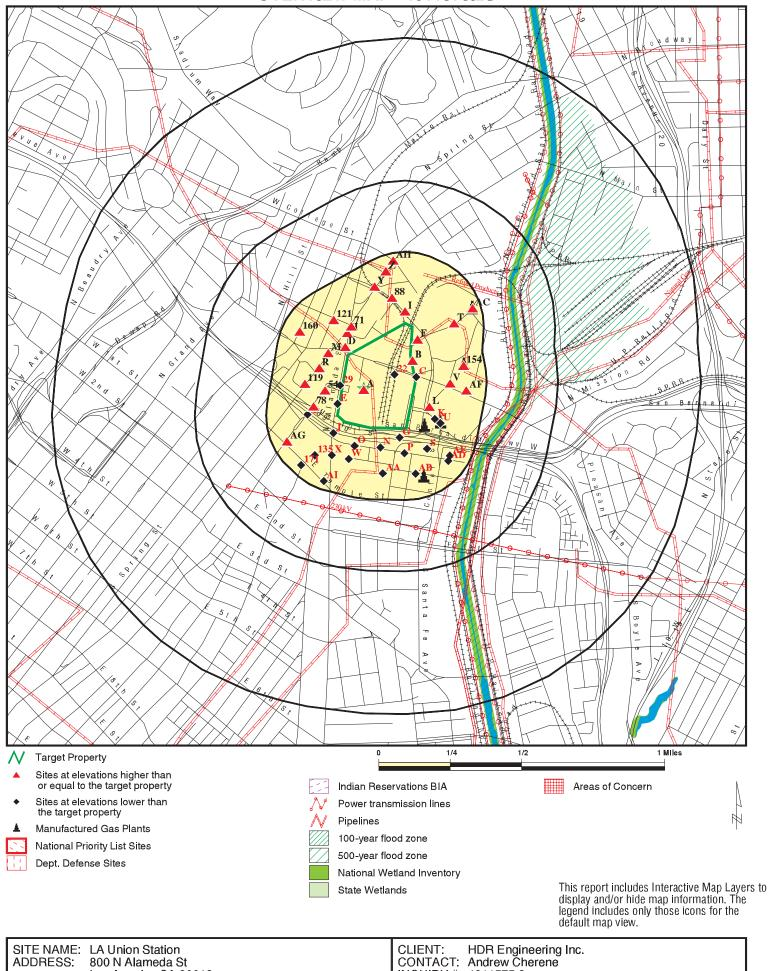
Due to poor or inadequate address information, the following sites were not mapped. Count: 3 records.

Site Name

LA CO FIRE STATION #29 LOS ANGELES HARBOR DRUM RAMIREZ STREET INVESTIGATION Database(s)

RGA LUST SEMS-ARCHIVE ENVIROSTOR, VCP

OVERVIEW MAP - 4611575.2S



Los Angeles CA 90012

34.056154 / 118.235961

LAT/LONG:

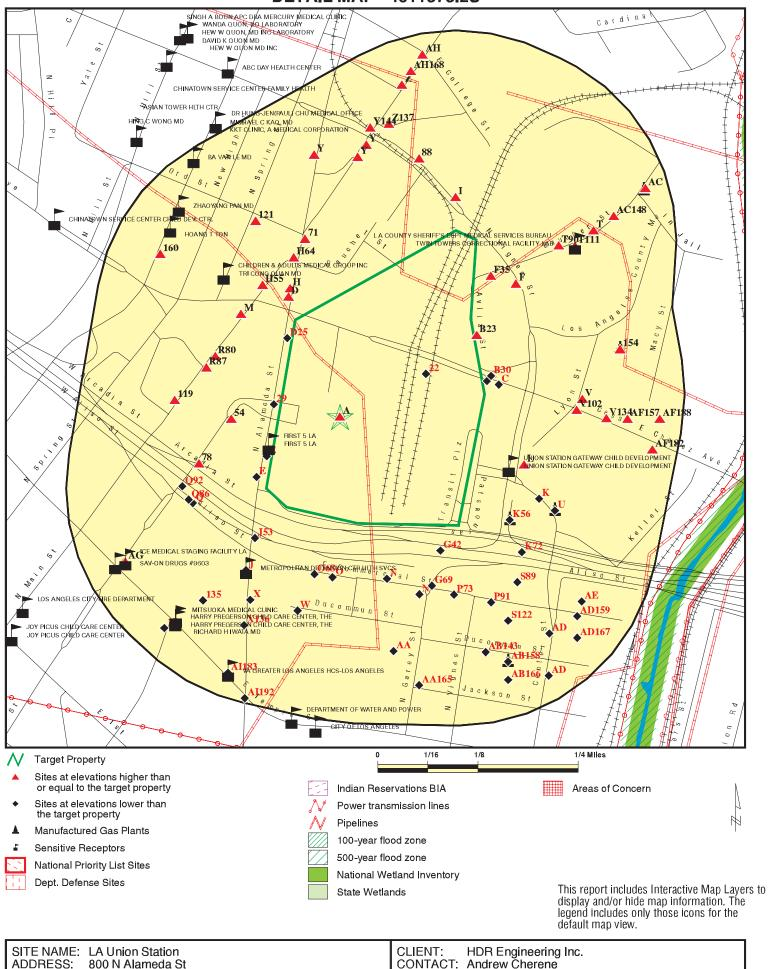
Copyright © 2016 EDR, Inc. © 2015 TomTom Rel. 2015.

May 06, 2016 11:47 am

INQUIRY #: 4611575.2s

DATE:

DETAIL MAP - 4611575.2S



Los Angeles CA 90012

34.056154 / 118.235961

LAT/LONG:

May 06, 2016 11:50 am

Copyright © 2016 EDR, Inc. © 2015 TomTom Rel. 2015.

4611575.2s

INQUIRY #:

DATE:

MAP FINDINGS SUMMARY

Database	Search Distance (Miles)	Target Property	< 1/8	1/8 - 1/4	1/4 - 1/2	1/2 - 1	> 1	Total Plotted
STANDARD ENVIRONMEN	TAL RECORDS							
Federal NPL site list								
NPL Proposed NPL NPL LIENS	1.000 1.000 TP		0 0 NR	0 0 NR	0 0 NR	0 0 NR	NR NR NR	0 0 0
Federal Delisted NPL sit	e list							
Delisted NPL	0.250		0	0	NR	NR	NR	0
Federal CERCLIS list								
FEDERAL FACILITY SEMS	0.250 0.250		0 0	0 1	NR NR	NR NR	NR NR	0 1
Federal CERCLIS NFRA	P site list							
SEMS-ARCHIVE	0.250	1	1	3	NR	NR	NR	5
Federal RCRA CORRAC	TS facilities li	st						
CORRACTS	0.250		0	0	NR	NR	NR	0
Federal RCRA non-COR	RACTS TSD f	acilities list						
RCRA-TSDF	0.250		0	0	NR	NR	NR	0
Federal RCRA generator	rs list							
RCRA-LQG RCRA-SQG RCRA-CESQG	0.250 0.250 0.250	1	7 8 1	8 11 0	NR NR NR	NR NR NR	NR NR NR	16 19 1
Federal institutional con engineering controls reg								
LUCIS US ENG CONTROLS	0.250 0.250		0 0	0 0	NR NR	NR NR	NR NR	0 0
US INST CONTROL	0.250		0	0	NR	NR	NR	0
Federal ERNS list								
ERNS	TP	6	NR	NR	NR	NR	NR	6
State- and tribal - equiva	alent NPL							
RESPONSE	0.250		0	0	NR	NR	NR	0
State- and tribal - equiva	alent CERCLIS	3						
ENVIROSTOR	0.250		7	9	NR	NR	NR	16
State and tribal landfill a solid waste disposal site								
SWF/LF	0.250		0	0	NR	NR	NR	0
State and tribal leaking	storage tank l	ists						
LUST	0.250		9	7	NR	NR	NR	16

MAP FINDINGS SUMMARY

Database	Search Distance (Miles)	Target Property	< 1/8	1/8 - 1/4	1/4 - 1/2	<u>1/2 - 1</u>	<u>> 1</u>	Total Plotted
INDIAN LUST SLIC	0.250 0.250		0 7	0 5	NR NR	NR NR	NR NR	0 12
State and tribal registere	ed storage tal	nk lists						
FEMA UST UST AST INDIAN UST	0.250 0.250 0.250 0.250		0 8 0 0	0 4 3 0	NR NR NR NR	NR NR NR NR	NR NR NR NR	0 12 3 0
State and tribal voluntary	y cleanup sit	es						
INDIAN VCP VCP	0.250 0.250		0 6	0 8	NR NR	NR NR	NR NR	0 14
State and tribal Brownfie	elds sites							
BROWNFIELDS	0.250		0	0	NR	NR	NR	0
ADDITIONAL ENVIRONMEN	ITAL RECORD	<u>s</u>						
Local Brownfield lists								
US BROWNFIELDS	0.250		0	0	NR	NR	NR	0
Local Lists of Landfill / S Waste Disposal Sites	Solid							
WMUDS/SWAT SWRCY HAULERS INDIAN ODI ODI DEBRIS REGION 9	0.250 0.250 TP 0.250 0.250 0.250		0 0 NR 0 0	0 1 NR 0 0	NR NR NR NR NR NR	NR NR NR NR NR	NR NR NR NR NR NR	0 1 0 0 0
Local Lists of Hazardous Contaminated Sites	s waste /							
US HIST CDL AOCONCERN HIST Cal-Sites SCH CDL Toxic Pits US CDL	TP 0.250 0.250 0.250 TP 0.250 TP		NR 0 0 0 NR 0 NR	NR 0 0 0 NR 0 NR	NR NR NR NR NR NR	NR NR NR NR NR NR	NR NR NR NR NR NR	0 0 0 0 0 0
Local Lists of Registered	d Storage Tai	nks						
SWEEPS UST HIST UST CA FID UST	0.250 0.250 0.250	1 1 1	15 6 16	14 8 14	NR NR NR	NR NR NR	NR NR NR	30 15 31
Local Land Records								
LIENS LIENS 2 DEED	TP TP 0.250		NR NR 0	NR NR 4	NR NR NR	NR NR NR	NR NR NR	0 0 4
Records of Emergency Release Reports								
HMIRS	TP		NR	NR	NR	NR	NR	0

MAP FINDINGS SUMMARY

Database	Search Distance (Miles)	Target Property	< 1/8	1/8 - 1/4	1/4 - 1/2	<u>1/2 - 1</u>	> 1	Total Plotted
CHMIRS LDS MCS SPILLS 90	TP TP TP TP	3	NR NR NR NR	NR NR NR NR	NR NR NR NR	NR NR NR NR	NR NR NR NR	3 0 0 0
Other Ascertainable Reco	ords							
Other Ascertainable Reco	0.250 0.250 0.250 0.250 0.250 TP TP 0.250 TP TP 0.250 TP	1	1 0 0 0 RR O RR R O R RR RR RR RR O RR RR RR O O O O RR O ROO O O	2 0 0 0 RR 0 RR N 0 RR RR RR RR N 0 RR RR N 0 0 0 0	NR R R R R R R R R R R R R R R R R R R	RR R R R R R R R R R R R R R R R R R R	RCCCCCCCCCCCCCCCCCCCCCCCCCCCCCCCCCCCC	3 0 0 0 0 0 0 0 0 0 0 0 0 0 0 0 0 0 0 0
EMI ENF Financial Assurance HAZNET HIST CORTESE LOS ANGELES CO. HMS HWP HWT MINES	TP TP TP TP 0.250 TP 0.250 0.250 TP	6	NR NR NR NR 4 NR 0 0	NR NR NR NR 5 NR 0 0	NR NR NR NR NR NR NR NR	NR NR NR NR NR NR NR NR	NR NR NR NR NR NR NR NR	1 0 0 6 9 0 0