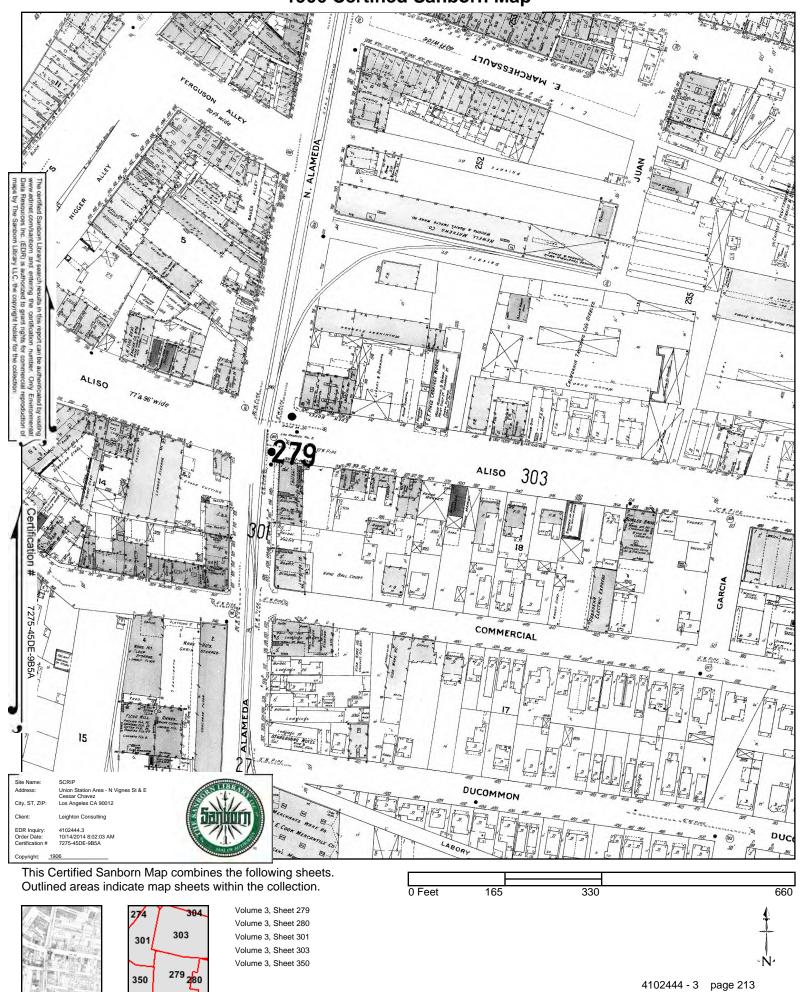
Link Union Station

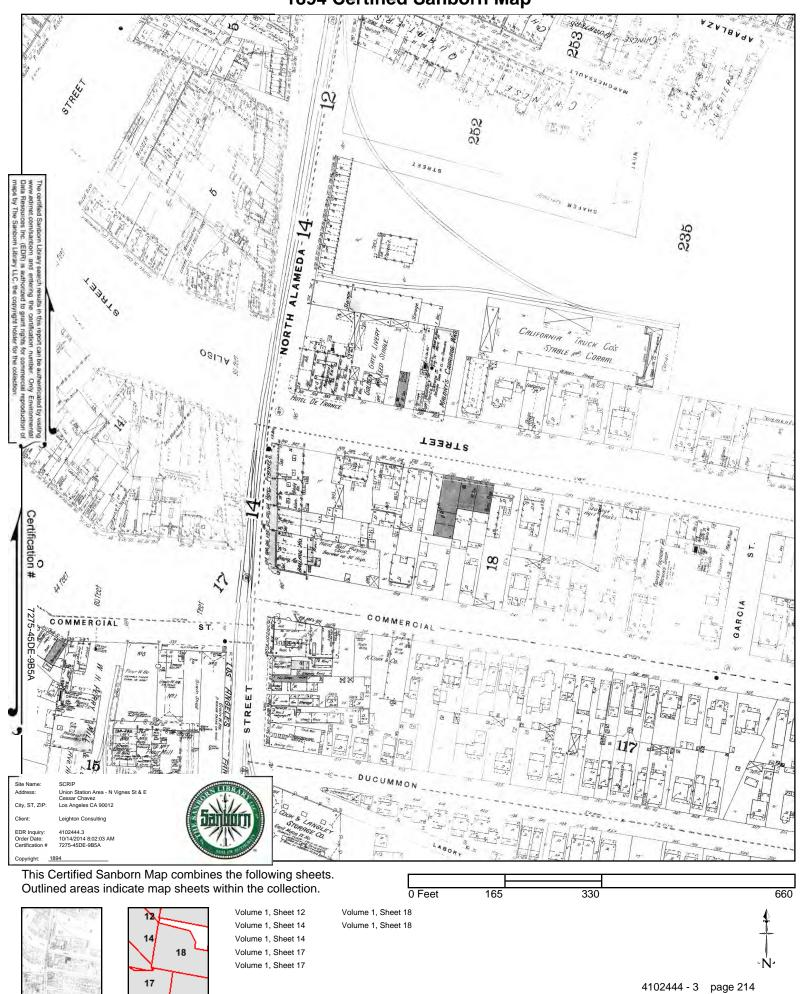
DRAFT – Phase I Environmental Site Assessment *October 2016*

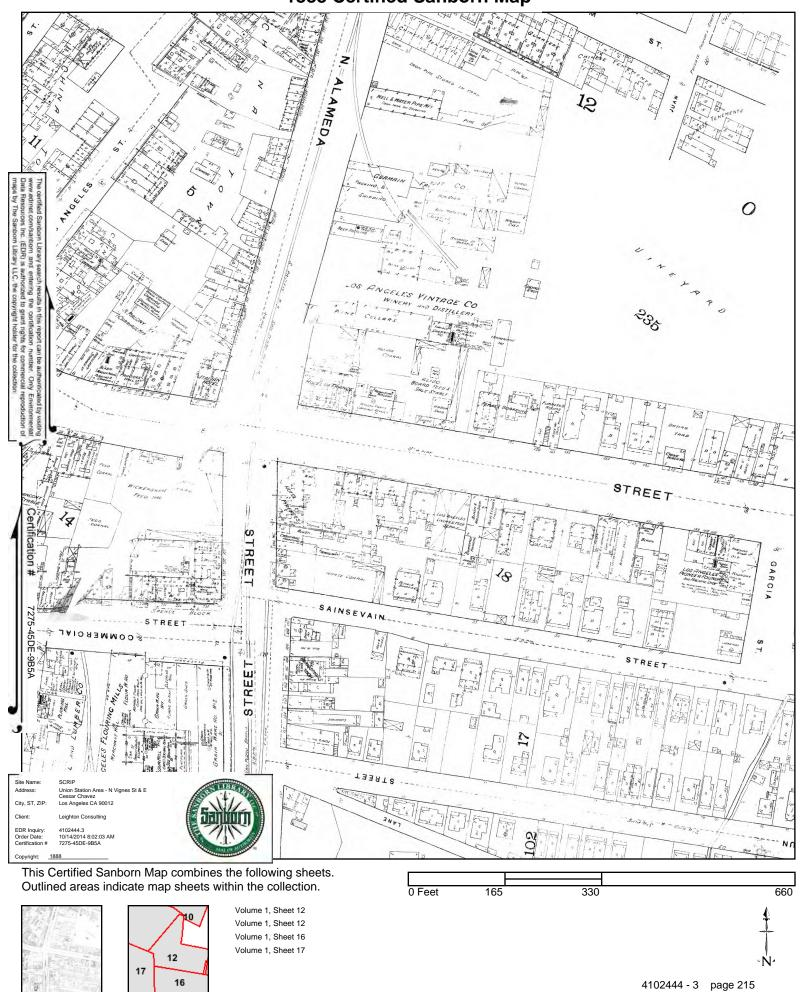


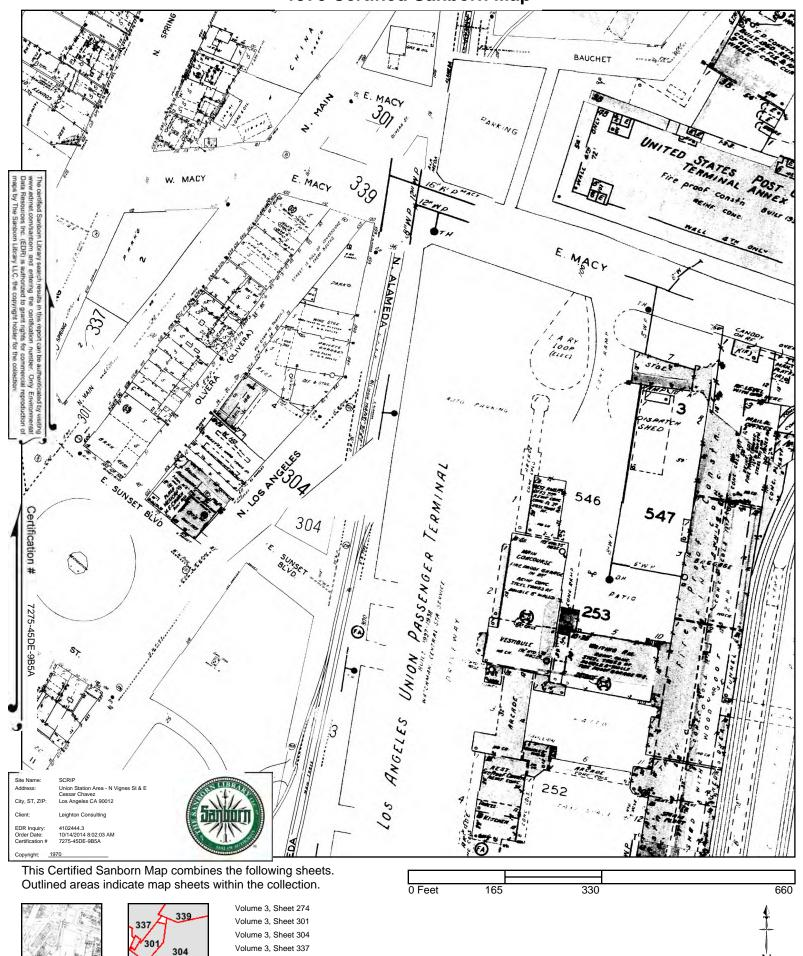




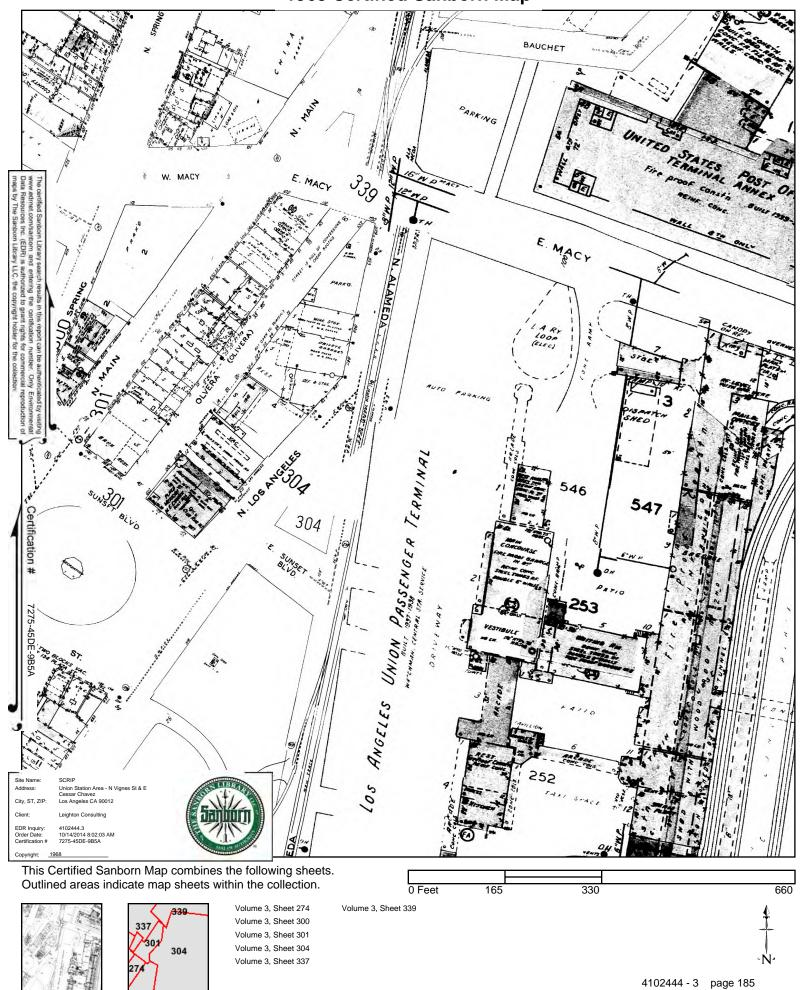


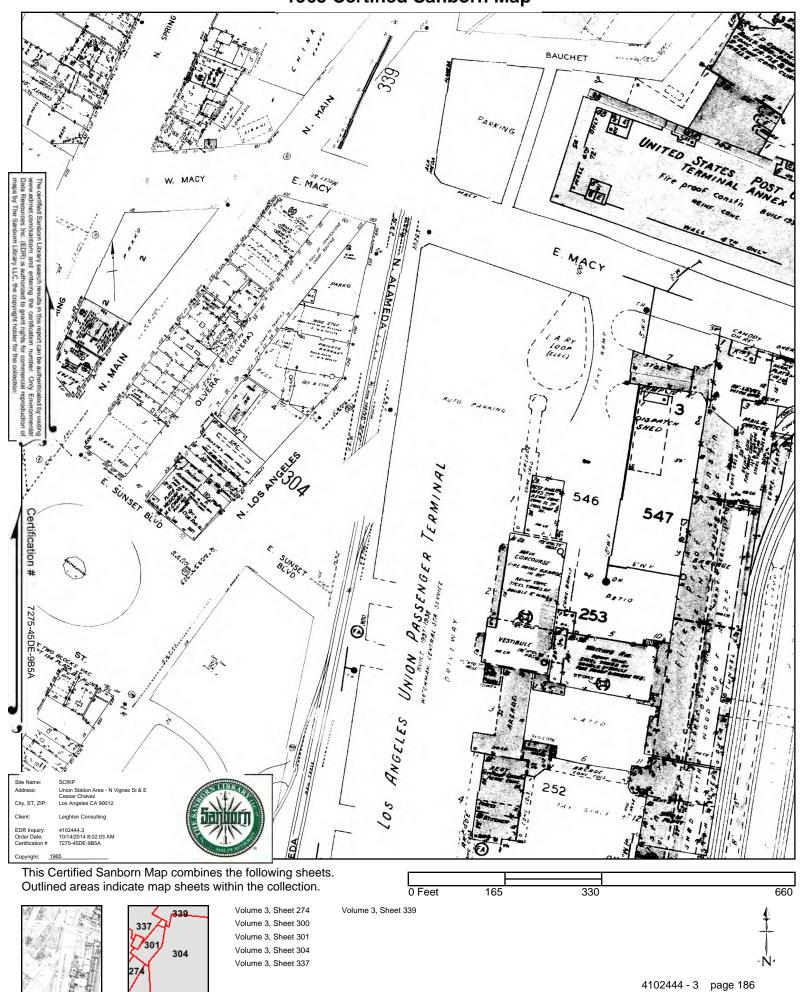


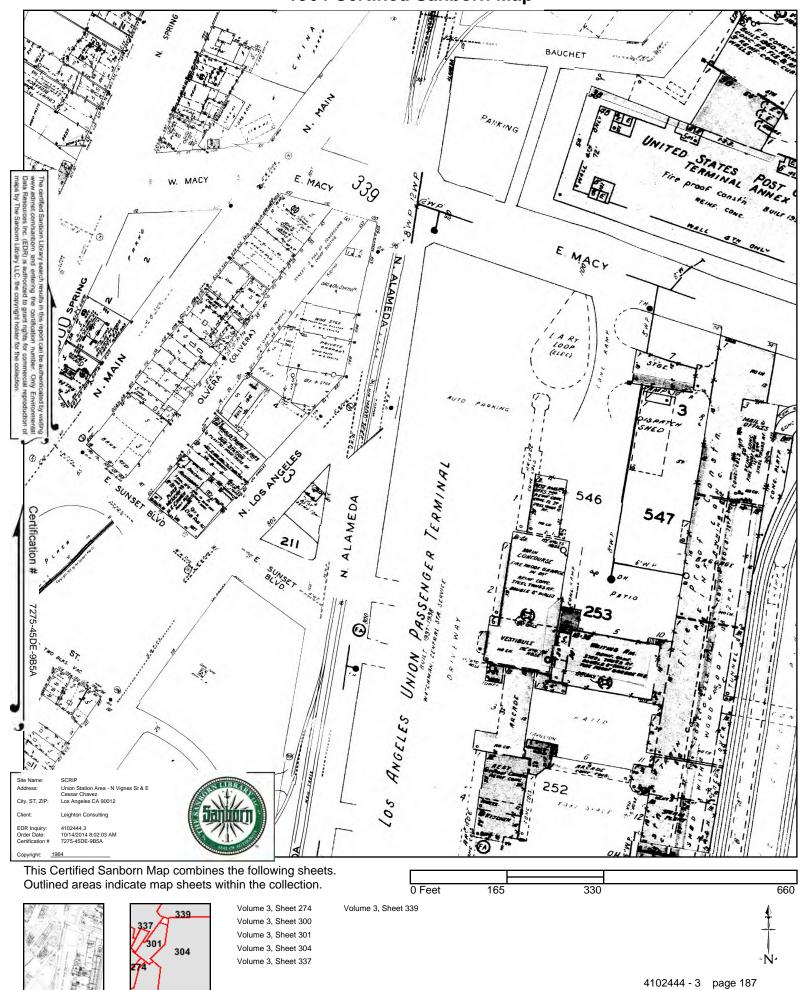




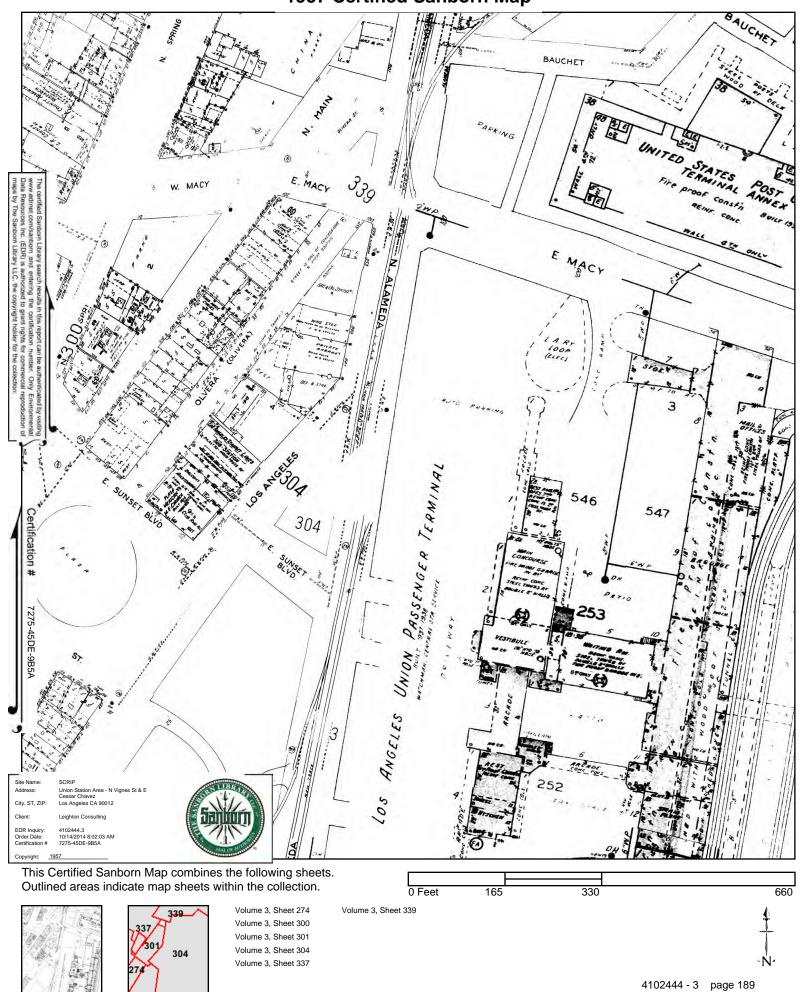
Volume 3, Sheet 339

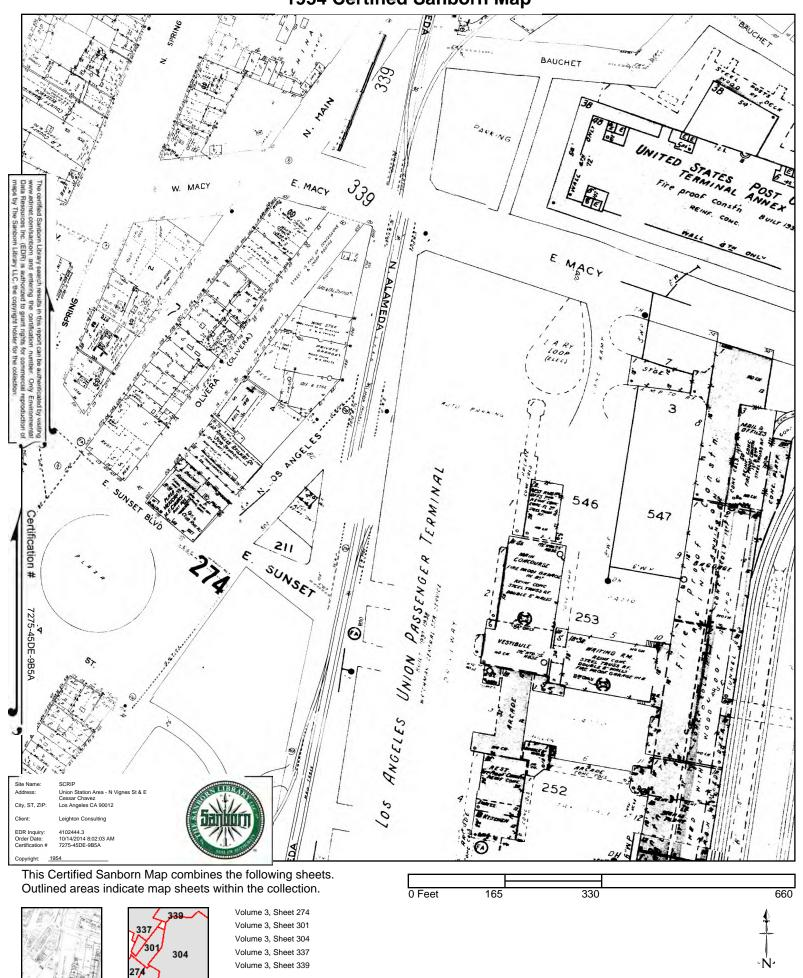


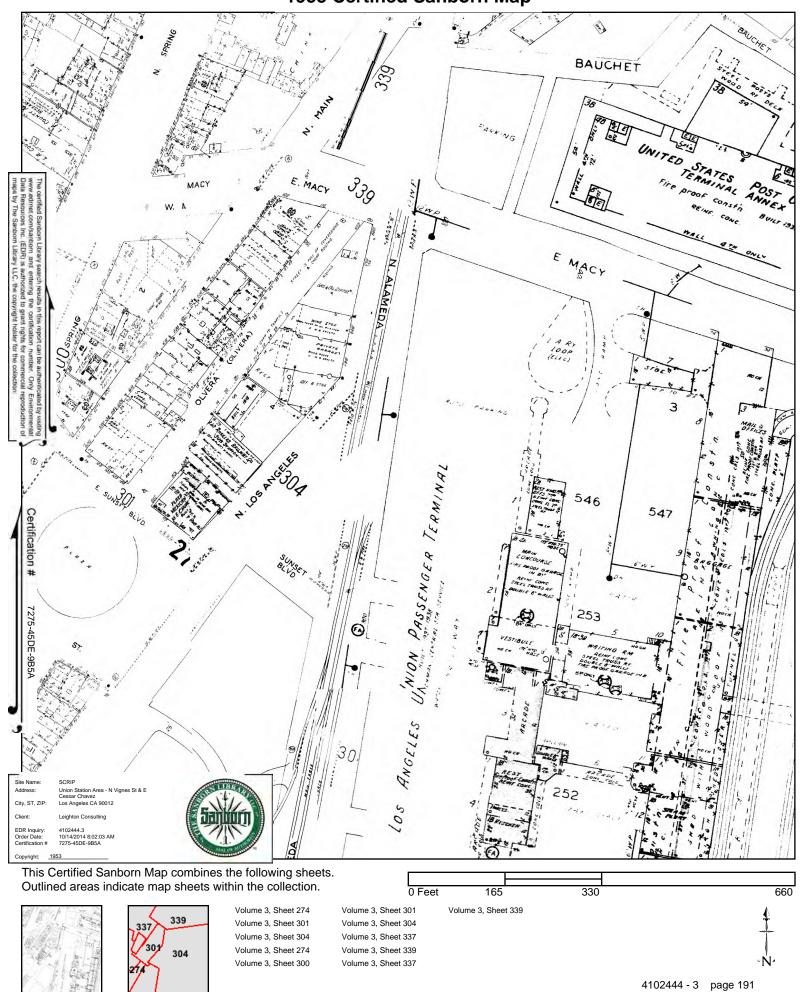


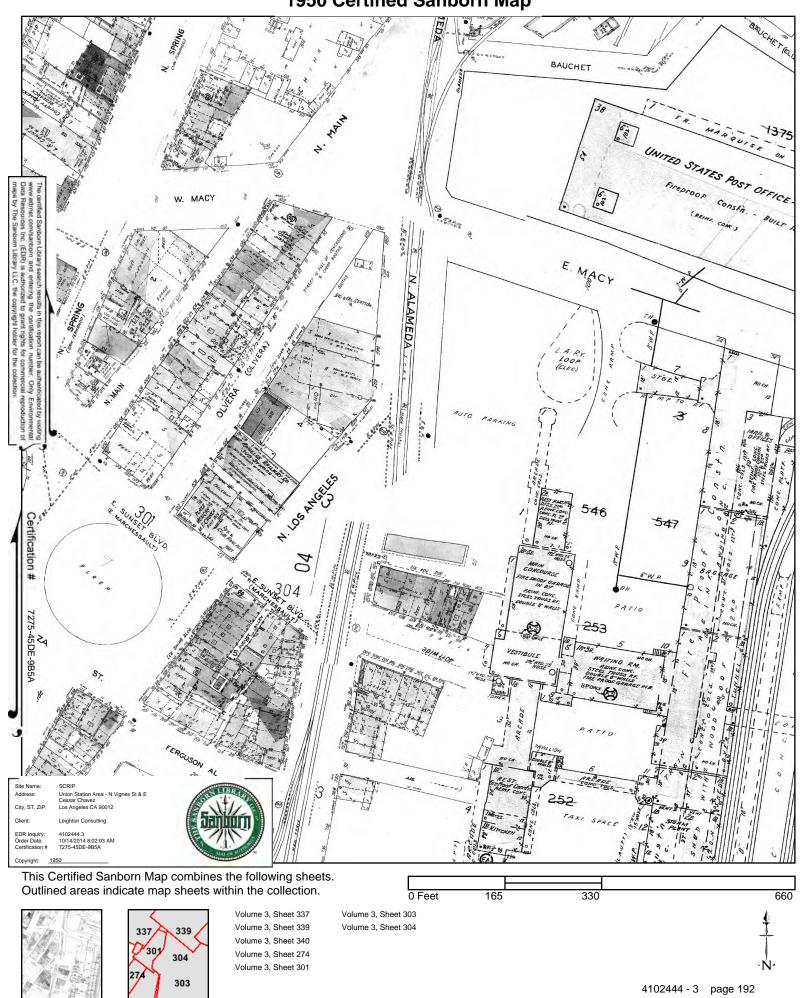


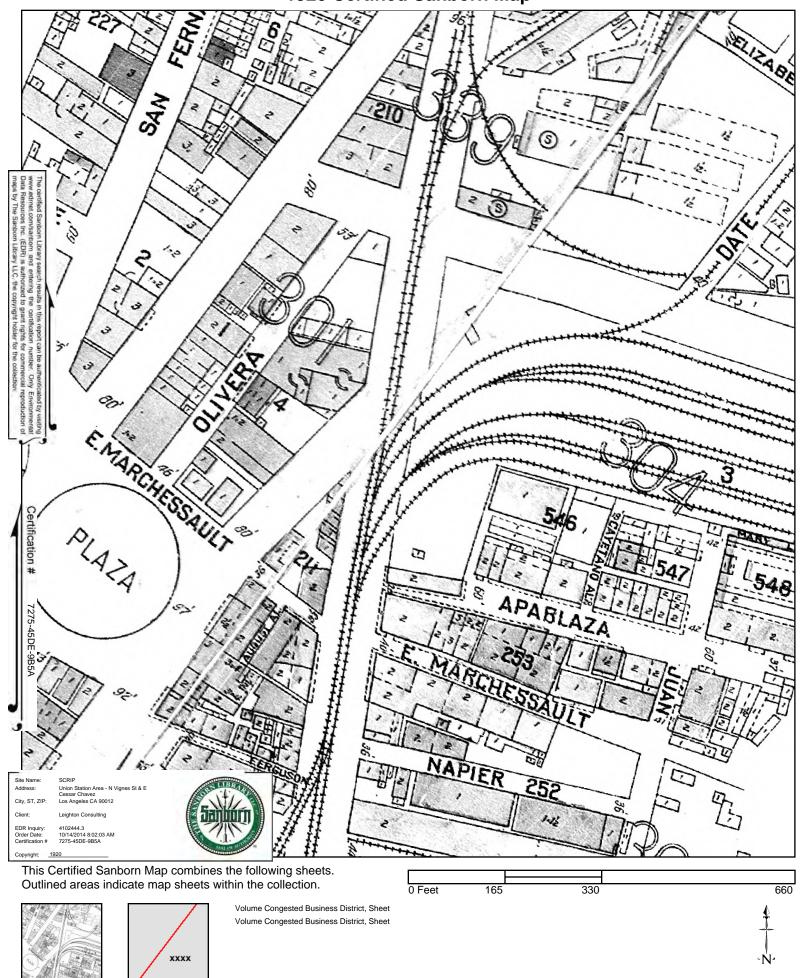


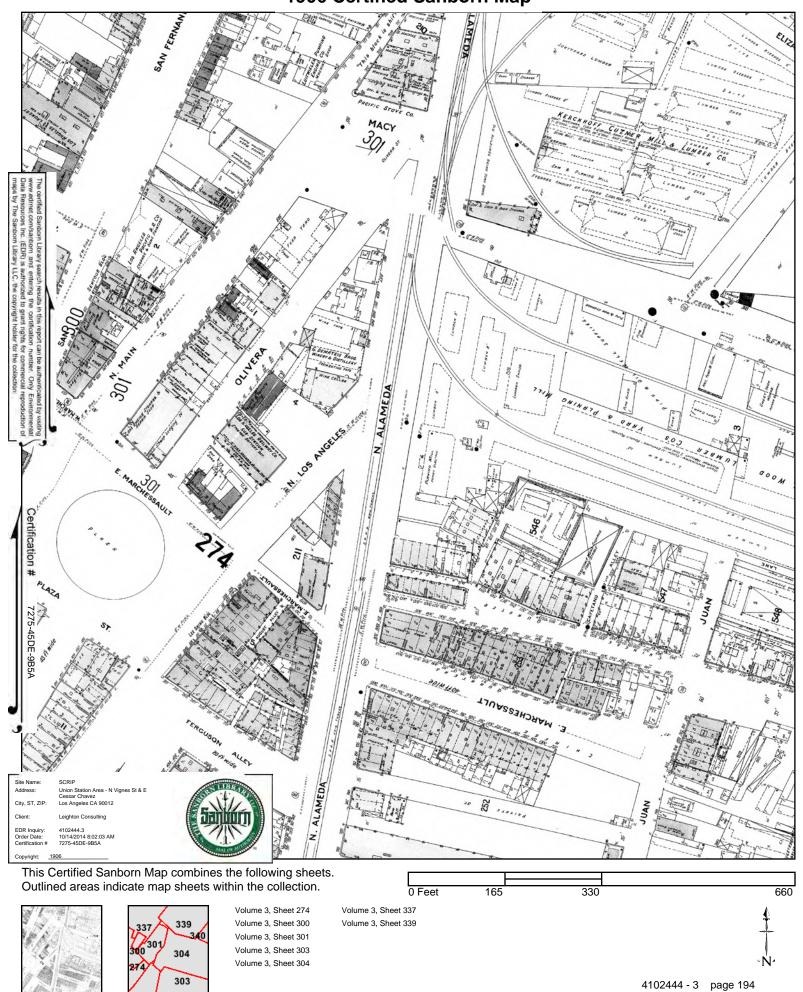


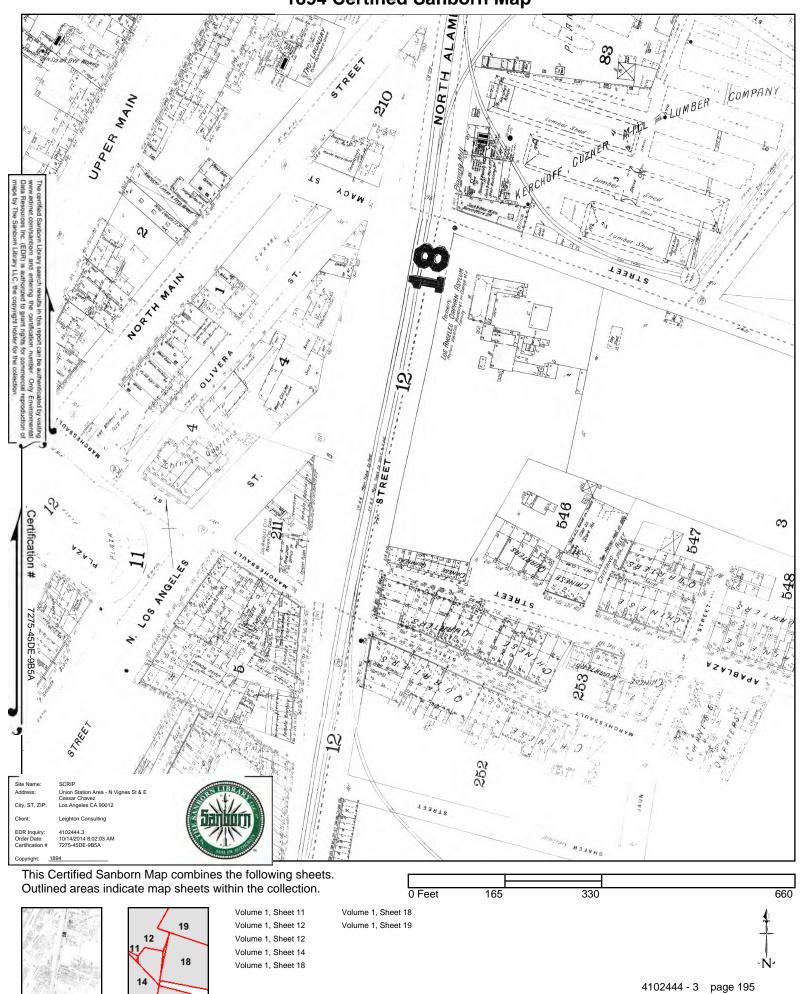


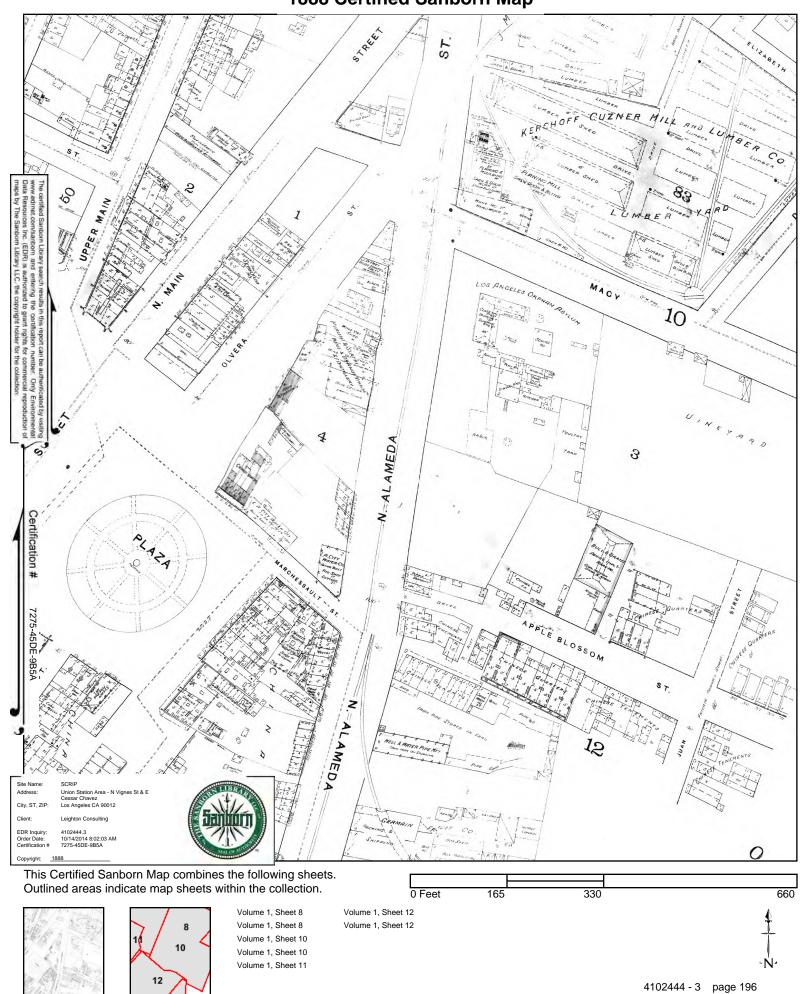












SCRIP

Union Station Area - N Vignes St & E Cessar Chavez Los Angeles, CA 90012

Inquiry Number: 4102444.3

October 14, 2014

Certified Sanborn® Map Report



Certified Sanborn® Map Report

10/14/14

Site Name: Client Name:

SCRIP Leighton Consulting
Union Station Area - N Vignes 17781 Cowan
Los Angeles, CA 90012 Irvine, CA 92614

EDR Inquiry # 4102444.3 Contact: Meredith Church



The Sanborn Library has been searched by EDR and maps covering the target property location as provided by Leighton Consulting were identified for the years listed below. The Sanborn Library is the largest, most complete collection of fire insurance maps. The collection includes maps from Sanborn, Bromley, Perris & Browne, Hopkins, Barlow, and others. Only Environmental Data Resources Inc. (EDR) is authorized to grant rights for commercial reproduction of maps by the Sanborn Library LLC, the copyright holder for the collection. Results can be authenticated by visiting www.edrnet.com/sanborn.

The Sanborn Library is continually enhanced with newly identified map archives. This report accesses all maps in the collection as of the day this report was generated.

Certified Sanborn Results:

Site Name: SCRIP

Address: Union Station Area - N Vignes St & E Cessar

City, State, Zip: Los Angeles, CA 90012

Cross Street:

P.O. # 10842.001 **Project:** SCRIP

Certification # 7275-45DE-9B5A

Maps Provided:

1970	1954	1888
1968	1953	
1965	1950	
1964	1920	
1960	1906	
1957	1894	



Sanborn® Library search results Certification # 7275-45DE-9B5A

The Sanborn Library includes more than 1.2 million fire insurance maps from Sanborn, Bromley, Perris & Browne, Hopkins, Barlow and others which track historical property usage in approximately 12,000 American cities and towns. Collections searched:

✓ Library of Congress

University Publications of America

EDR Private Collection

The Sanborn Library LLC Since 1866™

Limited Permission To Make Copies

Leighton Consulting (the client) is permitted to make up to FIVE photocopies of this Sanborn Map transmittal and each fire insurance map accompanying this report solely for the limited use of its customer. No one other than the client is authorized to make copies. Upon request made directly to an EDR Account Executive, the client may be permitted to make a limited number of additional photocopies. This permission is conditioned upon compliance by the client, its customer and their agents with EDR's copyright policy; a copy of which is available upon request.

Disclaimer - Copyright and Trademark notice

This Report contains certain information obtained from a variety of public and other sources reasonably available to Environmental Data Resources, Inc. It cannot be concluded from this Report that coverage information for the target and surrounding properties does not exist from other sources. NO WARRANTY EXPRESSED OR IMPLIED, IS MADE WHATSOEVER IN CONNECTION WITH THIS REPORT. ENVIRONMENTAL DATA RESOURCES, INC. SPECIFICALLY DISCLAIMS THE MAKING OF ANY SUCH WARRANTIES, INCLUDING WITHOUT LIMITATION, MERCHANTABILITY OR FITNESS FOR A PARTICULAR USE OR PURPOSE. ALL RISK IS ASSUMED BY THE USER. IN NO EVENT SHALL ENVIRONMENTAL DATA RESOURCES, INC. BE LIABLE TO ANYONE, WHETHER ARISING OUT OF ERRORS OR OMISSIONS, NEGLIGENCE, ACCIDENT OR ANY OTHER CAUSE, FOR ANY LOSS OF DAMAGE, INCLUDING, WITHOUT LIMITATION, SPECIAL, INCIDENTAL CONSEQUENTIAL, OR EXEMPLARY DAMAGES. ANY LIABILITY ON THE PART OF ENVIRONMENTAL DATA RESOURCES, INC. IS STRICTLY LIMITED TO A REFUND OF THE AMOUNT PAID FOR THIS REPORT. Purchaser accepts this Report "AS IS". Any analyses, estimates, ratings, environmental risk levels or risk codes provided in this Report are provided for illustrative purposes only, and are not intended to provide, nor should they be interpreted as providing any facts regarding, or prediction or forecast of, any environmental risk for any property. Only a Phase I Environmental Site Assessment performed by an environmental professional can provide information regarding the environmental risk for any property. Additionally, the information provided in this Report is not to be construed as legal advice.

Copyright 2014 by Environmental Data Resources, Inc. All rights reserved. Reproduction in any media or format, in whole or in part, of any report or map of Environmental Data Resources, Inc., or its affiliates, is prohibited without prior written permission.

EDR and its logos (including Sanborn and Sanborn Map) are trademarks of Environmental Data Resources, Inc. or its affiliates. All other trademarks used herein are the property of their respective owners.

Sanborn Sheet Thumbnails

This Certified Sanborn Map Report is based upon the following Sanborn Fire Insurance map sheets.



1970 Source Sheets







Volume 3, Sheet 302

Volume 3, Sheet 304

Volume 3, Sheet 341

1968 Source Sheets







Volume 3, Sheet 302

Volume 3, Sheet 304

Volume 3, Sheet 341

1965 Source Sheets








Volume 3, Sheet 302

Volume 3, Sheet 304

Volume 3, Sheet 341







Volume 3, Sheet 302

Volume 3, Sheet 304

Volume 3, Sheet 341


1960 Source Sheets



Volume 3, Sheet 302



Volume 3, Sheet 304



Volume 3, Sheet 339




Volume 3, Sheet 341

1957 Source Sheets



Volume 3, Sheet 302



Volume 3, Sheet 304



Volume 3, Sheet 341

1954 Source Sheets



Volume 3, Sheet 302




Volume 3, Sheet 304



Volume 3, Sheet 341



Volume 3, Sheet 302



Volume 3, Sheet 304



Volume 3, Sheet 302



Volume 3, Sheet 304



Volume 3, Sheet 339

Volume 3, Sheet 341



Volume 3, Sheet 341



1950 Source Sheets



Volume 3, Sheet 339



Volume 3, Sheet 340



Volume 3, Sheet 341



Volume 3, Sheet 302



Volume 3, Sheet 303



Volume 3, Sheet 304



1906 Source Sheets



Volume 3, Sheet 302



Volume 3, Sheet 303



Volume 3, Sheet 304



Volume 3, Sheet 340



Volume 3, Sheet 341

1894 Source Sheets



Volume 1, Sheet 30



Volume 1, Sheet 18



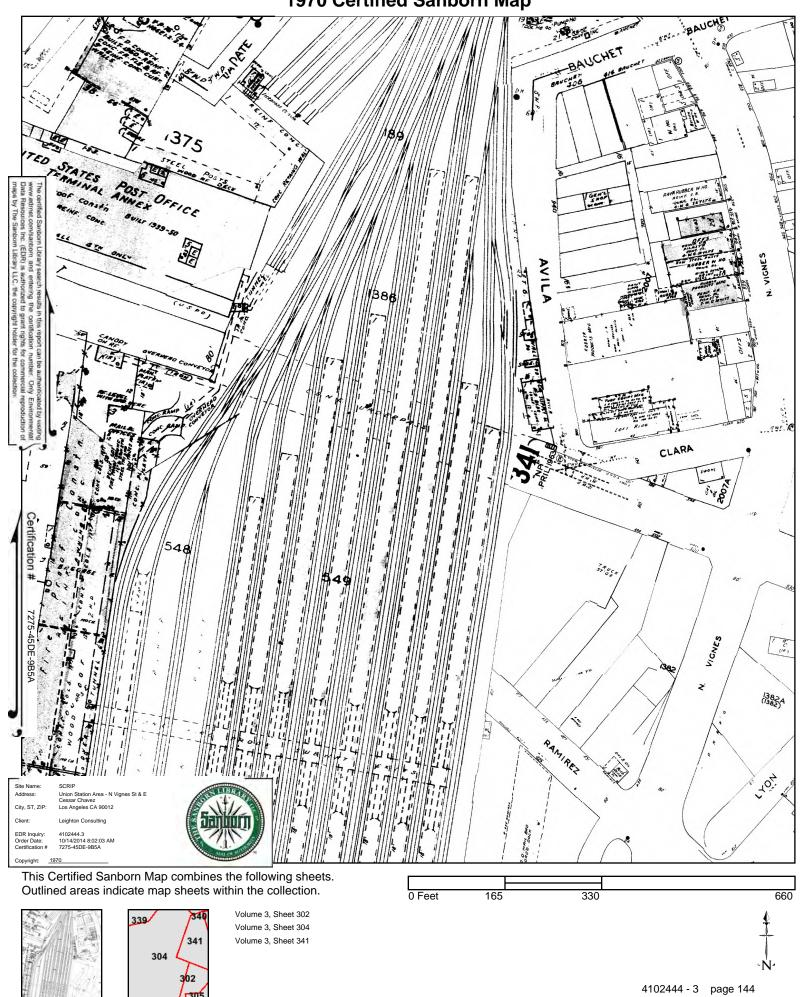
Volume 1, Sheet 19

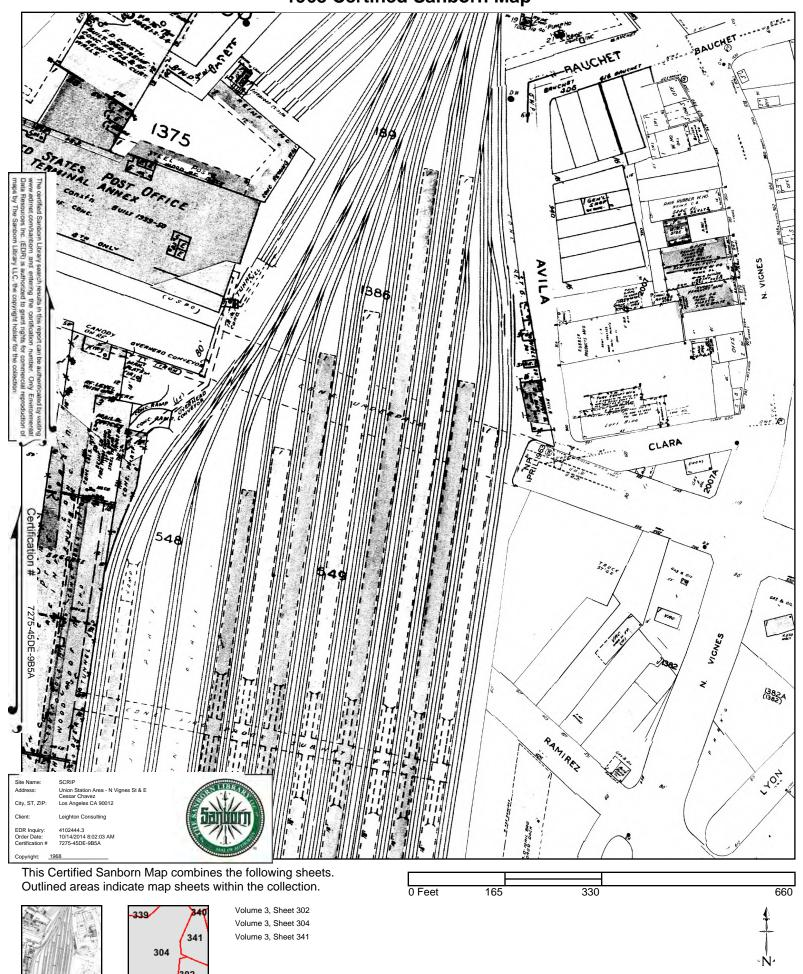


Volume 1, Sheet 8



Volume 1, Sheet 10





4102444 - 3 page 145

